NUMBRIIA 2000000000000000 2CZC NEWSMSNEW VOUSOO KNEW 072100 COR VUUS RWRB 071900 THEWSMSNEW

NOCE A SILL 1... FOR IMMEDIATE BROADCAST

ZZZZZ

BULLETIN ... IMMEDIATE BROADCAST REQUESTED

SEVERE THUNDERSTORM AND SPECIAL MARINE VARNING MATIONAL WEATHER SERVICE NEW ORLEANS LA 2 PM CDT WED JULY 7 1982 EXPIRES 4 PM CDT

PARISHES AFFECTED LA TERREBONNE LAFOURCHE JEFFERSON PLAQUEMINES

THE NATIONAL VEATHER SERVICE HAS ISSUED A SEVERE THUNDERSTORM AND SPECIAL MARINE VARMING UNTIL 4 PM CDT FOR TERREBONNE LAFOURCHE SFFERSON AND PLAQUEMINES PARISHES AND THE COASTAL VATERS FROM ATCHAFALAYA BAY EAST TO THE MOUTH OF THE MISSISSIPPI RIVER.

AT 2 PM COT RADAR INDICATED SEVERE THUNDERSTORMS OVER THE COAST SOUTHEAST OF HOUMA AND ANOTHER 20 MILES VEST OF BURAS. OTHER THUNDERSTORMS ARE INTERSIFYING OVER THE COASTAL WATERS AND THE AFFECTED PARISHES.

STRONG AND GUSTY DAMAGING WINDS... HEAVY RAIN... HAIL AND DANGEROUS LIGHTNING WILL ACCOMPANY THESE THUNDERSTORMS.

SMALL BOAT OPERATORS SHOULD SEEK SAFE HARBOR.

IF THREATING WEATHER IS SIGHTED .. TAKE SHELTER IMMEDIATELY.

END SENT OT 1900Z HEH

HHHH 15 A 1 1 AP GVVV ZCZC NEVSNSNEV VQUS OO KNEV 252000 VUUS RVR B 252115

NOCE A SILL !

ZZZZZ

BULLETIN ... IMMEDIATE BROADCAST REQUESTED

SEVERE THUNDERSTORM AND SPECIAL MARINE VARNING NATIONAL VEATHER SERVICE NEV ORLEANS LA 215 PM CDT SUN JULY 25 1962 EXPIRES 415 PM CDT

PARISNES AFFECTED LA TANGIPANOA ST. JONN THE +BAPTIST ST. CHARLES

THE MATIONAL VEATHER SERVICE HAS ISSUED A SEVERE THUNDERSTORM AND SPECIAL MARINE VARNING UNTIL 415 PM CDT FOR TANGIPANOA ST.JOHN THE BAPTIST AND ST.CHARLES PRISHES AND FOR LAKES MAUREPAS AND POWICHARTRAIN.

AE 215 PH COT RADAR INDICATED SEVERE THUNDERSTORMS OVER AND SOUTH AND SOUTHWEST OF LAKE MAUREPAS. THESE THUNDERSTORMS ARE MOVING NORTHEAST AND ARE INTENSIFYING.

JUL 23 19 54 19 DEPT. OF COMMERCE

SIR ONG AND GUSTY DAMAGING VINDS... HEAVY RAIN... HAIL AND DANGEROUS LIGHTNING VILL ACCOMPANY THESE THUNDERSTORMS DURING THE NEXT 2 HOURS.

SMALL BOAT OPERATORS SHOULD SEEK SAFE HARBOR.

IF THREATING VEATHER IS SIGNTED.. TAKE SHELTER IMMEDIATELY.

END SEWT 252115Z HEN

NEWSVRNEW :JAN:WOUSØØ KNEW 122000 NEWSVRNEW ZZZZZ BULLFTIN... IMMEDIATE BROADCAST REQUESTED SFVERE THUNDERSTORM WARNING NATIONAL WEATHER SERVICE NEW ORLEANS TA 255PM CDT SUN SEP 12 1982 EXPIRES 400 PM CDT

PARISHES AFFECTED LA TANGIPAHOA WASHINGTON

THE NATIONAL WEATHER SERVICE HAS ISSUED A SEVERE THUNDERSTORM WARNING UNTIL 4 PM CDT FOR FOR THE FOLLOWING PARISHES IN SOUTHEAST LOUISIANA..

#36


TANGIPAHOA AND WESTERN WASHINGTON.

AT 245PM RADAR INDICATEL A CLUSTER OF VERY HEAVY THUNDERSTORMS OVEP TANGIPAHOA PARISH. THE THUNDERSTORMS WERE MOVING NORTHEAST AT 15 MPH. DAMAGING WINDS... VERY HEAVY RAIN.. AND HAIL MAY ACCOMPANY THESE THUNDERSTORMS.

PERSONS IN THE WARNING AREA SHOULD MOVE IMMEDIATELY TO A SAFE PLACE IF THREATENING WEATHER APPROACHES.

END SENT 12/19552 MLB/JWE

WWWWHIAA ZCZC WBC 953 WFUS2 RWRB 112000 ZZZZZ BULLETIN...EBS ACTIVATION REQUESTED... TORNADO WARNING NATIONAL VEATHER SERVICE NEW ORLEANS LA 210PM CDT SAT SEP 11 1982 EXPIRES 330 PM CDT



. 0

PARISHES AFFECTED LA ST. TAMMANY WASHINGTON

THE NATIONAL WEATHER SERVICE HAS ISSUED A TORNADO WARNING UNTIL 330 PM CDT FOR ST. TAMMANY AND WASHINGTON PARISHES IN SOUTHEAST LOUISIANA.

AT 210 PM CDT NATIONAL VEATHER SERVICE RADAR INDICATED A POSSIBLE TORNADO JUST VEST OF COVINGTON IN ST. TAMMANY PARISH NOVING RAPIDLY NORTHWARD.

PEOPLE IN THE WARNING AREA SHOULD MOVE IMMEDIATELY TO A PLACE OF SAFETY IF THREATENING CONDITIONS ARE SIGNTED.

END SENT 1915Z BPB

V B R KIJA ZCZC VBC571 VUUS2 RVRB 111200 THEVSHSHEY HOCE A SILL ! #20 22222 BULLETIN ... INMEDIATE BROADCAST REQUESTED EVERE THUNDERSTORM AND SPECIAL MARINE VARWING NATIONAL VEATNER SERVICE NEW ORLEANS LA GOSAM COT SAT SEP 11 1982 EXPIRES TAN COT PARISHES AFFECTED LA TANGIPANOA ST.TAMMANY THE NATIONAL VEATHER SERVICE HAS ISSUED A SEVERE THUNDERSTORM AND SPECIAL MARINE WARNING UNTIL 7 AM COT FOR TANGIPANO ST TAMMANY AND LAKE POWICHARTRAIN. AT GAN COT RADAR INDICATED A SEVERE THUNDERSTORM OVER LAKE POWICHARTRAIN MOVING NORTHWARD 25 MPH. STRONG AND GUSTY DAMAGING WINDS... HEAVY RAIN ... NAIL AND DANGEROUS LIGHTNING MAY ACCOMPANY THIS THUNDERSTORM. SMALL BOAT OPERATORS SHOULD SEEK SAVE HARBOR IMMEDIATELY. IF THREATENING WEATHER IS SIGNTED .. TAKE SHELTER IMMEDIATELY. END SENT 111105Z LBP

SEP 11 6 15 AN '82

WWWWIIA ZCZC VBC470 VUUS2 RWRB 162200 TWEVSMSWEV NOCG A SILLI ZZZZ BULLETIN... IMMEDIATE BROADCAST REQUESTED BULLETIN... IMMEDIATE BROADCAST REQUESTED SEVERE THUNDERSTORM AND SPECIAL MARINE VARWING NATIONAL VEATHER SERVICE NEW ORLEANS LA 500PM CDI THU SEP 16 1982 EXPIRES 6PM CDT

1

PARISH AFFECTED LA ST. MARY

THE NATIONAL WEATHER SERVICE HAS ISSUED A SEVERE THUNDERSTORM AND SPECIAL MARINE WARNING UNTIL GPM CDT FOR THE SOUTH PORTION OF ST MARY PARISH... ATCHAFALAYA BAY... AND NEARBY COASTAL WATERS.

AT 5PM CDT WEATHER SERVICE RADARS' AND SATELLITE PICTURES INDICATED A CLUSTER OF VERY HEAVY THUNDERSTORMS JUST WEST OF MORGAN CITY LA MOVING SOUTH AT 10 MPH.

STRONG AND GUSTY DAMAGING WINDS... HEAVY RAIN... HAIL AND DANGEROUS LIGHTNING MAY ACCOMPANY THESECTUNNDERGE THE SMALL BOAT OPERATORS SHOULD SEER SAVE HARBOR IMMEDIATELY. IF THREATENING WEATHER IS SIGNTED TAKE SHELTER IMMEDIATELY.

END SENT 1622002 DRS

NNNN11A ZCZC WBC 062 WUUS2 RWRB 260400 TNEWSVR NEW ZZZ ZZ BULLETIN... IMMEDIATE BROADCAST REQUESTED SEVERE THUNDERSTORM WARNING NATIONAL WEATHER SERVICE NEW ORLEANS LA 1100PM CDT SAT SEP 25 1982 EXPIRES 0100AM CDT

PARISHES AFFECTED ORLEANS NORTHERN PLAQUEMINES ST BERNARD AND TANK BORGNE

THE NATIONAL WEATHER SERVICE HAS ISSUED A SEVERE THUNDERSTORM WARNING UNTIL 1 AM CDT FOR FOR THE FOLLOWING PARISHES IN SOUTHEAST LOUISIANA ORLEANS NORTHERN PLAQUEMINES ST BERNARD AND LAKE BORGNE.

AT 1100PM RADAR INDICATED SEVERE THUNDERSTORM WITH POSSIBLE HAIL IN THE EASTERN NEW ORLEANS AREA. THE THUNDERSTORMS ARE MOVING SOUTHEAST AROUND 15 MPH AND MAY PRODUCE HEAVY RAIN... DAMAGING WINDS AND HAIL DURING THE NEXT TWO HOURS.

PERSONS IN THE WARNING AREA SHOULD MOVE IMMEDIATELY TO A SAFE PLACE IF THREATENING WEATHER APPROACHES.

END SENT 26/0405Z HEH

ALL ZCZC WBC702 WIIIIS2 RWRB 041200 COR **†NEWSMSNEW** NOCG A SILL I 77777 BULLETIN ... IMMEDIATE BROADCAST REQUESTED NATIONAL WEATHER SERVICE NEW ORLEANS LA

#11

SEVERE THUNDERSTORM AND SPECIAL MARINE WARNING 52 OAM CST SAT DEC 4 1982 EXPIRES 630AM CST

PARISH AFFECTED LA PLAQUEMINES ST-BERNARD

THE NATIONAL WEATHER SERVICE HAS ISSUED A SEVERE THUNDERSTORM AND SPECIAL MARINE WARNING UNTIL GJOAM CST FOR THE COASTAL WATERS OF PRETON SOUND AND PLAQUEMINES AND ST BERNARD PARISHES OF LOUISIANA.

AT 52 DAM CST THE NATIONAL WEATHER SERVICE RADAR INDICATES A SEVERE THUNDERSTORM NEAR BOOTHVILLE LA MOVING NORTHWARD AT 45 MPH. THE NWS AT BOOTHVILLE WAS RECORDING WINDS TO NEAR 50 MPH.

STRONG AND GUSTY DAMAGING WINDS ... HEAVY RAIN ... HAIL AND DANGEROUS LIGHTNING MAY ACCOMPANY THESE THUNDERSTORMS. SMALL BOAT OPERATORS SHOULD SEEK SAVE HARBOR IMMEDIATELY. IF THREATENING WEATHER IS SIGHTED TAKE SHELTER IMMEDIATELY.

END SENT 041123Z JDB

NNNN

WUS2 RVRB 261900 THEYTOR NEV 22222 BULLETIN ... EBS ACTIVATION REQUESTED ... DEC 26 12 30 PM '82 TORNADO WARNING NATIONAL WEATHER SERVICE NEW ORLEANS LA 1215PH CST SUN DEC 26 1982 EXPIRES 1245PM CST PARISHES AFFECTED LA UPPER ST. MARTIN DEC 26 THE NATIONAL VEATHER SERVICE HAS ISSUED A TORNADO CAMPARE UNTIL 1245PM CST FOR UPPER ST. MARTIN PARISH IN SOUTHEAST LOUISEANA. A TORNADO WAS REPORTED ABOUT IN MILES SOUTH OF LAFAYETTE LOUISIANA AT 1150 AM. AT 121 SPM WATIOWAL YEATHER SERVICE RADAR SHOWED THE VERY HEAVY THUNDERSTORMS ASSOCIATED WITH THIS TORWADO VERE OVER THE NORTHERN PORTION OF UPPER ST. MARTIN PARISH. THESE STORMS WERE MOVING RAPIDLY WORTHWARD. PEOPLE IN THE WARNING AREA SHOULD MOVE IMMEDIATELY TO A PLACE OF SAFETY IF THREATENING CONDITIONS ARE SIGHTED. END SENT 26/1819Z BPB

NYCSVRNYC WWUS RWRA 181815 -NYCSVRNYC

BULLETINIMMEDIATE BROADCAST REQUESTED NATIONAL WEATHER SERVICE NEW YORK CITY NY SEVERE THUNDERSTORM WARNING ISSUED 2.15 PM EDT SUNDAY JULY 18 1982

THE NATIONAL WEATHER SERVICE IN NEW YORK CITY HAS ISSUED A SEVERE THUNDERSTORM WARNINGS IN EFFECT TIL 3.30 PM EDT FOR MONMOUTH COUNTY NEW JERSEY.A FEW POTENTIALLY HEAVY THUNDERSTORMS ARE REPORTED BY RADAR TO BE MOVING INTO WESTERN MONMOUTH COUNTY AT 2.15 PM. THE STORMS ARE MOVING TO THE BAST NORTHBAST ABOUT 20 MILES AN HOUR AND MIGHT CONTAIN STRONG WIND GUSTS TO OVER 50 MILES AN HOUR ALONG WITH LOCALLY HEAVY DOWNPOURS AND DANGEROUS LIGHTNING. #82

NNNNQZ ZXYBSTRNYC WWUS RVRA 181910 TNYCSVRNYC

#88

BULLETIN-IMMEDIATE BROADCAST REQUESTED NATIONAL VEATHER SERVICE NEW YORK CITY NY SEVERE THUNDERSTORM WARNINL...EXTENDED ISSUED 3.10 PM EDT SUNDAY JULY 18 1982

THE NATIONAL WEATHER SERVICE IN NEW YORK CITY HAS EXTENDED THE SEVERE THUNDERSTORM VARNING TIL 4.30 PM EDT FOR MONMOUTH COUNTY NEW JERSEY. A FEW POTENTIALLY HEAVY THUNDERSTORMS ARE REPORTED BY RADAR TO BE MOVING INTO VESTERN MONMOUTH COUNTY AT 3 PM. THE STORMS ARE MOVING TO THE EAST NORTHEAST ABOUT 20 MILES AN HOUR AND MIGHT CONTAIN STRONG WIND GUSTS TO OVER 50 MILES AN HOUR ALONG WITH LOCALLY HEAVY DOWNPOURS AND DANGEROUS LIGHTNING AND SOME LARGE HAIL.

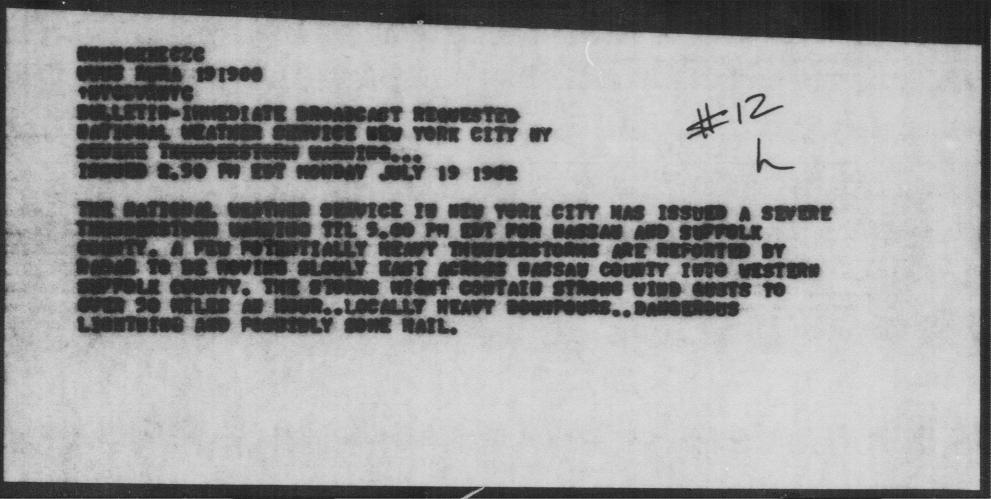
NTCSVENYC WWUS RWRA 182030 -WICSVRNTC

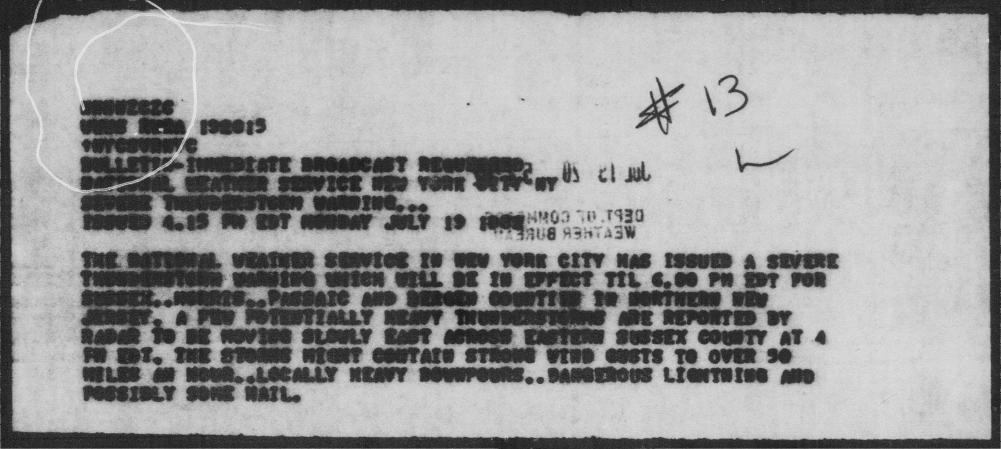
PULLETINIMMEDIATE BROADCAST REQUESTED NATIONAL WEATHER SERVICE NEW YORE CITY NY SEVERE THUNDERSTORM WARNING...FXTENDED ISSUED 4.30 PM EDT SUNDAY JULY 18 1982

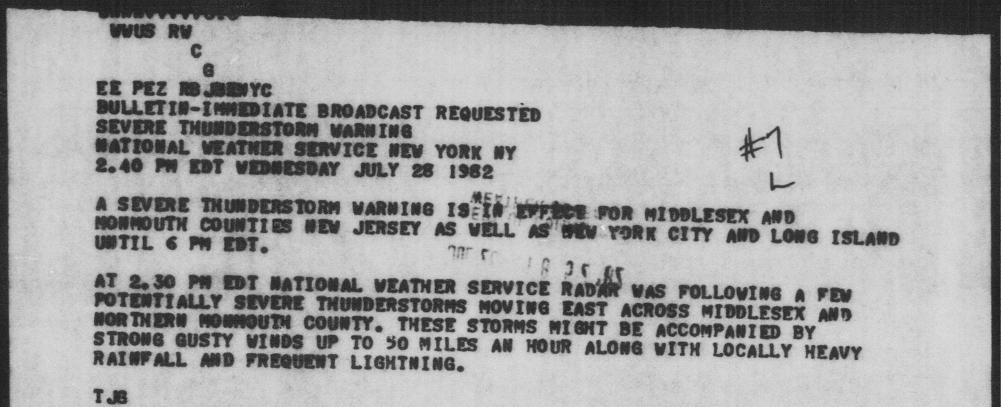
THE NATIONAL WEATHER SERVICE IN NEW YORK CITY HAS EXTENDED THE SEVERE THUNDERSTORM WARNING TIL 6.00 PM EDT FOR MONMOUTH COUNTY NEW JERSEY. A FEW POTENTIALLY HEAVY THUNDERSTORMS ARE REPORTED BY RADAR TO BE MOVING INTO WESTERN MONMOUTH COUNTY AT 4.30 PM. THE STORMS ARE MOVING TO THE EAST NORTHEAST ABOUT 20 MILES AN HOUR AND MIGHT CONTAIN STRONG WIND GUSTS TO OVER 50 MILES AN HOUR ALONG WITH LOCALLY HEAVY DOWNPOURS AND DANGEROUS LIGHTNING AND SOME LARGE HAIL.

93

THER BUNEA







NNNN	
NNNN '	129
NTCSVENTC NOUS OF ENTC 282100 CCCCCCCCCCCCCCCCCCCCCCCCCCCCCCCCCCC	
A SEVERE THUNDERSTORM WARNEL MONMOUTH COUNTIES NEW JERSE UNTIL 6 PM EDT.	NG IS IN REFECT FOR MIDDLESET AND T AS. WELL AS NEW YORE CITL AND LONG. ISLAND
PRODUCE VERY STRONG GUSTE W RAINFALL AND FREQUENT LIGET	THES UP TO SE MILES AN HOUR AVONG MIRE TRANT

NTCS TRNTC WOUS OF INTE 010100 WVIIS RWRA 010035 -NTCSTRNTC BULLETIN)@<IMMEDIATE BROADCAST REQUESTED SEVERE THUNDERSTORM WARNING NATIONAL WEATHER SERVICE NEW YORK MY 8.35 PM EDT SATURDAY JULY 31 1982 A SEVERE TEUNDERSTORM WARNING IS IN EFFECT FOR ROCKLAND AND WESTCHESTER COUNTIES NEW YORK UNTIL 10 PM EDT. AT 8.35 PM EDT NATIONAL WEATHER SERVICE BADAR WAS FOLLOWING A FEW POTENTIALLY SEVERE THUNDERSTORMS MOVING SOUTHWARD ACROSS ROCELAND. AND WESTCHESTER COUNTIES. THESE STORMS MAY BE ACCOMPANIED BY STRONG GUSTY WINDS UP TO 50 MILES AN HOUR ALTHOUGHT AS YET VERY STRONG WINDS HAVE NOT BEEN REPORTED. ALSO PREQUENT LIGHTNING HAIL AND LOCALLY BEAVY RAINS WILL ACCOMPANY THESE THUNDERSTORMS. ES

NYCSVENYC WOUSØØ KNYC Ø30200 <<<<<<<<<<<<<<>CONTRACTOR OF CONTRACTOR OF CONTRACTOR OF CONTRACTOR OF CONTRACTOR OF CONTRACT OF

A SEVERE THUNDERSTORM WARNING IS IN EFFECT UNTIL 11.30 PM EDT FOR BERGEN COUNTY IN NEW JERSEY AND FOR ROCKLAND AND WESTCHESTER COUNTIES IN NEW YORK.

AT 9.45 PM EDT NATIONAL WEATHER SERVICE RADAR IN NEW YORK CITY SHOWED A SEVERE THUNDERSTORM JUST WEST OF TETERBORD MOVING TOWARD THE EAST NORTHEAST AT 35 MILES AN HOUR.

THIS STORM IS ACCOMPANIED BY VERY HEAVY RAIN...STRONG GUSTY WINDS... AND FREQUENT LIGHTNING...AND MAY CONTAIN SOME HAIL AS IT MOVES ACROSS THESE COUNTIES IN THE NEXT ONE TO TWO HOURS. IF THREATENING CONDITIONS ARE SIGHTED BE PREPARED TO MOVE TO SAFETY. ENY ZCZC OMA SVROFK WUUS RWRD 030515 TOMA SVROFK ZZZZZ BULLETIN IMMEDIATE BROADCAST REQUESTED SEVERE THUNDERSTORM VAR NING NATIONAL WEATHER SERVICE NORFOLK NE 1215AM CDT SAT JUL 03 1982 EXPIRES 115AM CDT

COUNT IES AFPE CTED NE CEDAR

THE NATIONAL WEATHER SERVICE HAS ISSUED A SEVERE THUNDERSTORM WARNING EFFECTIVE UNTIL 11 SAM CDT FOR PERSONS IN EXTREME NORTHEAST KNOX COUNTY AND ALL OF CEDAR COUNTY IN NORTHEAST NEBRASKA.

AT 1215AM COT RADAR INDICATED A SEVERE THUNDERSTORM MOVING ACROSS LEWIS AND CLARK LAKE...VEST OF YANKTON SOUTH DANOTA AND WILL MOVE ACROSS THE NORTHEAST CORNER OF KNOX COUNTY AND MOST OF CEDAR COUNTY BY 115AM CDT.

PERSONS IN THESE AREAS CAN EXPECT. LARGE HAIL AND DAMAGING WINDS AS THE STORM MOVES SOUTHEAST AT 30 MPH. BOWMAN 05152

m

NNNN

NNNN

OMASVROFK :OMA.DSM:<<<<< KOFK 132100 2CZC OMASVROFK WUUS RWRD 132050 -OMASVROFK 2ZZZZ PULLETIN IMMEDIATE FROADCAST REQUESTED SEVERE THUNDERSTORM WARNING NATIONAL WEATHER SERVICE NORFOLK NE 350PM CDT TUE JUL 13 1982 EXPIRES 500PM CDT

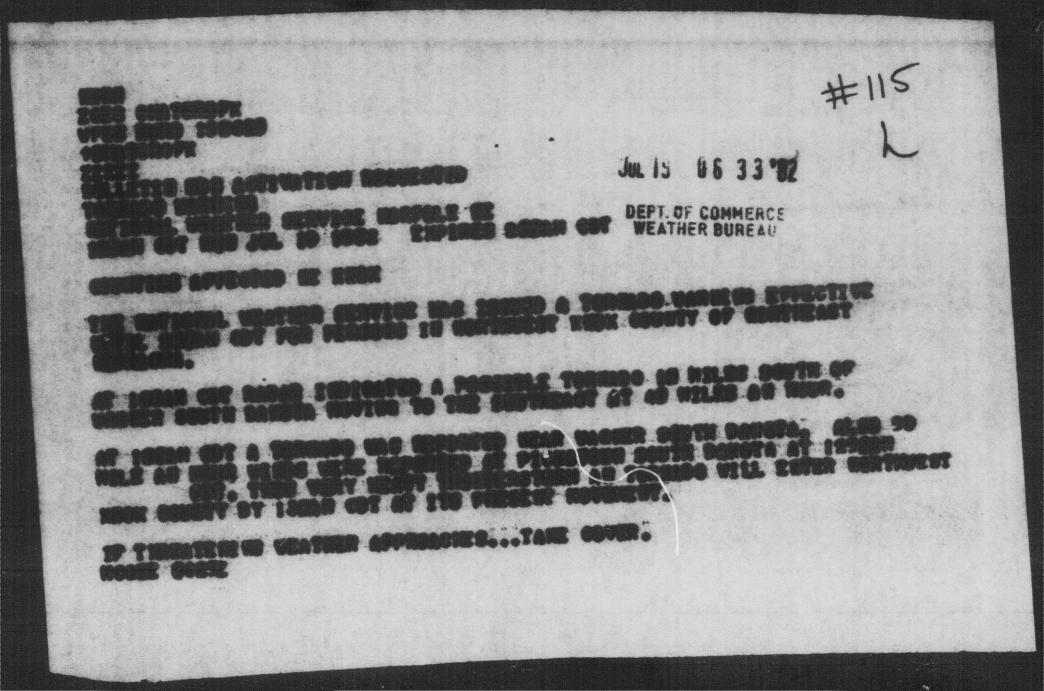
COUNTIES AFFECTED NE MADISON

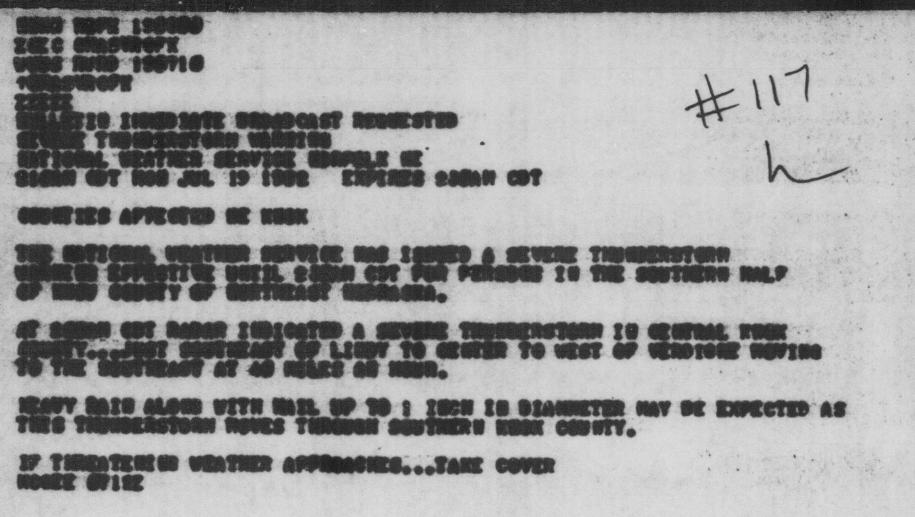
THE NATIONAL WEATHER SERVICE HAS ISSUED A SEVERE THUNDERSTORM WARNING EFFECTIVE UNTIL 500PM CDT FOR PERSONS IN MADISON COUNTY OF NORTHEAST NEBRASKA.

AT 350PM CDT RADAR INDICATED A LINE OF SEVERE THUNDERSTORMS FROM 10 NORTHEAST OF NELIEGE IN ANTELOPE COUNTY TO NORTHERN BOONE COUNTY MOVING FAST AT 20 MPH.

#17

HEAVY RAIN ALONG WITH HAIL UP TO 1. INCH IN DIAMMETER CAN BE EXPECTED AS THUNDERSTORMS MOVE INTO WESTERN MADISON COUNTY.BOWERSOX 2058Z NNNN<





OMASVHOFK :OMA,FSD,DSM:<<<<<< ZCZC OMASVROFK WUUS RWRD 190730 --OMASVROFK ZZZZZ BULLÉTIN IMMEDIATE BROADCAST REQUESTED SEVERE THUNDERSTORM WARNING NATIONAL WEATHER SERVICE NORFOLK NE 230AM CDT MON JUL 19 1982 EXPIRES 330AM CDT

COUNTIES AFFECTED NE PIERCE

THE NATIONAL WEATHER SERVICE HAS ISSUED A SEVERE THUNDERSTORM WARNING EFFECTIVE UNTIL 330AM CDT FOR PERSONS IN PIERCE COUNTY OF NORTHEAST NEBRASKA.

AT 230AM CDT RADAR INDICATED A LINE OF THUNDERSTORMS FROM WAUSA TO CREIGHTON IN SOUTHERN KNOX COUNTY LINE MOVING SOUTHEAST AT 40 MILES AN HOUR.

#119

HEAVY RAIN ALONG WITH HAIL UP TO 1 INCH IN DIAMMETER MAY BE EXPECTED AS THIS THUNDERSTORM MOVES THROUGH PIERCE COUNTY.

IF TEREATENING WEATHER APPROACHES... TAKE COVER MCGEI 07302

NNNN <<<<<<<<

OMASTROFK <<<<< KOFK 210100 ZCZC OMASVROFK WUUS RWRD 190840 -OMASTROFK 22222 FULLETIN IMMEDIATE BROADCAST REQUESTED SEVERE THUNDERSTORM WARNING NATIONAL WEATHER SERVICE NORFOLK NE 745PM CDT TUE JUL 20 1982 EXPIRES 845PM CDT

COUNTIES AFFECTED NE BOONE

THE NATIONAL WEATHER SERVICE HAS ISSUED A SEVERE THUNDERSTORM WARNING EFFECTIVE UNTIL 845PM CDT FOR PERSONS IN BOONE COUNTY OF NEFRASKA

JE 11 10

AT 745PM CDT RADAR INDICATED A SEVERE THUNDERSTORM NEAR SPAULDING IN GREELY COUNTY MOVING TOWARD THE EAST AT 30 MPH. NEAR 70 MPH WINDS WERE REPORTED WITH THIS STORM FARLIER. ITS PRESENT MOVEMENT AND SPEED WILL PLACE IT NEAR ALBION BY ABOUT 815PM. WOOLARD0051Z THIS THUNDERSTORM MOVES ACROSS CUMMING COUNTY.

IF THREATENING WEATHER APPROACHES ... TAKE COVER MCGFF 07437

NNNN<<<<<<<<<<

OMAS VROFK :OMA, FSI: 2CZC OMASVROFK WUUS RWRD Ø32213 -OMASVROFK ZZZZZ FULLETIN IMMEDIATE BROADCAST REQUESTED SEVERE THUNDERSTORM WARNING NATIONAL WEATHER SERVICE NORFOLK NE [505PM CDT TUE AUG Ø3 1982 EXPIRES 6PM CDT

COUNTIES AFFECTED NE BLAINE BROWN

NNNN

THE NATIONAL WEATHER SERVICE HAS ISSUED A SEVERE THUNDERSTORM WARNING EFFECTIVE UNTIL 6PM CDT FOR PERSONS IN BLAINE AND THE SOUTHERN PORTION OF BROWN COUNTY OF NORTH CENTRAL NEBRASKA.

AT 505PM CDT RADAR INDICATED A SEVERE THUNDERSTORM 10 MILES NORTH OF DUNNING MOVING BAST AT 20 MPH.

MARFLE SIZE HAIL WITH A FEW LARGER WERE REPORTED FROM THIS THUNDERSTORM AT PURDUM AROUND 450PM CDT. NNNN: LA

ZCZC OMA SVROFK WUUS RWRD 040120 TOMA SVROFK ZZZZZ BULLETIN IMMEDIATE BROADCAST REQUESTED SEVERE THUNDERSTORM WARNING NATIONAL WEATHER SERVICE NORFOLK NE 815PM CDT TUE AUG 03 1982 EXPIRES 9PM CDT

COUNTIES AFFECTED NE GARFIELD

THE NATIONAL WEATHER SERVICE HAS ISSUED A SEVERE THUNDERSTORM WARNING EFFECTIVE UNTIL 9PM CDT FOR PERSONS IN SOUTHERN GARFIELD COUNTY OF NORTH CENTRAL NEBRASKA.

Auc 4 81 29 12

DEPT. OF COMMERCE

WEATHER BUREAU

AT SISPM CDT RADAR INDICATED A SEVERE THUNDERSTORM IS MILES WEST OF BURWELL MOVING TO THE EAST AT 30 MILES AN HOUR.

THIS STORM WILL MOVE ACROSS THE SOUTHERN HALF OF GARFIELD COUNTY PRODUCING LARGE HAIL...STRONG WINDS AND HEAVY RAIN...AND WILL BE MOVING INTO BURWELL BY 840PM CDT. VAN ALLEN0118Z NNNN

CMASVROFK :OMA.FSD:<<<<< KOFK 042200 WUUS RWRD 040120 -OMASVRCFK ZZZZZ FULLETIN IMMEDIATE BROADCAST REQUESTED SEVERE THUNDERSTORM WARNING NATIONAL WEATHER SERVICE NORFOLK NE 415PM CDT WED AUG 04 1982 EXPIRES 5PM CDT

COUNTIES AFFECTED NE LOUP GARFIELD

THE NATIONAL WEATHER SERVICE HAS ISSUED A SEVERE THUNDERSTORM WARNING EFFECTIVE UNTIL 5PM CDT FOR PERSONS IN LOUP AND GARFIELD COUNTIES OF NORTH CENETAL NEBRASKA.

A getter that there are

A CARACTER STATE

AT 415PM CDT RADAR INDICATED SEVERE THUNDERSTORMS ACROSS NORTHERN CUSTER COUNTY INTO LOUP AND GARFIELD COUNTIES MOVING TOWARD THE NORTHEAST AT 30 MPE. STRONG WINDS..HAIL AND HEAVY RAIN CAN BE EXPECTED AS THESE STORMS MOVE NORTHEAST ACROSS TAYLOR AND BURWELL. WOOLARD 2123

NNNN <<<<<<<<<<<<< OMASVROFN <<<<< KOFN 042200 WUUS RWRD 040120 -OMASVROFN ZZZZ FULLETIN IMMEDIATE BROADCAST REQUESTED SEVERE THUNDERSTORM WARNING NATIONAL WEATHER SERVICE NORFOLN NE SPM CDT WED AUG 04 1982 EXPIRES 6PM CDT

COUNTIES AFFECTED NE LOUP GARFIELD BLAINE

THE NATIONAL WEATHER SERVICE HAS ISSUED A SEVERE THUNDERSTORM WARNING EFFECTIVE UNTIL GPM CDT FOR PERSONS IN LOUP GARFIELD AND FASTERN BLAINE COUNTIFS OF NORTH CENRTAL NEERASKA.

AT 5PM CDT RADAR INDICATED A LINE OF SEVERE THUNDERSTORMS ACROSS NORTHERN CUSTER EASTERN BLAINE LOUP AND GARFIELD COUNTIES. MOVING NORTHEAST AT 15. LARGE HAIL HAS BEEN REPORTED WITH THESE STORMS. STRONG WINDS..HAIL AND HEAVY RAIN CAN BE EXPECTED AS THESE STORMS MOVE NORTHEAST ACROSS TAYLOR AND BURWELL. SMITH 22012 NNNNIIA ZCZC WBC229 WUUS RWRD Ø10545 TOMASVROFK

ZZZZZ

BULLETIN IMMEDIATE BROADCAST REQUESTED SEVERE THUNDERSTORM WARNING NATIONAL WEATHER SERVICE NORFOLK NE 1240AM CDT WED SEP 01 1982 EXPIRES 130AM CDT

#31

COUNTIES AFFECTED NE WAYNE

THE NATIONAL WEATHER SERVICE HAS ISSUED A SEVERE THUNDERSTORM WARNING EFFECTIVE UNTIL 130AM CDT FOR PERSONS IN WAYNE COUNTY OF NORTHEAST NEBRASKA.

AT 1235AM CDT RADAR INDICATED SEVERE THUNDERSTORMS 20 MILES NORTHWEST OF WAYNE MOVING SOUTHEAST AT 30 MPH.

AT 1240AM CDT A 60 MPH WIND AND HAIL LARGER THAN GOLFBALLS WAS REPORTED AT RANDOLPH. NEWMAN 0550DZ

OMASVROFK :FSD OMA DSM:WUUS RWRD 010521 OMASVROFK

22222 FULLETIN IMMEDIATE · FROATCAST REQUESTED SEVERE THUNDERSTORM WARNING NATIONAL WEATHER SERVICE NORFOLK NE 1215AM CDT WED SEP 01 1982 EXPIRES 115AM CDT

#36


COUNTIES AFFECTED NE PIERCE CEDAR

THE NATIONAL WEATHER SERVICE HAS ISSUED A SEVERE THUNDERSTORM WARNING EFFECTIVE UNTIL 115AM CDT FOR PERSONS IN PIERCE AND CEDAR COUNTIES OF NORTHEAST NEBRASKA.

AT 1215AM CDT RADAR INDICATED SEVERF THUNDERSTORMS FROM 20 MILES SOUTEWEST OF AINSWORTE TO BLCOMFIELD MOVING SOUTHEAST AT 30 MILES AN HOUR.

A SEVERE THUNDERSTORM WATCH IS IN EFFECT UNTIL 4AM CDT FOR A PORTION OF NORTH CENTRAL AND NORTHEAST NEFRASKA. JOHNSON Ø5202 OMASVROFK :FSD OMA:WUUS RWRD 010450 OMASVROFK

22222 FULLETIN IMMEDIATE BROADCAST REQUESTED SEVERE THUNDERSTORM WARNING NATIONAL WEATHER SERVICE NORFOLK NE 1145PM CDT THE AUG 31 1982 EXPIRES 1245AM CDT



COUNTIES AFFECTED NE BROWN ROCK HOLT KNOX ANTELOPE

THE NATIONAL MEATHER SERVICE HAS ISSUED A SEVERE THUNDERSTORM WARNING EFFECTIVE UNTIL 1245AM CDT FOR PERSONS IN NORTHERN ANTELOPF BROWN...ROCK...HOLT AND KNOX COUNTIES OF NORTHERN NFBRASKA.

AT 1145PM CDERADAR INDICATED SEVERE THUNDERSTORMS FROM NIOBRARA TO 20 MILES SOUTHVEST OF O NEIL MOVING TO THE SOUTHEAST AT 30 MILES AN HOUR. A SEVERE THUNDERSTORM WAS ALSO 10 MILES SOUTHVEST OF AINSWORTE.

A SEVERE THUNDERSTORM WATCH IS IN EFFECT UNTIL 4AM CDT FOR A PORTION OF NORTH CENTRAL AND NORTHEAST NEBRASKA. NEWMAN 2452 OMASVROFK WUUS RWRD 010335 OMASVROFK

NNNN

ZZZZZ FULLETIN IMMEDIATE FROADCAST REQUESTED SEVERE THUNDERSTORM WARNING NATIONAL WEATHER SERVICE NORFOLK NE 1035PM CDT TUE AUG 31 1982 EXPIRES 1135PM CDT

COUNTIES AFFECTED NE HOLT ROCK

THE NATIONAL WEATHER SERVICE HAS ISSUED A SEVERE THUNDERSTORM WARNING EFFECTIVE UNTIL 1135PM CDT FOR PERSONS IN HOLT AND THE NORTHERN PORTION OF ROCK COUNTY OF NORTH CENTRAL NEBRASKA.

AT 1030PM CDT RADAR INDICATED A SEVERE THUNDERSTORM 20 MILES NORTH OF STUART MOVING SOUTHEAST AT 30 MPE.

A SEVERE THUNDERSTORM WATCH IS IN EFFECT UNTIL 4AM CDT FOR A PORTION OF NORTH CENTRAL AND NORTHFAST NEERASKA. NEWMAN 03392

in the same water many and an an and the same and an and the same and

#32

OMASVROFK << WUUS RWRD 010300 OMASVROFK

ZZZZZ PULLETIN IMMEDIATE BROADCAST REQUESTED SEVERE THUNDERSTORM WARNING NATIONAL WEATHER SERVICE NORFOLK NE 945PM CDT TUE AUG 31 1982 EXPIRES 1045PM CDT

#29

COUNTIES AFFECTED NE KEYA-PAHA

THE NATIONAL WEATHER SERVICE HAS ISSUED A SEVERE THUNDERSTORM WARNING EFFECTIVE UNTIL 1045PM CDT FOR PERSONS IN KEYA PAHA COUNTY OF NORTH CENTRAL NEFRAKSA.

AT 940PM CDT RALAR INDICATED A SEVERE THUNDERSTORM 10 MILES NORTEWEST OF NORDEN MOVING SOUTHEAST AT 30 MPH.

A SEVERE THUNDERSTORM WATCH IS IN EFFECT UNTIL 4AM CDT FOR A PORTION OF NORTH CENTRAL AND NORTHEAST NEBRASKAL. 19 03 14 15 NEWMAN 03032 OMASVROFK : OMA, FSD: WOUS00 KOFK 092300 ^ OMASVROFK

BULLETIN IMMEDIATE BROADCAST REQUESTED -SEVERE THUNDERSTORM WARNING NATIONAL WEATHER SERVICE NORFOLK NE 530PM CDT THU SEP 09 1982 EXPIRES 630PM CDT

DUPLIC ATE

ms

5L

COUNTIES AFFECTED NE HOLT

THE NATIONAL WEATHER SERVICE HAS ISSUED A SEVERE THUNDERSTORM WARNING EFFECTIVE UNTIL 530PM CDT FOR PERSONS IN HOLT COUNTY NEBRASKA.

AT 525PM CDT RADAR INDICATED A SEVERE THUNDERSTORM 5 MILES SOUTHWEST OF ONEIL NEBRASKA MOVING EAST AT 20 MPH. . GOLFBALL SIZE HAIL WAS REPORTED AT 450 PM CDT 6 MILES NORTH OF ONEIL AND AT 5PM CDT GOLFBALL SIZE HAIL WAS REPORTED 2 MILES EAST OF ATKISON. BOWERSOX 2230Z

NNNN

Ser 3 4 15 PH 1

WWWBJJA ZCZC VBC802 VUUS RWRD 092200 †OMASVROFK

DUPLICATE

ms

m

BULLETIN INNEDIATE BROADCAST REQUESTED SEVERE THUNDERSTORM VARNING INTIONAL VEATHER SERVICE NORFOLK NE 435FM CDT THU SEP 69 1982 EXPIRES 530PM CDT

COUNTIES AFFECTED WE HOLT

THE MATIONAL WEATHER SERVICE WAS ISSUED A SEVERE THUNDERSTORM WARNING EPPECTIVE UNTIL 530PM CDT FOR PERSONS IN HOLT COUNTY HEBRASHA. AT 430PM CDT RADAR INDICATED A SEVERE THUNDERSTORM IN MILES NORTH OF OMEIL IN NOLT COUNTY MOVING SOUTHEAST AT 25 MPN. AT 415PM CDT 20 MILES NORTHWEST OF ONEIL MAIL BROKE OUT VINDOWS ALSO HEAVY RAINS AND STRONG VINDS.

RPT # 1

BOVERSOX 21 37Z

KOMASUROFK OMA, FSD, DSM : WUUS RURD 298888 COR SEP 28 6 40 PM T **^OMASUROFK**

NAM

MARA

and the second second the second seco

BULLETIN IMMEDIATE BROADCAST REQUESTED SEVERE THUNDERSTORM WARNING NATIONAL WEATHER SERVICE NORFOLK NE 630PM CDT TUE SEP 28 1982 EXPIRES 730PM CDT

COUNTIES AFFECTED NE CEDAR WAYNE PIERCE MADISON

THE NATIONAL WEATHER SERVICE HAS ISSUED A SEVERE THUNDERSTORM WARNING EFFECTIVE UNTIL 730PM CDT FOR PERSONS CEDAR ... WAYNE ... EASTERN PIERCE AND EASTERN MADISON COUNTIES IN NORTHEAST NEBRASKA.

AT 625PM COT RADAR INDICATED AN AREA OF SEVERE THUNDERSTORMS FROM CENTRAL CEDAR COUNTY ACROSS EASTERN PIERCE AND WESTERN WAYNE COUNTES TO CENTRAL MADISON COUNTY.

AT 425PM COT WINDS GUSTED TO 81 MPH AT THE NORFOLK AIRPORT WITH NUMEROUS REPORTS OF MARBLE SIZE HAIL AND LARGER FROM THESE STORMS WITH VERY HEAVY RAIN REDUCING VISIBILITIES TO ZERO. THE THENDERSTORMS WERE MOVING TO THE NORTHEAST AT AROUND 40MPH. BOLMAN 23372

NN UN 3 3 A ZCZ C VB C9 35 VUUS RWRD 282230 TOMASVROFK

SEP 28 . 5 48 PM 12

出

BULLETIN INNEDIATE BROADCAST REQUESTED SEVERE THUNDERSTORM WARNING NATIONAL WEATHER SERVICE NORFOLK NE 530PM CDT TUE SEP 28 1982 EXPIRES 630PM CDT

COUNTIES AFFECTED WE CEDAR PIERCE MADISON PLATTE

THE NATIONAL WEATHER SERVICE HAS ISSUED A SEVERE THUNDERSTORM WARNING EFFECTIVE UNTIL 630 PM CDT FOR PERSONS IN CEDAR...PIERCE... MADISON AND PLATTE COUNTIES IN NORTHEAST MEBRASKA.

AT 525PH COT RADAR INDICATED A LINE OF SEVERE THUNDERSTORMS FROM NEAR CROFTON IN EAST KNOX COUNTY...THROUGH OSMOND AND PLAINVIEW TO NEAR ST. EDWARD IN SOUTHEAST BOOME COUNTY.

THESE THUNDERSTORMS HAVE PRODUCED THREE QUARTER INCH MAIL AT CREIGHTON IN KNOX COUNTY AND TREE LIMBS AND POWER LINES DOWN AT ALBION IN BOOME COUNTY.

THE LINE OF THUNDERSTORMS WAS NOVING TO THE EAST AT 28 MPH WITH THE INDIVIDUAL THUNDERSTORMS MOVING TO THE NORTH NORTHEAST AT 55 MPH. BOW MAN 2234Z N'N'NN

OMASVROFK WUUS RWRD 260000 CMASVROFK

BULLETIN IMMEDIATE BROADCAST REQUESTED SEVERE THUNDERSTORM WARNING NATIONAL WEATHER SERVICE NORFOLK NE 715PM CDT TUE OCT 5 1982 EXPIRES 745PM CDT

COUNTIES AFFECTED GARFIELD

THE NATIONAL WEATHER SERVICE HAS ISSUED A EVERE THUNDERSTORM WARNING EFFECTIVE UNTIL 1030PM CDT FOR PERSONS IN GARFIELD COUNTY IN NORTH CENTRAL NEBRASKA.

AT 705PM CDT RADAR INDICATED A SEVERE THUNDERSTORM 10 MILES SOUTHWEST OF BURWELL NEBRASKA MOVING TOWARD THE NORT EAST AT 40 MILES AN HOUR. A SEVERE THUNDERSTORM WATCH CONTINUES FOR LL OF NORTHEAST NEBRASEA JOHNSON POWMAN 2337Z

and a second with the second and the second and a second as the to be second and a second as a second

OMAS VROFK WUUS RWRD 262025 OMASVROFK

BULLETIN IMMEDIATE BROADCAST REQUESTED SEVERE THUNDERSTORM WARNING NATIONAL WEATHER SERVICE NORFOLK NE 725PM CDT TUF OCT 5 1982 EXPIRES 830PM CDT

COUNTIES AFFECTED WHEELER. . EASTERN HOLT AND GARFIELD

THE NATIONAL WEATHER SERVICE HAS ISSUED A EVERE THUNDERSTORM WARNING FFFECTIVE UNTIL 830PM CDT FOR PERSONS IN WHEELER..EASTERN HOLT AND EASTERN GARFIELD COUNTIES IN NORT EAST NEBRASKA.

Bit 5 7 32 M 1

AT 720PM CDT RADAR INDICATED A LINE OF THUNDERSTORMS FROM O NIEL NEBRASKA TO FURWELL NEERASKA MOVING TOWARD THE NORTHEAST AT 40 MPH.

MARBLE SIZED HAIL WAS REPORTED AT CHAMBERS NEBRASKA IN SOUTHERN HOLT COUNTY

JOHNSON 00302

NNNNOKCROBOIC SDUS90 KOKC 032221 OKC 2230 PPINE;

<>##<A<
</pre>

<ZCZC ARBŠVSAPN
</pre>
vFUS RVRD 032220

ARPSVRAPN

ZZZZZZ

PULLETIN...IMMEDIATE BROAECAST REQUESTED

SEVERE THUNDERSTORM WARNING

NATIONAL WEATHER SERVICE ALPENA MI

620PM EDT TUE AUG 03 1982 EXPIRES 715PM EDT

COUNTIES AFFECTED MI MONTMORENCY ALPENA ALCONA

THE NATIONAL WEATHER SERVICE HAS ISSUED A SEVERE THUNDERSTORM WARNING EFFECTIVE UNTIL 715PM EDT FOR MONTMORENCY ALPENA AND ALCONA COUNTIES AND ADJACENT COASTAL WATERS OF ALPENA AND ALGONA COUNTIES.

AT 615PM EDT A SEVERE THUNDERSTORM WAS INDICATED IN SOUTHFAST MONTMORENCY COUNTY AND WAS MOVING SCUTHEAST AROUND 35 MPH. AREA MOST AFFECTED WOULD BE SOUTHERN ALPENA COUNTY AND NORTHERN ALCONA COUNTY.

IF TEREATENING CONDITIONS ARE SIGHTED BE PREPARED TO MOVE TO A PLACE OF SAFETY. RC.

OK CS VROKC

:TOP,OKC:WOUS00 KOKC 052320 WUUS RWRC 052225] {{}-OKCSVROKC{{}}222222{{}'''''{{}}222225} }BULLETIN - IMMEDIATE BROADCAST REQUESTED SEVERE THUNCERSTORM WARNING CORRECTION NATIONAL WEATHER SERVICE OKLAHCMA CITY OK {525 PM CDT THU AUG 5 1982 EXPIRES 0520 PM CDT

#10

COUNTIES AFFECTED OK ALFALFA

THE NATIONAL WEATHER SERVICE HAS ISSUED A SEVERE THUNDERSTORM WARNING EFFECTIVE UNTIL 620 PM CDT FOR THE FOLLOWING COUNTIES IN OKLAHOMA... ALFALFA

AT 520 PM CDT RADAR INDICATED A SEVERE THUNDERSTORM IN ALFALFA COUNTY ABOUT 4 MILES WEST OF CHEROKEE. THE THUNDERSTORM WAS MOVING TOWARD THE EAST AT ABOUT 5 MILES AN HOUR.

DUE TO THE SLOW MOVMENT OF THIS THUNDERSTORM HEAVY RAINFALL AMOUNTS AND LOCALIZED FLOODING ARE POSSIBLE. OKCSVROKC :FTW,OKC:WOUSØØ KOKC 280245 OKCSVRCKC ZZZZZ{{} EULLETIN - IMMEDIATE BROADCAST REQUESTED SFVERE THUNDERSTORM WARNING NATIONAL WEATHER SERVICE OKLAHOMA CITT OK {845 PM CDT FRI AUG 27 1982 EXPIRES 945 PM

COUNTIES AFFECTED OK PONTOTOC COAL MURRAY CARTER JOHNSTON

THE NATIONAL WEATHER SERVICE HAS ISSUED A SEVERE THUNDERSTORM WARNING EFFECTIVE UNTIL 945 PM CDT FOR THE FOLLOWING COUNTIES IN OKLAHOMA... SCUTHEAST HALF OF PONTOTOC...COAL...MURRAY...CARTER... AND JOENSTON.

AT 845 PM CDT RADAR INDICATED A LINE OF HEAVY TO SEVERE THUNDERSTORMS EXTENDING FROM NEAR CALVIN SOUTHWEST TO NEAR DAVIS. THUNDERSTORMS WERE MOVING TOWARD THE SOUTH AT 25 MPH.

CDT

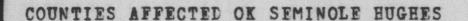
NNNN

Aug 27 8 15 MM

#125

NNNN

OKCTOROKC :OKC:WOUSØØ KOKC 280200 OKCTOROKC ZZZZZ{{} FULLETIN - EBS ACTIVATION REQUESTED TORNADO WARNING NATIONAL WEATHER SERVICE OKLAHOMA CITY OK {810 PM CDT FRI AUG 27 1982 EXPIRES 900 PM CDT



THE NATIONAL WEATHER SERVICE HAS ISSUED A TORNADO WARNING EFFECTIVE UNTIL 900 PM CDT FOR THE FOLLCWING COUNTIES IN OKLAHOMA... SOUTHERN SEMINOLE AND ALL OF BUGHES.

AT 810 FM RADAR INDICATED TWO POSSIBLE TORNALCES. ONE WAS NEAR MAUD AND THE OTHER WAS 3 MILES NORTHEAST OF SASAKWA. THE STORMS WERE MOVING TO THE SOUTHEAST AT 25 MPH. NNNN++A ZCZC WBC213 WUUS13 RWRC 280200 +OKCSVROKC ZZZZZ------BULLETIN - IMMEDIATE BROADCASI REQUESTED SEVERE THUNDERSTORM WARNING NATIONAL WEATHER SERVICE OKLAHOMA CITY OK 800 PM CDT FRI AUG 27 1982 EXPIRES 900 , PM CDT COUNTIES AFFECTED OK SEMINOLE HUGHES

-1-

THE NATIONAL WEATHER SERVICE HAS ISSUED A SEVERE THUNDERSTORM WARNING EFFECTIVE UNTIL 900 PM CDT FOR THE FOLLOWING COUNTIES IN OKLAHOMA... SEMINOLE AND HUGHES

AT 800 PM CDT RADAR INDICATED SEVERE THUNDERSTORMS FROM JUST WEST OF HOLDENVILLE WESTWARD TO NEAR MAUD. THESE STORMS WERE MOVING TO THE SOUTHEAST AT 25 MPH.

AT 715 PM RADAR INDICATED AN AREA OF TNUNDERSTORMS ABOUT 70 MIL ZCZC WBC208 WUUS13 RWRC 280145 TOKCSVROKC #121 77777-----BULLETIN - IMMEDIATE BROADCAST REQUESTED SEVERE THUNDERSTORM WARNING NATIONAL WEATHER SERVICE OKLAHOMA CITY OK -745 PM CDT FRI AUG 27 1982 EXPIRES 815 PM CDT COUNTIES AFFECTED OK POTTAWATOMIE THE NATIONAL WEATHER SERVICE HAS ISSUED A SEVERE THUNDERSTORM WARNING EFFECTIVE UNTIL 815 PM CDT FOR THE FOLLOWING COUNTIES IN OKLAHOMA ... EASTERN POTTAWATOMIE

AT 745 PM RADAR INDICATED A SEVERE THUNDERSTORM 8 MILES SOUTHEAST OF SHAWNEE MOVING TO THE SOUTHEAST AT 25 MILES AN HOUR.

COUNTIES AFFECTED OK SEMINOLE HUGHES OKFUSKEE

THE NATIONAL WEATHER SERVICE HAS ISSUED A SEVERE THUNDERSTORM WARNING EFFECTIVE UNTIL 800 PM CDT FOR THE FOLLOWING COUNTIES IN OKLAHOMA... SEMINOLE HUGHES AND SOUTHERN OKFUSKEE.

AT 705 PM CDT RADAR INDICATED SEVERE THUNDERSTORMS NEAR CROMWELL AND NEAR SASAKWA MOVING TO THE EAST AT 20 MILES AN HOUR.

510 PM MIIA ZCZC WBC174 An 27 7 co M W WIUS13 RWRC 280100 TOKCSVROKC ZZZZZ ----BILLETIN - IMMEDIATE BROADCAST REQUESTED SEVERE THUNDERSTORM WARNING NATIONAL WEATHER SERVICE OKLAHOMA CITY OK -700 PM CDT FRI AUG 27 1982 EXPIRES 800 PM CDT

COUNTIES AFFECTED OK STEPHENS

THE NATIONAL WEATHER SERVICE HAS ISSUED A SEVERE THUNDERSTORM WARNING EFFECTIVE UNTIL 800 PM CDT FOR THE FOLLOWING COUNTIES IN OKLAHOMA ... STEPHENS.

AT 655 PM CDT RADAR INDICATED A SEVERE THUNDERSTORM NEAR DUNCAN MOVING TOWARD THE EAST AT 20 MPH. THIS THUNDERSTORM PRODUCED MARBLE TO GOLF BALL SIZED HAIL IN SOUTHERN PORTIONS OF DUNCAN AT 650 PM.

#117

BULLETIN - IMMEDIATE BROADCAST REQUESTED CORRECTED SEVERE THUNDERSTORM WARNING NATIONAL WEATHER SERVICE OKLAHOMA CITY OK 555 PM CDT FRI AUG 27 1982 EXPIRES 7 PM CDT

COUNTIES AFFECTED OK MCCLAIN GARVIN STEPHENS GRADY COMMANCHE COTTON

#114

THE NATIONAL WEATHER SERVICE HAS ISSUED A SEVERE THUNDERSTORM WARNING EFFECTIVE UNTIL 7 PM CDT FOR THE FOLLOWING COUNTIES IN OKLAHOMA...SOUTHERN MCCLAIN GARVIN SOUTHERN GRADY STEPHENS COMMANCHE AND COTTON.

AT 550 PM CDT RADAR INDICATED A LINE OF SEVERE THUNDERSTORMS EXTENDING FROM NEAR LEXINGTON TO 5 MILES SOUTHWEST OF LAWTON. THUNDERSTORMS WITHIN THIS LINE ARE MOVING TOWARD THE EAST AT 20 MPH. THE LINE IS MOVING SOUTHWARD AT ABOUT 10 MPH.

NNNN

OKCSVROKC :OKC:WCUS00 KOKC 282315 COR OKCSVROKC ZZZZZ{{} BULLETIN - IMMEDIATE BROADCAST REQUESTED CORRECTED SEVERE THUNDERSTORM WARNING NATIONAL WEATHER SERVICE OKLAHCMA CITY OK {510 PM CDT FRI AUG 27 1982 EXPIRES 615 PM CDT

COUNTIES AFFECTED OK CLEVELAND POTTCWATOMIE

THE NATIONAL WEATHER SERVICE HAS ISSUED A SEVERE THUNDERSTORM WARNING EFFECTIVE UNTIL 615 PM CDT FOR THE FOLLOWING COUNTIES IN OKLAHOMA... CLEVELAND AND POTTOWATOMIE.

AT 510 PM CDT RADAR INDICATED A LINE OF SEVERE THUNDERSTORMS EXTENDING FROM NEAR MCCLOUD TO NEAR NOBLE THEN SOUTHWESTWARD TO NEAR LAWTON. STORMS IN THIS LINE ARE MOVING TOWARD THE EAST AT 20 MPH.

COUNTIES AFFECTED OK CLEVELAND POTTOWATOMIE

THE NATIONAL WEATHER SERVICE HAS ISSUED A SEVERE THUNDERSTORM WARNING EFFECTIVE UNTIL 615 PM CDT FOR THE FOLLOWING COUNTIES IN OKLAHOMA... CLEVELAND AND POTTOWATOMIE.

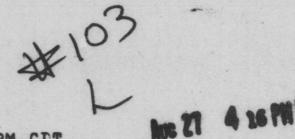
AT 510 PM CDT RADAR INDICATED A LINE OF SEVERE THUNDERSTORMS EXTENDING FROM NEAR MCCLOUD TO NEAR NOBLE THEN SOUTHWESTWARD TO NEAR LAWTON. STORMS IN THIS LINE ARE MOVING TOWARD THE EAST AT 20 MPH. OKCSVROKC :OKC:WOUS00 KOKC 272300 ^OKCSVROKC ZZZZZ(() BULLETIN - IMMEDIATE BROADCAST REQUESTED SEVERE THUNDERSTORM WARNING NATIONAL WEATHER SERVICE OKLAHOMA CITY OK (457 PM CDT FRI AUG 27 1982 EXPIRES 600, PM CDT

103

COUNTIES AFFECTED OK KIOWA COMMANCHE GRADY MCCLAIN

THE NATIONAL WEATHER SERVICE HAS ISSUED A SEVERE THUNDERSTORM WARNING EFFECTIVE UNTIL 600 PM CDT FOR THE FOLLOWING COUNTIES IN OKLAHOMA... KIOWA COMMANCHE GRADY...AND MCCLAIN.

AT 455 PM CDT RADAR INDICATED LINE OF SEVERE THUNDERSTORMS EXTENDING FROM NEAR NOBLE TO 5 MILES NORTH OF LAWTON THEN TO JUST SOUTH OF HOBART. THUNDERSTORMS WITHIN THIS LINE ARE MOVING TOWARD THE EAST AT 20 MILES AN HOUR. THE LINE OF ACTIVITY IS MOVING SOUTHWARD AT 10 TO 15 MPH. THESE STORMS ARE CAPABLE OF PRODUCING WINDS OF 70 MPH OR MORE...LARGE HAIL AND VERY HEAVY RAIN. OKCSVROKC WOUS00 KOKC 272300 OKCSVRCKC 2ZZZZ{{} FULLFTIN - IMMEDIATE PROADCAST REQUESTED SEVERE THUNDERSTORM WARNING NATIONAL WEATHER SERVICE OKLAECMA CITY OK {415 PM CDT FRI AUG 27 1982 EXPIRES 515 PM CDT



COUNTIES AFFECTED OK CLEVELAND POTTAWATOMIE

THE NATIONAL WEATHER SERVICE HAS ISSUED A SEVERE THUNDERSTORM WARNING EFFECTIVE UNTIL 515 PM CDT FOR THE FOLLOWING COUNTIES IN OKLAHOMA... CLEVELAND AND POTTAWATOMIE.} AT 415 PM THE OKLAHOMA CITY RADAR INDICATED A SEVERE THUNDERSTORM ABOUT 6 MILES NORTHWEST OF LITTLE AXE MOVING TOWARD THE FAST AT 20 MILES PER HOWR. HEAVY RAIN...HIGH WINDS...AND HAIL CAN BE EXPECTED FROM THIS THUNDERSTORM. OKCSVROKC WOUS00 KOKC 272200 OKCSVRCKC ZZZZZ{{} FULLETIN - IMMEDIATE BRCADCAST REQUESTED SEVERE THUNDERSTORM WARNING NATIONAL WEATHER SERVICE OKLAHCMA CITY OK { 4 PM CDT FRI AUG 27 1982 EXPIRES 5 PM CDT

COUNTIES AFFECTED OK CADDO GRADY

THE NATIONAL WEATHER SERVICE HAS ISSUED A SEVERE THUNDERSTORM WARNING EFFECTIVE UNTIL 5 PM CDT FOR THE FOLLOWING COUNTIES IN OKLAHOMA... CADDO AND WESTERN GRADY.} AT 4 PM THE CKLAHOMA CITY RADAR INDICATED A SEVERE THUNDERSTORM ABOUT 2 MILES SOUTH OF FORT COEB MOVING TOWARD THE FAST AT 20 MILES FER HOUR. HEAVY RAIN...HIGH WINDS...AND HAIL CAN BE FAPECTED FROM THIS THUNDERSTORM.

#10

hm 27 4 or PH 'W

Ser 2 8 34 MM


CDT

COUNTIES AFFECTED ON OKFUSHEE HUGHES

THE NATIONAL WEATHER SERVICE HAS ISSUED A SEVERE THUNDERSTORM WARNING EFFECTIVE UNTIL 900 PM M CDT FOR THE FOLLOWING COUNTIES IN OKLAHOMA... SOUTHERN OKFUSKEE AND NORTHERN HUGHES

AT 825PM A SEVERE THUNDERSTORM WAS LOCATED 3 MILES NORTHEAST OF WEIUMKA. IT WAS MOVING TO THE EAST SOUTHEAST AT 15 MPH. HIGH WINDS AND BRIEF HEAVY RAINS CAN BE EXPECTED WITH THIS THUNDERSTORM.

PERSONS IN THE VICINITY OF THE THUNDERSTORM SHOULD TAKE IMMEDIATE PRECAUTIONS AGAINST HIGH WINDS AND BRIEF FLOODING OF LOW LYING AREAS.



COUNTIES AFFECTED OK CADDO CANADIAN GRADY

THE NATIONAL WEATHER SERVICE HAS ISSUED A SEVERE THUNDERSTORM WARNING EFFECTIVE UNTIL 515 PM CDT FOR THE FOLLOWING COUNTIES IN OKLANOMA... CADDO CANADIAN AND NORTHERN GRADY

AT 415 PM RADAR INDICATED A SEVERE THUNDERSTORM MEAR BINGER OK MOVING TOWARDS THE NORTHEAST AT 35 MPN.

CO13 04607 39-1NF 47E

COUNTIES AFFECTED OK CLEVELAND-OKLAHOMA-POTTAWATOMIE LINCOLN

THE NATIONAL WEATHER SERVICE HAS ISSUED A SEVERE THUNDERSTORM WARNING EFFECTIVE UNTIL 945 PM CDT FOR THE FOLLOWING COUNTIES IN OKLAHOMA... NORHTEAST CLEVELAND- SOUTHEAST OKLAHOMA- NORTHWEST POTTAWATOMIE AND SOUTHERN LINCOLN.

AT 855 PM RADAR INDICATED SEVERE THUNDERSTORMS LOCATED 3 MILES SOUTH WEST OF MCCLOUD AND 10 MILES EAST OF MOORE MOVING TOWARD THE NORTHEAST AT 25 MILES AN HOUR.

THESE STORMS POSSIBLY COULD PRODUCE HAIL- STRONG WINDS AND HEAVY RAIN. PERSONS IN THE PATHS OF THESE STORMS SHOULD BE ALERT AND READY TO MOVE TO SAFETY IF THREATNING WEATHER APPROACHES.

OKCSVROKC : OKC:WOUS00 KOKC 140300 ^ OKCSVROKC ZZZZZ(() BULLETIN - IMMEDIATE BROADCAST REQUESTED SEVERE THUNDERSTORM WARNING NATIONAL WEATHER SERVICE OKLAHOMA CITY OK (950 PM CDT MON SEP 13 1982 EXPIRES 1030PM CDT

COUNTIES AFFECTED OK LINCOLN

THE NATIONAL WEATHER SERVICE HAS ISSUED A SEVERE THUNDERSTORM WARNING EFFECTIVE UNTIL 1030 PM CDT FOR THE FOLLOWING COUNTIES IN OKLAHOMA... SOUTHERN LINCOLN

AT 950 PM RADAR INDICATED A SEVERE THUNDERSTORM 3 MILES EAST OF MEEKER OKLAHOMA MOVING TOWARDS THE NORTHEAST 25 MPH.

NNNN

OKCTOROKC :OKC:WOUS00 KOKC 140200 OKCTOROKC ZZZZZ{{}} BULLETIN - EBS ACTIVATION REQUESTED TORNADO WARNING NATIONAL WEATHER SERVICE OKLAHOMA CITY OK {830 PM CDT MON SEP 13 1982 EXPIRES 900 PM CDT

COUNTIES AFFECTED ON CLIVELAND, OKLAHOMA, POTTAWATOMIE

THE NATIONAL WEATHER SERVICE HAS ISSUED A TORNADO WARNING EFFECTIVE UNTIL 900 PM CDT FOR THE FOLLOWING COUNTIES IN OKLAHOMA... NORTHEASTERN CLEVELAND, SOUTHEASTERN OKLAHOMA AND NORTHERN POTTAWATOMIE

Same Billing

AT 830 FM RADAR INDICATED A POSSIBLE TORNADO 10 MILES SOUTH SOUTHWEST OF MCCLOUD OKLAHOMA. IT WAS MOVING TOWARD THE NORTHEAST AT 20 MILES AN HOUR. COUNTIES AFFECTED OK CLEVELAND-OKLAHOMA

THE NATIONAL WEATHER SERVICE HAS ISSUED A TORNADO WARNING EFFECTIVE UNTIL 800 PM CDT FOR THE FOLLOWING COUNTIES IN OKLAHOMA... NORTHERN CLEVELAND AND SOUTHERN OKLAHOMA

NILA

SEVERAL REPORT OF TORNADOES AND FUNNEL CLOUDS HAVE BEEN RECEIVED DURING THE PAST 10 MINUTES FROM THE NORMAN VICINITY. PERSONS IN NORMAN- MOORE AND SOUTHERN OKLAHOMA CITY SHOULD BE ALERT AND READY TO TAKE COVER IF THREATNING WEATHER APPROACHES. OKCTOROKC WOUS 00 KOKC 140100 OKCTOROKC ZZZZZ{{} BULLETIN - EBS ACTIVATION REQUESTED TORNADO WARNING NATIONAL WEATHER SERVICE OKLAHOMA CITY OK {755 PM CDT MON SEP 13 1982 EXPIRES 830 PM CDT

COUNTIES AFFECTED OF OKLAHOMA CLEVELAND

THE NATIONAL WEATHER SERVICE HAS ISSUED A TORNADO WARNING EFFECTIVE UNTIL 830 PM CDT FOR THE FOLLOWING COUNTIES IN OKLAHOMA... NORTHERN CLEVELAND AND SOUTHERN OKLAHOMA. AT 755 PM RADAR INDICATED A POSSIBLE TORNADOE NEAR DRAPER LAKE IN SOUTHEASTERN OKLAHOMA COUNTY AND ANOTHER POSSIBLE TORNADO 7 MILES EAST SOUTHEAST OF MOORE.

K

THE STORMS ARE MOVING TOWARD THE NORTHEAST AT 20 MILES AN HOUR.

OKCSVROKC :OKC:WOUS00 KOKC 180000 OKCSVROKC ZZZZZ[{} FULLETIN - IMMEDIATE BROADCAST REQUESTED SEVERE THUNDERSTORM WARNING NATIONAL WEATHER SERVICE OKLAHCMECHTE OF { G00PM CDT FRI SEP 17 1982 EXPIRES 700PM CDT

COUNTIES AFFECTED OK KINGFISHER

NNNN

THE NATIONAL WEATHER SERVICE HAS ISSUED A SEVERE THUNDERSTORM WARNING EFFECTIVE UNTIL 700PM CDT FOR THE FOLLOWING COUNTIES IN OKLAHOMA... KINGFISHER.

AT 6 PM CDT RADAR INDICATED A SEVERE THUNDERSTORM LOCATED NEAR LACEY OKLAHOMA. MOVEMENT OF THE THUNDERSTORM WAS TOWARD THE SOUTHEAST AT 30 MPH. HAIL.GUSTY WINDS AND HEAVY RAIN CAN HE EXPECTED WITH THIS THUNDERSTORM. PERSONS IN KINGFISHER AND DOVER SHOULD BE ALERT FOR THE POSSIBILITY OF SEVERE WEATHER AS THIS THUNDERSTORM APPROACHES WITHIN THE NEXT 30 TO 45 MINUTES.

NNNN

ORCSVROKC :OKC: PROD KOKC 150405 PRODUCT DESIGNATOR 150300 OKCSVROKC ZZZZZ{{} PULLETIN - IMMEDIATE BROADCAST REQUESTED SEVERE THUNDERSTORM WARNING NATIONAL WEATHER SERVICE OKLAHOMA CITY OK 1005 PM CDT TUE SEP 14 1982 EXPIRES 1045 PM CDT

COUNTIES AFFECTED OK LINCOLN OKFUSKEE

THE NATIONAL WEATHER SERVICE HAS ISSUED A SEVERE THUNDERSTORM WARNING EFFECTIVE UNTIL 1045 PM CDT FOR THE FOLLOWING COUNTIES IN OKLAHOMA...EXTREME SOUTHEASTERN LINCOLN AND NORTHWEST OKFUSKEE

A SEVERE THUNDERSTORM WAS INDICATED BY RADAR 8 MILES EAST OF MEEKER MOVING TOWARD THE EAST NORTHEAST AT 25 MILES AN HOURS. OKCSVROKC :OKC

PRODUCT DESIGNATOR:150300 OKCSVRONC ZZZZZ{{} PULLETIN - IMMEDIATE BROADCAST REQUESTED SEVERE THUNDERSTORM WARNING CORRECTION NATIONAL WEATHER SERVICE OKLAHCME CITY OK { 845 PM CDT TUE SEP 14 1982 EXPIRES 945 PM CDT

COUNTIES AFFECTED ON OKLAHOMA GRADY CANADIAN CADDO WASHITA

THE NATIONAL WEATHER SERVICE HAS ISSUED A SEVERE THUNDERSTORM WARNING EFFECTIVE UNTIL 945 PM CDT FOR THE FOLLOWING COUNTIES IN OKLAHOMA... OKLAHOMA, NORTHERN GRADY, SOUTHERN CANADIAN, AND EASTERN WASHITA AND NORTHERN CADDO. }AN AREA OF SEVERAL SEVERE THUNDERSTORMS EXTENDING FROM 10 MILES FAST OF CORDELL TO EL RENO TO JONES. MANY REPORTS OF LARGE HALL ANE WINDS GUSTING TO 75 MILES PER HOUR HAVE BEEN REPORTED IN THIS AREA.

+#211 \$ 784

Ser 14 9 00 10 10

NNNN11A ZCZC WBC746 WUUS13 RWRC 142300 tOKCSVROKC ZZZZZ------BULLETIN - IMMEDIATE BROADCAST REQUESTED SEVERE THUNDERSTORM WARNING NATIONAL WEATHER SERVICE OKLAHOMA CITY OK - 547 PM CDT TUE SEP 14 1982 EXPIRES 645 PM CDT

#22

COUNTIES AFFECTED OK LOGAN OKLAHOMA LINCOLN

THE NATIONAL WEATHER SERVICE HAS ISSUED A SEVERE THUNDERSTORM WARNING EFFECTIVE UNTIL 645 PM CDT FOR THE FOLLOWING COUNTIES IN OKLAHOMA... SOUTHERN LOGAN NORTHERN OKLAHOMA AND WESTERN LINCOLN

AT 545 PM RADAR INDICATED A SEVERE THUNDERSTORM 5 MILES WEST OF LUTHER OKLAHOMA MOVING TOWARDS THE NORTHEAST AT 20 MPH. OKCSVROKC :OKC

PRODUCT DESIGNATOR:150000 ^OKCSVROKC 22222(()//////// BULLETIN - IMMEDIATE BROADCAST REQUESTED SEVERE THUNDERSTORM WARNING NATIONAL WEATHER SERVICE OKLAHOMA CITY OK (632 PM CDT TUE SEP 14 1982 EXPIRES 730 PM CDT

COUNTIES AFFECTED OK CANADIAN

THE NATIONAL WEATHER SERVICE HAS ISSUED A SEVERE THUNDERSTORM WARNING EFFECTIVE UNTIL 730 PM CDT FOR THE FOLLOWING COUNTIES IN OKLAHOMA... CANADIAN

AT 632 PM CDT RADAR INDICATED AT SEVERE THUNDERSTORM 3 MILES NORTHWEST OF EL RENO OK MOVING TOWARDS THE NORTHEAST AT 20 MPH.

#23

NINN

OKCSVROKC :OKC:WOUS00 KOIC 150000 OKCSVROKC ZZZZZ[{} PULLETIN - IMMEDIATE BROADCAST REQUESTED SEVERE THUNDERSTORM WARNING NATIONAL WEATHER SERVICE OKLAHOMA CITY OK { 644 PM CDT TUE SEP 14 1982 EXPIRES 745 PM 'CDT

COUNTIES AFFECTED OF OKLABOMA LOGAN LINCOLN

THE NATIONAL WEATHER SERVICE HAS ISSUED A SEVERE THUNDERSTORM WARNING EFFECTIVE UNTIL 745 PM CDT FOR THE FOLLOWING COUNTIES IN OKLAHOMA... NORTHERN OKLAHOMA SOUTHERN LOGAN AND WESTERN LINCOLN

AT 643 PM RADAR INDICATED A SEVERE THUNDERSTORM 3 MILES NORTH OF IDMOND OK MOVING TOWARDS THE NORTHEAST AT 20 MPH.



OKCTOROKC :OKC

PRODUCT DESIGNATOR:150100 OKCTORCKC ZZZZZ{{} BULLETIN - EBS ACTIVATION REQUESTED TORNADO WARNING NATIONAL WEATHER SERVICE OKLAHOMA CITY OK { 717 PM CDT TUE SEP 14 1982 EXPIRES 745 PM CDT

25

COUNTIES AFFECTED OF OKLAHOMA LINCOLN

THE NATIONAL WEATHER SERVICE HAS ISSUED A TORNADO WARNING EFFECTIVE UNTIL 745 PM CDT FOR THE FOLLOWING COUNTIES IN OKLAHOMA... BASTERN OKLAHOMA AND WESTERN LINCOLN

a dear in

AT 716 PM CDT RADAR INDICATED A POSSIBLE TORNADO 4 MILES SOUTH OF ARCADIA OK MOVING TOWARDS THE NORTHEAST AT 20 MPH.




OKCTOROKC :OKC

PRODUCT DESIGNATOR:150100 OKCTOROKC ZZZZZI{} PULLETIN - EBS ACTIVATION REQUESTED TORNADO WARNING NATIONAL WEATHER SERVICE OKLAHCMA CITY OK { 748 PM CDT TUE SEP 14 1982 EXPIRES 815 PM CDT

COUNTIES AFFECTED OK OKLAHOMA

THE NATIONAL WEATHER SERVICE HAS ISSUED A TORNADO WARNING EFFECTIVE UNTIL 815 PM CDT FOR THE FOLLOWING COUNTIES IN OKLAHOMA... WESTERN OKLAHOMA

AT 747 RADAR INDICATED A POSSIBLE TORNADO IN NORTHERN OKLAHOMA CITY NEAR BETHANY AND WAS MOVING TOWARDS THE NORTHEAST AT 20 MPH.



OKCSVROKC :OKC:WOUSØØ KOKC 150100 OKCSVRCKC ZZZZZ{{} FULLETIN - IMMEDIATE BROADCAST REQUESTED SEVERE THUNDERSTORM WARNING NATIONAL WEATHER SERVICE OKLAHOMA CITY OK { 743 PM CDT TUE SEP 14 1982 EXPIRES 845 PM CDT

COUNTIES AFFECTED OK OKLAHOMA LINCOLN

THE NATIONAL WEATHER SERVICE HAS ISSUED A SEVERE THUNDERSTORM WARNING EFFECTIVE UNTIL 845 PM CDT FOR THE FOLLOWING COUNTIES IN OKLAHOMA... EASTERN OKLAHOMA AND WESTERN LINCOLN

AT 743 PM CDT RADAR INDICATED A SEVERE THUNDERSTORM 5 MILES SOUTHEAST OF LUTHER OK MOVING TOWARDS THE NORTHEAST AT 20 MPH. OKCSVROKC :OKC:WCUSGO KOKC 150107 OKCSVROKC ZZZZZ[[] DULLETIN - IMMEDIATE BROADCAST REQUESTED SEVERE THUNDERSTORM WARNING MATIONAL WEATHER SERVICE OKLAHCMA CITY OK [805PM CDT TUE SEP 14 1982 EXPIRES 915 PM CDT

COUNTIES AFFECTED OK OKLAHOMA CANADIAN

THE NATIONAL WEATHER SERVICE HAS ISSUED A SEVERE THUNDERSTORM WARNING EFFECTIVE UNTIL 915 PM CDT FOR THE FOLLOWING COUNTIES IN OKLAHOMA...WESTERN OKLAHOMA AND EASTERN CANADIAN.

AT 805 PM CDT HAM OPERATOR REPORTS GOLFBALL SIZED HALL AND STRONG WINDS IN HASTERN CANADIAN COUNTY MOVING TOWARD THE NORTHERST AT 20 MPH.

OKCSVROKC :FTW:WOUS00 KOKC 082000 OKCSVROKC ZZZZZ{{} BULLETIN - IMMEDIATE BROADCAST REQUESTED SEVERE THUNDERSTORM WARNING NATIONAL WEATHER SERVICE OKLAHOMA CITY OK {255PM CDT FRI OCT 8 1982 EXPIRES 345 PM CDT

COUNTIES AFFECTED OK CARTER

THE NATIONAL WEATHER SERVICE HAS ISSUED A SEVERE THUNDERSTORM WARNING EFFECTIVE UNTIL 345 PM CDT FOR THE FOLLOWING COUNTIES IN OKLAHOMA... CARTER. AT 255PM CDT RADAR INDICATED A POSSIBLY SEVERE THUNDERSTORM 5 MILES SOUTHWEST OF ARDMORE. THIS STORM WAS MOVING TO THE NORTH NORTHEAST AT 45 MILES AN HOUR. RESIDENTS IN AND AROUND ARDMORE SHOULD EXPECT STRONG WINDS AND SOME POSSIBLE HAIL FROM THIS STORM.

#10

NNNN

COUNTIES AFFECTED OK MURRAY

THE NATIONAL WEATHER SERVICE HAS ISSUED A SEVERE THUNDERSTORM WARNING EFFECTIVE UNTIL 400 PM CDT FOR THE FOLLOWING COUNTIES IN QULANOMA... MURRAY.-

AT 310 PM CDT RADAR INDICATED A POSSIBLY SEVERE THUNDERSTORM 5 MILES NORTH OF ARDMORE MOVING TO THE NORTH NORTHEAST AT 45 MILES AN HOUR.

PERSONS IN MURRAY COUNTY SHOULD BE ALERT FOR STRONG VINDS AND SOME POSSIBLE HAIL.

NNNN

OKCSVROKC WOUSØØ KOKC Ø92100 OKCSVROKC ZZZZZ{{} FULLETIN - IMMED ATE BROADCAST REQUESTED SEVERE THUNDERSTORM WARNING NATIONAL VEATHER SERVICE OKLAHOMA CITY OK {355 PM CDT FRI OCT 8 1982 EXPIRES 445 PM CDT

COUNTIES AFFECTED OK PONTOTOC GARVIN

THE NATIONAL WEATHER SERVICE HAS ISSUED A SEVERE THUNDERSTORM WARNING EFFECTIVE UNTIL 445 PM CDT FOR THE FOLLOWING COUNTIES IN OKLAHOMA... EASTERN PONTOTOC AND WESTERN GARVIN.} AT 345 PM CDT RADAR INDICATED A POSSIBLY SEVERE THUNDERSTORM NEAR SULPHUR MOVING TO THE NORTH NORTHEAST AT 45 MILES AN HOUR.

#12

PERSONS IN THE PATH OF THIS STORM SHOULD EXPECT STRONG WINDS AND SOME POSSIBLE HAIL.

CKCSVROKC WOUSØØ KOKC Ø82200 OKCSVROKC ZZZZZ{{} BULLETIN - IMMEDIATE BROADCAST REQUESTED SEVERE THUNDERSTORM WARNING NATIONAL WEATHER SERVICE OKLAHOMA CITY OK {415 PM CDT FRI OCT 8 1982 EXPIRES 500 PM CDT

COUNTIES AFFECTED OK SEMINOLE

THE NATIONAL WEATHER SERVICE HAS ISSUED A SEVERE THUNDERSTORM WARNING EFFECTIVE UNTIL 500 PM CDT FOR THE FOLLOWING COUNTIES IN OKLAHOMA... SEMINOLE.] AT 410 PM CDT RADAR INDICATED A POSSIBLY SEVERE THUNDERSTORM 15 MILES SOUTH OF SEMINOLE MOVING TO THE NORTH NORTHEAST AT 45 MILES AN HOUR.

PERSONS IN SEMINOLE COUNTY SHOULD BE ALERT FOR STRONG WINDS AND SOME POSSIBLE HAIL. ZCZC VBC366 WHIIS13 RWRC 012250 TOKCSVR OKC 22222 BULLET IN - IMMEDIATE BROAD CAST REQUESTED SEVERE THUNDER STORM WAR STING NATIONAL WEATHER SERVICE OKLANONA CITY OK cstor 1 4 02 PM "M2 350 PH CST MON NOV 1 1982 EXPIRES 450- PH

COUNTIES AFFECTED OK MARSHALL-BRYAN

THE NATIONAL VEATHER SERVICE HAS ISSUED A SEVERE THINDERSTORM WARNING EFFECTIVE UNTIL 490- PM CST FOR THE FOLLOWING COUNTIES IN ONLAHONA.... SOUTHEASTERN MARSHALL AND VESTERN BRYAN.

AT 350 PH CST RADAR INDICATED A SEVERE THUNDERSTORM 10 MILES SOUTH OF KINGSTON ONLAHONA MOVING TOWARD THE NORTHEAST AT 20 MPH. ONE INCH HAIL AND WINDS POSSIBLY GUSTING TO GO MPH ARE POSSIBLE WITH THIS STORM WITH THE POSSIBILITY OF VERY HEAVY RAINFALL CAUSING FLOODING IN LOW LYING AREAS AND POOR DRAINAGE AREAS.

COUNTIES AFFECTED OK POTTAWATOMIE

THE NATIONAL WEATHER SERVICE HAS ISSUED A SEVERE THUNDERSTORM WARNING EFFECTIVE UNTIL 920 PM CST FOR THE FOLLOWING COUNTIES IN OKLAHOMA... POTTAWATOMIE

AT 815PM CST RADAR INDICATED SEVERE THUNDERSTORMS NEAR WANETTE AND NEAR TECUMSEH. BOTH OF THESE STORMS WERE MOVING TOWARD THE NORTHEAST AT 35 MILES AN HOUR. ACSVROKC :OKC:WOUS00 KOKC 020200 OKCSVROKC ZZZZZ[[] FULLETIN - IMMEDIATE BROADCAST REQUESTED SEVERE THUNDERSTORM WARNING NATIONAL WEATHER SERVICE OKLAHOMA CITY OK [745 PM CST WED DEC 1 1982 EXPIRES 845 PM CST

COUNTIES AFFECTED OK MCCLAIN GARVIN PONTOTOC

THE NATIONAL WEATHER SERVICE HAS ISSUED A SEVERE THUNLERSTORM ' WARNING EFFECTIVE UNTIL 845 PM CST FOR THE FOLLOWING COUNTIES IN OKLAHOMA... EASTERN MCCLAIN...EASTERN GARVIN...AND WESTERN PONTOTOC.

RADAR INDICATED A SEVERE THUNDERSTORM 5 MILES WEST OF PAULS VALLEY. THIS STORM IS MOVING TOWARD TO EAST NORTHEAST AT 40 MILES AN HOUR AND WILL GO OVER PAULS VALLEY SOON.

COUNTIES AFFECTED OK POTTAWAT OF IE

THE NATION L WEATHER SERVICE HAS ISSUED A SEVERE THUNDER STORM WARNING EFFECTIVE UNTIL 820 FM CST FOR THE FOLLOWING COUNTIES IN GOLAHOMA... POTTAWAT ON IE.

AT 720 FM CST RADAR INDICATED A SEVERE THUNDER STORM 10 MILES SOUTHWEST OF SHAWNEE MOVING TOWARD THE NORTHEAST AT 35 MILES AN HOUR. -

101

COUNTIES AFFECTED OK PAYNE PAWNEE

THE NATIONAL WEATHER SERVICE HAS ISSUED A SEVERE THUNDERSTORM WARNING EFFECTIVE UNTIL 715 PM CST FOR THE FOLLOWING COUNTIES IN OKLAHOMA... EASTERN PAYNE AND EASTERN PAWNEE.

AT 630 PM CST RADAR INDICATED A SEVERE THUNDERSTORM 5 MILES SOUTH-SOUTH WEST OF CUSHING MOVING TOWARD THE NORTHEAST AT 45 MILES AN HOUR.

IF THE STORM CONTINUES ITS PRESENT COURSE IT WILL PASS OVER CUSHING WITHIN THE NEXT 10 MINUTES. THIS STORM LIKELY HAS HIGH WINDS AND LARGE HAIL.

OKCSVROKC :OKC:WOUSØØ KOKC Ø20100 OKCSVROKC ZZZZZ[[] BULLETIN - IMMEDIATE BROADCAST REQUESTED SEVERE THUNDERSTORM WARNING NATIONAL WEATHER SERVICE OKLAHOMA CITY OK [550PM CST WED DED 1 1982 EXPIRES 630.PM CST

COUNTIES AFFECTED OK LINCOLN

THE NATIONAL WEATHER SERVICE HAS ISSUED A SEVERE THUNDERSTORM WARNING EFFECTIVE UNTIL 630 PM CST FOR THE FOLLOWING COUNTIES IN OKLAHOMA... LINCOLN

AT 550 PM CSI RADAR INDICATED A SEVERE THUNDERSTORM NEAR HARRAH MOVING TOWARD THE NORTH-NORTHEAST AT 45 MILES AN HOUR. HARRAH POLICE REPORTED HIGH WINDS BLEW A PATROL CAR OFF THE ROAD. THIS STORM WILL MOVE ACROSS THE CARNEY CHANDLER AREA.

1 added - Port - Dan -

DEC 1 5 55 PM "

OKCSVROKC :LIT,FTW,NEW,OKC:WOUS00 KOKC 240800 OKCSVROKC ZZZZZ[[] BULLETIN - IMMEDIATE BROADCAST REQUESTED SEVERE TEUNDERSTORM WARNING NATIONAL WEATHER SERVICE OKLAHOMA CITY OK 143 AM CST FRI DEC 24 1982 EXPIRES 240 AM CST

COUNTIES AFFECTED OK PUSEMATAHA

THE NATIONAL WEATHER SERVICE HAS ISSUED A SEVERE THUNDERSTORM WARNING EFFECTIVE UNTIL 240 AM CST FOR THE FOLLOWING COUNTIES IN OKLAHOMA... NORTHERN PUSHMATAHA

AT 142 AM CST RADAR INDICATED A SEVERE THUNDERSTORM 15 MILES SOUTHWEST OF CLAYTON OK MOVING TOWARDS THE NORTHEAST AT 35 MPE.