72777

KC 112050

BULLET IN
SE VERE THUNDER STORM WAT CH NUMBER 289
NATIONAL WEATHER SERVICE KANSAS CITY MO
4 50 PM EDT SUN JUL 11 1976

A... THE NATIONAL SEVERE STORMS FORECAST CENTER SAYS THERE IS A POSSIBILITY OF SEVERE THUNDERSTORMS WITH LARGE HAIL AND DAMAGING WINDS FOR

PORTIONS OF SOUTHEAST OHIO
MOST OF NORTHERN WEST VIRGINIA
MOST OF NORTHERN VIRGINIA
EXTREME SOUTHWEST PENNSYLVANIA
A LARGE PORTION OF MARYLAND
WASHINGTON DC

FROM 6 PM EDT UNTIL 11 PM EDT THIS EVENING

THE WATCH AREA IS ALONG AND 50 STATUTE MILES EITHER SIDE OF A LINE FROM 10 MILES SOUTHWEST OF ZANESVILLE OHIO TO 30 MILES SOUTH OF SALISBURY MARYLAND

REMEMBER.. A SEVERE THUNDERSTORM WATCH MEANS CONDITIONS ARE AVORABLE FOR SEVERE THUNDERSTORMS IN AND CLOSE TO THE TCH AREA... PERSONS IN THESE AREAS SHOULD BE ON THE LOOKOUT FOR THREATENING WEATHER CONDITIONS AND LISTEN FOR LATER STATEMENTS AND POSSIBLE WARNINGS.

C... A FEW SVR TSTMS WITH HAIL SFC AND ALF TO 2 IN. EXTRM TURBC AND SFC WND GUSTS TO 70 KT. A FEW CBS WITH MAX TOPS TO 550. MEAN WIND VECTOR 29040.

D... TSTMS ACRS PA AND WV FCST TO CONT SEWD INTO WW.

E...OTR TSTMS ... CONT WW NRS 287 AND 288.

.. WILSON ..

MKC MM 15 19 18 MMR 20 KWKC 15 19 18 S CZ C MB C3 19 NN NN 11 A

JUL 12 19 20 '76
DERT OF COMMERCE
WEATHER DUREAU

22222

MKC 12 19 19

BULLETIN
SEVERE THUNDERSTORM WATCH NUMBER 290
NATIONAL WEATHER SERVICE KANSAS CITY MO
3 10 PM EDT MON JUL 12 1976

A.. THE NATIONAL SEVERE STORMS FORECAST CENTER SAYS THERE IS A POSSIBILITY OF SEVERE THUNDERSTORMS WITH LARGE HAIL AND DAMAGING WINDS FOR

EXTREME SOUTH CENTRAL AND SOUTHEAST VIRGINIA
INCLUDING THE SOUTH CHESAPEAKE BAY
CENTRAL AND MOST OF EASTERN NORTH CAROLINA
FFROM 3-30 PM EDT UNTIL 9-00 PM EDT THIS MONDAY

AFTER NOON AND EVENING..

THE WATCH AREA IS ALONG AND 70 STATUTE MILES EITHER SIDE OF A LINE FROM 40 STATUTE MILES SOUTH OF WINSTON- SALEM NC TO 30

STATUTE MILES EAST OF ELIZABETH CITY NC.

REMEMBER. A SEVERE THUNDERSTORM WATCH MEANS CONDITIONS ARE FAVORABLE FOR SEVERE THUNDERSTORMS IN AND CLOSE TO THE WATCH AREA. PERSONS IN THESE AREAS SHOULD BE ON THE LOOKOUT FOR THREATENING WEATHER CONDITIONS AND LISTEN FOR LATER STATEMENTS AND POSSIBLE WARNINGS.

C... A FEW SVR TSTMS WITH HAIL SFC AND ALF TO 1 1/2 IN. EXTRM TURBC AND SFC WND GUSTS TO 70 KT. A FEW CBS WITH MAX TOPS TO 540. MEAN WIND VECTOR 29040.

D. . . INCRG TSTM ACTIVTY XPCD IN UNSTBL AMS TO RT OF UPR JTSTRM.

.. WIL SO N. .

5 52 PM CDT MON JUL 12 1976 NATIONAL WEATHER SERVICE KANSAS CITY MO TORNADO WATCH NUMBER 291 BULLETIN - IMMEDIATE BROAD CAST REQUESTED

5 52 PM CDI MON JUL 12 1976

A.. THE NATIONAL SEVERE STORMS FORECAST CENTER SAYS THERE IS A 76 POSSIBILITY OF TORNADOES AND SEVERE THUNDERSTORMS WITH LARGE HAIL AND DAMAGING WINDS FOR

A LARGE PORTION OF WESTERN AND CENTRAL WORTH DAKOTA AND PORTIONS OF WESTERN AND CENTRAL SOUTH DAKOTA

FROM 6 PM CDI UNTIL MIDNIGHT THIS MONDAY EVENING.

LINE FROM 30 MILES NORTH OF MINOT NORTH DAKOTA TO 20 MILES SOUTHWEST OF PHILIP SOUTH DAKOTA. THE WATCH AREA IS ALONG AND 70 STATUTE MILES EITHER SIDE OF

FOR LATER STATEMENTS AND POSSIBLE WARNINGS. LOOKOUT FOR THREATENING WEATHER CONDITIONS AND LISTEN WATCH AREA... PERSONS IN THESE AREAS SHOULD BE ON THE TORNADOES AND SEVERE THUMBERSTORMS IN AND CLOSE TO THE REMEMBER. . A TORNADO WATCH MEANS CONDITIONS ARE FAVORABLE FOR

C .. TORNADOES AND A FEW SUR ISTMS WITH HAIL EXTRM TURBC AND SFC WND GUSTS TO 65 KT. MEAN WIND VECTOR 24030. SFC AND ALF TO TWO SCID OBS WITH MAX

D...LN OF TSTMS DVLPG WRN PIN OF WATCH EXPCD TO MOV EWD AT ABT 25 KT AS CELLS MOV ENEWD.

.. DAVID.

ATTERN. M EDGE OF MW AS CD FNT MVS

A FEW CBS WITH MAX TOPS D ALF TO 2 IN. EXTRM

S AND LISTEN J BE ON THE AD CLOSE TO THE " MEANS CONDITIONS ARE

DULUTH MINNESOTA TO 60 MILES O STATUTE MILES EITHER SIDE OF A

THIS THESDAY EVENING.

.KE . LEN PART OF LAKE SUPERIOR _HMESL MISCONSIN "ION OF EASTERN AND SOUTHERN MINNESOTA

J MINDE LOB TY OF SEVERE THUNDERSTORMS WITH LARGE HAIL NATIONAL SEVERE STORMS FORECAST CENTER SAYS THERE IS A

> TIONAL WEATHER SERVICE KANSAS CITY MO SEVERE THUNDERSTORM WATCH NUMBER 292 BULLETIN WK C 125522

> > 22222

WC MM 125522 MIN R K WK C 125522 SC ZC MBC282 VIT

86. Ha 88 G 81 700

ZCZC WWUS RWRD 122249 AXIS 30 N MOT-20 SW PHP 70 EITHER SIDE VAL ID 122300-130500Z TORNADO WATCH BULLETIN NR 291 WIBIS 22222 Jul 12 22 52.976 TOF COMMERCE

ZC ZC WWUS RWRD 132251 MK C

Jul 13 22 54.76

DEPT OF COMMERCE

2222

SVR TSTM WATCH BULLETIN NR 292 WIBIS

VALID CURRENT-148488Z

AXIS 60 SW MSP-80 NE DLH ... 60 EITHER SIDE

NNNN

5

•

NNNN ZCZC WWUS RWRD 142034 + KCYM7

SUR TSTM WATCH BULLETIN NR 293 WIBIS VALID 142130Z-150300Z
AXIS 30 SE JOT-40 SE OSC..70 EITHER SIDE SELS

ZZZZ

ZC ZC WBC 795 WWUS9 KMK C 142046 MK C WW 142046

ZZZZZ

MK C 142046

BULLETIN
SEVERE THUNDERSTORM WATCH NUMBER 293
NATIONAL WEATHER SERVICE KANSAS CITY MO
3 46 PM CDT WED JUL 14 1976

A...THE NATIONAL SEVERE STORMS FORECAST CENTER SAYS THERE IS A POSSIBILITY OF SEVERE THUNDERSTORMS WITH LARGE HAIL AND DAMAGING WINDS FOR

.. NORTHEAST ILLINOIS ..

.. PORTIOSN OF NORTHERN INDIANA ..

.. A LARGE PORTION OF LOWER MICHIGAN ..

.. WESTERN LAKE HURON..

.. SOUTHERN LAKE MICHIGAN ..

FROM 4 30 PM CDT UNTIL 10 PM CDT THIS WEDNESDAY AFTERNOON AND EVENING.

THE WATCH AREA IS ALONG AND 70 STATUTE MILES EITHER SIDE OF A LINE FROM 30 STATUTE MILES SOUTHEAST OF JOLIET ILLINOIS TO 40 STATUTE MILES SOUTHEAST OF OSCODA MICHIGAN.

REMEMBER..A SEVERE THUNDERSTORM WATCH MEANS CONDITIONS ARE FAVORABLE FOR SEVERE THUNDERSTORMS IN AND CLOSE TO THE WATCH AREA...PERSONS IN THESE AREAS SHOULD BE ON THE LOOK OUT FOR THREATENING WEATHER CONDITIONS AND LISTEN FOR LATER STATEMENTS AND POSSIBLE WARNING.

C...A FEW SVR TSTMS WITH HAIL SFC AND ALF TO 11/2 IN. EXTRM TURBC AND SFC WND GUSTS TO 65 KT. A FEW CBS WITH MAX TOPS TO 570. MEAN WIND VECTOR 27530.

D...INCRSG TSTM DVLPMNT EXPCD AHD CDFNT IN MOIST UNSTBL AMS.

..WILSON ...

JUL 15 0 13 PM . 76

ZZZZZ

MKC 1523 07

BULLET IN
SEVERE THUNDERSTORM WATCH CANCELLATION
SEVERE THUNDERSTORM WATCH CANCELLATION
NAT IONAL WEATHER SERVICE KANSAS CITY MO
NAT IONAL WEATHER SERVICE KANSAS CITY MO
6 07 PM CDT THU JUL 15 1976

THE NATIONAL SEVERE STORMS FORECAST CENTER HAS CANCELLED SEVERE THUNDERSTORM WATCH NR 294 ISSUED AT 2 03 PM CDT FOR

A LARGE PORTION OF KANSAS AND A PORTION OF NORTHERN OKLAHOMA

. . MAGOR . .

NNNN

TO 550. MEAN WIND VECTOR 28015.

D... LN TSTMS EXPCD TO INTSFY MOVE SEWD AS CELLS MOV EWD.

.. DAV ID ..

NNNN ZCZC WWUS RWRA 152 154 † KCYM7 ZZZZZ

SVR TSTM WATCH BULLETIN NR 295 WIB IS

VAL ID 1522 00-160300Z

58 .76

41

AXIS 20 NW CVG-30 N MGW.... 70 EITHER SIDE ROE DOES NOT INCLUDE INDIANA.

AND DAMAGING WINDS FOR

SOUTHERN AND CENTRAL OHIO
A SMALL PORTION OF NORTH CENTRAL AND NORTHEAST KENTUCKY
PORTIONS OF NORTHERN WEST VIRGINIA
AND A PORTION OF SOUTHWEST PENNSYLVANIA.

FROM 6 PM EDT UNTIL 11 PM EDT THIS WEDNESDAY EVENING.

THE WATCH AREA IS ALONG AND 70 STATUTE MILES EITHER SIDE OF A LINE FROM 20 STATUTE MILES NORTHWEST OF COVINGTON KENTUCKY TO 30 STATUTE MILES NORTH OF MORGANTOWN WEST VIRGINIA.

REMEMBER. A SEVERE THUNDERSTORM WATCH MEANS CONDITIONS ARE FAVORABLE FOR SEVERE THUNDERSTORMS IN AND CLOSE TO THE WATCH AREA. . PERSONS IN THESE AREAS SHOULD BE ON THE LOOKOUT FOR THREATENING WEATHER CONDITIONS AND LISTEN FOR LATER STATEMENTS AND POSSIBLE WARNINGS.

C... A FEW SVR TSTMS WITH HAIL SFC AND ALF TO 11/2 IN. EXTRM TURBC AND SFC WND GUSTS TO 65 KT. A FEW CBS WITH MAX TOPS TO 560. MEAN WIND VECTOR 27035.

D... INSTBY LN CRNTLY FM ERN IN INTO N CNTRL KY MOVG RAPIDLY EWD WITH STG ACTIVITY EXPCD TO CONT INVOF OF INTERSECTION OF INSTBY LN WITH E-W CNVRGC ZONE ACRS SRN OH INTO WRN PA.

.. MAGOR. .

ALA ZCZC WBC472 WW US9 KM KC 172 022 MKC WW 172022

JUL 17 3 27 PM . 76

ZZZZZ

MKC 172 022

BULLETIN SEVERE THUNDERSTORM WATCH NUMBER 296 NAT IO NAL WEATHER SERVICE KAFSAS CITY MO 3 22 PM COT SAT JUL 17 1976

A... THE NATIONAL SEVERE STORMS FORECAST CENTER SAYS THERE IS A POSSIBILITY OF SEVERE THUNDERSTORMS WITH LARGE HAIL

A LARGE PORTION OF KANSAS

FROM 3 30 PM CDT UNTIL 9 PM CDT THIS SATURDAY AFTER NOON AND EVENING.

THE WATCH AREA IS ALONG AND 70 STATUTE MILES EITHER SIDE OF A LINE FROM 50 MILES WEST NORTHWEST OF GARDEN CITY KANSAS TO TOPEKA

REMEMBER. . A SEVERE THUNDERSTORM WATCH MEANS CONDITIONS ARE FAVOR ABLE FOR SEVERE THUNDERSTORMS IN AND CLOSE TO THE WAT CH AREA. .. PERSONS IN THESE AREAS SHOULD BE ON THE LOOKOUT FOR THREATENING WEATHER CONDITIONS AND LISTEN FOR LATER STATEMENTS AND POSSIBLE WARNINGS.

C .. . A FEW SUR TSTMS WITH HAIL SFC AND ALF TO TWO IN. EXTRM TURBC AND SEC WND GUSTS TO 70 KT. TO 55 %. MEAN WIND VECTOR 32525. A FEW CBS WITH MAX TOPS

D. . . TSTMS EXPCD TO CONT TO DVLP AND INTSFY IN UNSTABLE AIRMASS . . DAVID

NNN

JUL 19 22 13'76

ZCZC WUS RVRD 192209 MKC

H

ZZZZZ

SVR TSTM WATCH BLTN NR 297 WIBIS
VALID CURRENT-200400Z
AXIS 50W BJI-60NE IVD...70 EITHER SIDE

SELS MKC 2210Z RK

NNNN

REMEMBER.. A SEVERE THUNDERSTORMS IN AND CLOSE TO THE FAVORABLE FOR SEVERE THUNDERSTORMS IN AND CLOSE TO THE WATCH AREA... PERSONS IN THESE AREAS SHOULD BE ON THE LOOKOUT FOR THREATENING WEATHER CONDITIONS AND LISTEN FOR LATER STATEMENTS AND POSSIBLE WARNINGS.

KONTLES WATERST OF TROPOSOD FICHDRAL

C...A FEW SVR TSTMS WITH HAIL SFC AND ALF TO 2 IN. EXTRM TURBC AND SFC WND GUSTS TO 65 KT. A FEW CBS WITH MAX TOPS TO 550. MEAN WIND VECTOR 25035.

D...TSTMS ACRS NRN MN CONT STG MOVG EWD AND SEWD ABT 20 KTS. ACTVTY EXPCD TO INCR OVR WRN AND SRN PTNS MN NXT FEW HRS WHICY MAY RQR WW. ZCZC WWUS RWRD 202046 †MKC

ZZZZZ

SVR TSTM WATCH BULLETIN NR 298 WIBIS

VAL ID 202 13 0Z-2 10300Z

AXIS DSM-30 N CHI.... 70 EITHER SIDE

9 00 PM CDT TUE JUL 20 1976

THE NATIONAL SEVERE STORMS FORECAST CENTER HAS CANCELLED SEVERE THUNDERSTORM WATCH NR 298 ISSUED AT 3 50

JUL 21 3 50 9H 976

PORTIONS OF CENTRAL AND EASTERN IOWA PORTIONS OF NORTHERN ILLINOIS AND THE EXTREME SOUTHERN PORTION OF WISCONSIN

.. GALWAY...

CELLS MOVE EWD ABT 25 KI.

.. SCHIRN-WEISS ..

T

ZCZ C WUS RWRD 231925 + KCYM 7

ZZZZZ

SVR TSTW VATCH BULLETIN NR 299 VIBIS

VALID 232000-240200Z

AKIS 40 W DRQ-30 N MBS...70 EITHER SIDE

NNON PERSONAL BUT BUTCHEN KAN CHARTAL LANDER OF CHART

EVENING.

THE WATCH AREA IS ALONG AND 70 STATUTE MILES EITHER SIDE OF A LINE FROM 30 STATUTE MILES NORTH OF SAGINAW MICHIGAN TO 40 STATUTE MILES WEST OF DUBUQUE IOVA.

REMEMBER...A SEVERE THUNDERSTORM WATCH MEANS CONDITIONS ARE FAVORABLE FOR SEVERE THUNDERSTORMS IN AND CLOSE TO THE WATCH AREA...PERSONS IN THESE AREAS SHOULD BE ON THE LOOKOUT FOR THREATENING WEATHER CONDITIONS AND LISTEN FOR LATER STATEMENTS AND POSSIBLE WARNINGS.

C...A FEW SVR TSTMS WITH HAIL SFC AND ALF TO 2 IN. EXTRM TURBC AND SFC WND GUSTS TO 65 KT. A FEW CBS WITH MAX TOPS TO 55 Q. MEAN WIND VECTOR 28030.

D...TSTMS FCST TO DVLP ALMS CDFNT AND MOV SEVD 30 KT INTO UNSTBL AMS.

ZCZC WUS RWRD 252006 MKC

44

ZZZZZ

JUL 25 20 08:76

TOR NADO WATCH BLIN NR 300 WIBIS DEPT OF COMMERCE WEATHER BUREAU AXIS 20S ABR-30NW BJI...70 EITHER SIDE

SELS MKC 2007Z RK

NNNN

FROM 4 PM CDT UNTIL 10 PM CDT THIS SUNDAY AFTERNOON AND

THE WATCH AREA IS ALONG AND 70 STATUTE MILES EITHER SIDE OF A LINE FROM 20 STATUTE MILES SOUTH OF ABERDEEN SOUTH DAKOTA TO 30 STATUTE MILES NORTHWEST OF BEMIDJI MINNESOTA.

REMEMBER..A TORNADO VATCH MEANS CONDITIONS ARE FAVORABLE FOR TOR NADOES AND SEVERE THUNDERSTORMS IN AND CLOSE TO THE WATCH AREA...PERSONS IN THESE AREAS SHOULD BE ON THE LOOKOUT FOR THREATENING VEATHER CONDITIONS AND LISTEN FOR LATER STATEMENTS AND POSSIBLE VARNINGS.

C...TOR NADOES AND A FEW SVR TSTMS WITH HAIL SFC AND ALF TO 11/2 IN. EXTRM TURBC AND SFC WND GUSTS TO 65 KT. SCTD CBS WITH MAX TOPS TO 520. MEAN WIND VECTOR 24030.

D... INSTBY LN CRNTLY EXTNOG FM VCNTY GFK 30 E JMS TO NCNTRL SD EX PCD TO CONT MOVE END 20-25K AND INTSFY BY 2100Z.

.. MAGOR ..

NNNNZCZC WFUS RWRD 2522 17 † KCYM7

22222

TOR NADO WATCH BULLETIN NR 301 WIBIS

VALID 2523 00-2 604002

AXIS 30 WSW STG-30 ENE ELO ... 60 EITHER SIDE RDW SELS

WESTERN FURLIUM OF L....

FROM 6 PM CDT UNTIL 11 PM CDT THIS SUNDAY EVENING.

THE WATCH AREA IS ALONG AND 60 STATUTE MILES EITHER SIDE OF A LINE FROM 30 STATUTE MILES WEST SOUTHWEST OF ST. CLOUD MINNESOTA TO 30 STATUTE MILES EAST NORTHEAST OF ELY MINNESOTA.

REMEMBER.. A TORNADO WATCH MEANS CONDITIONS ARE FAVORABLE FOR TORNADOES AND SEVERE THUNDERSTORMS IN AND CLOSE TO THE WATCH AREA...PERSONS IN THESE AREAS SHOULD BE ON THE LOOKOUT FOR THREATENING WEATHER CONDITIONS AND LISTEN FOR LATER STATEMENTS AND POSSIBLE WARNINGS.

C.. TORNADOES AND A FEW SVR TSTMS WITH HAIL SFC AND ALF TO 2 IN. EXTRM TURBC AND SFC WND GUSSOM 65 KT. SCTD CBS WITH MAX TOPS TO 550. MEAN WIND VECTOR 27030.

D... N TSTMS DVLPG RPDLY ACRS CNTRL MN WILL MOV EWD 20 KT.

NNNNQ ZCZC WWUS RWRD 282129 TM KC

ZZZZZ

TORNADO WATCH BULLETIN NR 302 WIBIS

VALID...282200Z-290300Z

AXIS...10 S BMI-20 S FDY...70 EITHER SIDE

NAT IO NAL WEATHER SERVICE KANSAS CITT IN 8 42 PM CDT. WED JUL 28 1976

THE NATIONAL SEVERE STORMS FORECAST CENTER HAS CANCELLED TORNADO WATCH NR 302 ISSUED AT 4 33 PM CDT FOR

PORTIONS OF EASTERN ILLINOIS NORTHERN AND CENTRAL INDIANA AND PORTIONS OF WESTERN OHIO.

.. WILSON ..

LINE FROM 10 STATUTE MILES SOUTH OF BLOOMINGTON ILLINOIS TO 20 STATUTE MILES SOUTH OF FINDLAY OHIO.

REMEMBER.. A TORNADO WATCH MEANS CONDITIONS ARE FAVORABLE FOR TORNADOES AND SEVERE THUNDERSTORMS IN AND CLOSE TO THE WATCH AREA.. PERSONS IN THESE AREAS SHOULD BE ON THE LOOKOUT FOR THREATENING WEATHER CONDITIONS AND LISTEN FOR LATER STATEMENTS AND POSSIBLE WARNINGS.

C.. TORNADOES AND A FEW SVR TSTMS WITH HAIL SFC AND ALF TO 13/4
IN. EXTRM TURBC AND SFC WND GUSTS TO 70 KT. SCTD CBS WITH MAX
TOPS TO 540. MEAN WIND VECTOR 26025.

D... TSTMS EXPCD TO CONT DVLPG IN UNSTBL AMS INVOF WELL DEFINED LOW LVL BDRY FM E CNTRL IL INTO NW OH. ACTVTY EXPCO TO INTNSFY UNDER HIGH LVL SPEED SHEAR ZONE.

WWUS RWRD 3 01824 + KCYM7

ZZZZZ

SVR TSTM WATCH BULLETIN NR 303 WIBIS

VALID 301900-310100Z

AXIS 50 SSW OTG -70 NNE LNR... 70 EITHER SIDE SELS

AT ATAT AT

PORTION OF SOUTHERN MINNESOTA NORTHERN IOWA PORTION OF WESTERN AND SOUTHWEST WISCONSIN

FROM 2 PM CDT UNTIL 8 PM CDT THIS FRIDAY AFTERNOON AND EVENING.

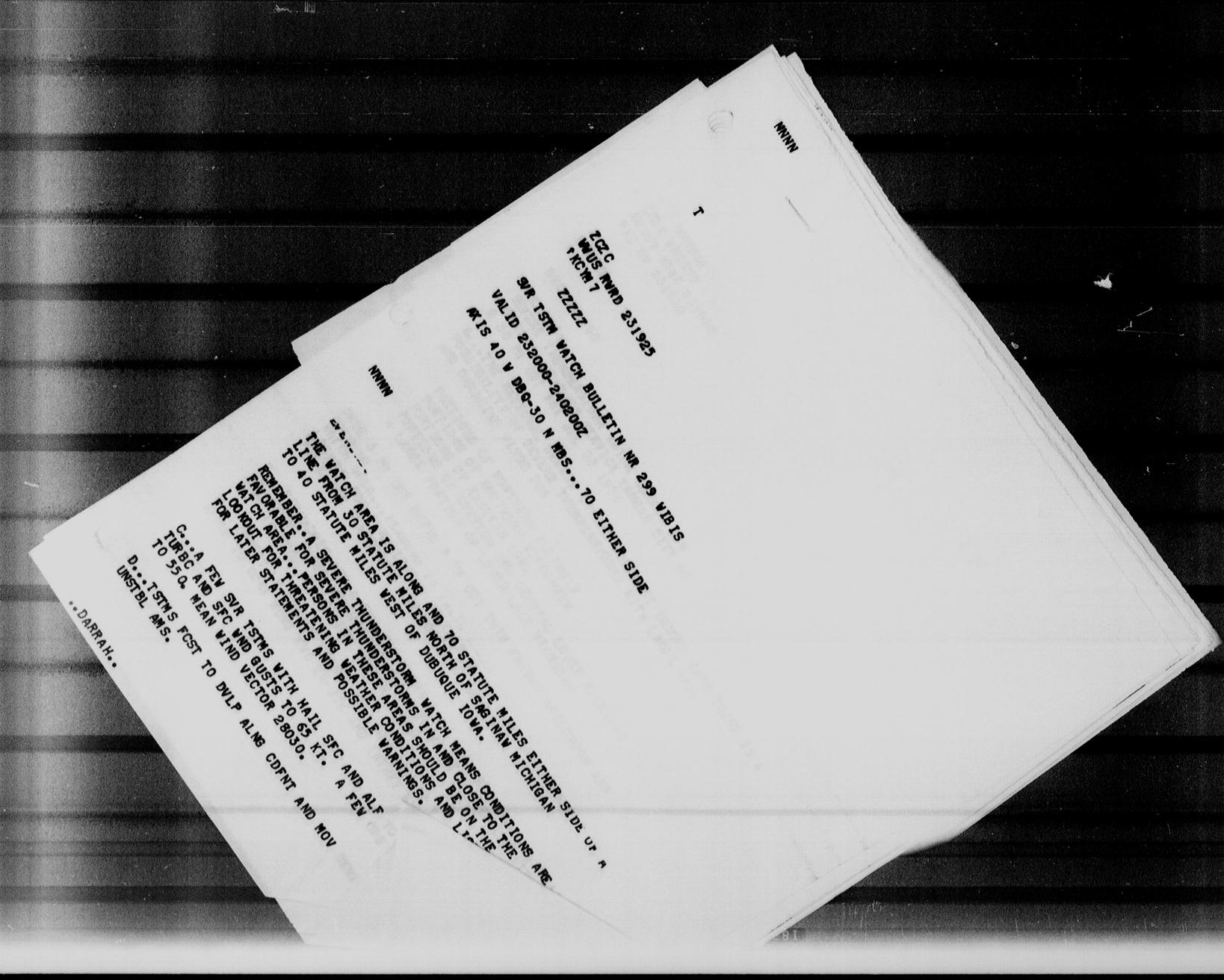
THE WATCH AREA IS ALONG AND 70 STATUTE MILES EITHER SIDE OF A LINE FROM 50 STATUTE MILES SOUTH SOUTHWEST OF WORTHINGTON MINNESOTA TO 70 STATUTE MILES NORTH NORTHEAST OF LONE ROCK WISCONSIN.

REMEMBER..A SEVERE THUNDERSTORM WATCH MEANS CONDITIONS ARE FAVORABLE FOR SEVERE THUNDERSTORMS IN AND CLOSE TO THE WATCH AREA...PERSONS IN THESE AREAS SHOULD BE ON THE LOOKOUT FOR THREATENING WEATHER CONDITIONS AND LISTEN FOR LATER STATEMENTS AND POSSIBLE WARNINGS.

C...A FEW SVR TSTMS WITH HAIL SFC AND ALF TO 21/2 IN. EXTRM TURBC AND SFC WND GUSTS TO 70 KT. A FEW CBS WITH MAX TOPS TO 550. MEAN WIND VECTOR 28030.

D...SQLN EXP CD TO DVLP AHD OF SWD MVG CD FNT AND MV SEWD IN VERY MOIST UNSTABLE AIRMASS AS WK SHT WV TRF ND SLOWLY INTENSIFIES AS IT MVS ESE.

.. HALES ..



+K CKW1 WWUS RWRD 301928 NANNZC ZC

2227

SAR TSTM WATCH BULLETIN UR 304 WIBIS

VALID CURRENT-310200Z

SEFS AXIS 30 NW GSO-60 SE CAE... 70 EITHER SIDE

RDW

THUNDERSTORM WATCH NR 304 ISSUED AT 3 38 NATIONAL SEVERE STORMS FORECAST CENTER HAS CANCELLED

CENTRAL AND EASTERN SOUTH CAROLINA AN I JORAN H HAND JARIN SO JE

A PEW CBS WITH MAX TOPS

'AFR EW M' L AIRMASS WITH APCH OF WK

NNNNZCZC WWUS RWRD 302049 †K CYM7

ZZZZZ

SVR TSTM WATCH BULLETIN NR 305 WIBIS

VALID CURRENT-310200Z

AXIS 70 NNE MBS-50 WSW EEW ... 70 EITHER SIDE RDW

EVENING.

THE WATCH AREA IS ALONG AND 70 STATUTE MILES EITHER SIDE OF A LINE FROM 70 MILES NORTH NORTHEAST OF SAGINAW MICHIGAN TO 50 WEST SOUTHWEST OF NEENAH WISCONSIN.

REMEMBER. A SEVERE THUNDERSTORM WATCH MEANS CONDITIONS ARE FAVORABLE FOR SEVERE THUNDERSTORMS IN AND CLOSE TO THE WATCH AREA. PERSONS IN THESE AREAS SHOULD BE ON THE LOOKOUT FOR THREATENING WEATHER CONDITIONS AND LISTEN FOR LATER STATEMENTS AND POSSIBLE WARNINGS.

C... A FEW SVR TSTMS WITH HAIL SFC AND ALF TO 11/2 IN. EXTRM TURBC AND SFC WND GUSTS TO 70 KT. A FEW CBS WITH MAX TOPS TO 550. MEAN WIND VECTOR 28030.

D... STG TSTMS EXPCD TO CONT MVG EWD THRU WATCH

.. HALES.

DETT - COMMERCE

HSV -

NNNN ZCZC WWUS RWRD Ø42244 TKC MY7

ZZZZZ

SVR TSTM WATCH BULLETIN NR 306 WIBIS
VALID 042300-050500Z
AXIS RWF-20 S ASX....70 EITHER SIDE

FAVORABLE FOR SEVERE THUNDERSTORMS IN AND CLOSE TO THE WATCH AREA... PERSONS IN THESE AREAS SHOULD BE ON THE LOOKOUT FOR THREATENING WEATHER CONDITIONS AND LISTEN FOR LATER STATEMENTS AND POSSIBLE WARNINGS.

C... A FEW SVR TSTMS WITH HAIL SFC AND ALF TO 13/4 IN. EXTRM TURBC AND SFC WND GUSTS TO 65 KT. A FEW CBS WITH MAX TOPS TO 500. MEAN WIND VECTOR 27025.

D...TSTMS WRN AND CNTRL MN EXPCD TO INTSFY NXT 2 HRS AND MOVEWD ABT 25 KTS.

.. GALWAY ...

M

WWUS RWRC 052029

ZZZZZ

SVR TSTM WATCH BULLETIN NR 307 WIBIS

VAL ID ... 052 100-060300 Z

AXIS .. MHK-20 SE MA8 ... 70 EITHER SIDE

"3"3 A MI OD

A... THE NATIONAL SEVERE STORMS FORECAST CENTER SAYS THERE IS A POSSIBILITY OF SEVERE THUNDERSTORMS WITH LARGE HAIL

A LARGE SECTION OF EASTERN KANSAS AN AREA OF NORTHWEST MISSOURI

FROM 4 00 PM CDT UNTIL 10 PM CDT THUS THURSDAY AFTER NOON AND

THE WATCH AREA IS ALONG AND 70 STATUTE MILES EITHER SIDE OF A MISSOURI.

REMEMBER.. A SEVERE THUNDERSTORM WATCH MEANS CONDITIONS ARE FAVOR ABLE FOR SEVERE THUNDERSTORMS IN AND CLOSE TO THE WATCH AREA.. PERSONS IN THESE AREAS SHOULD BE ON THE LOOKOUT FOR THREATENING WEATHER CONDITIONS AND LISTEN FOR LATER STATEMENTS AND POSSIBLE WARNINGS.

C... A FEW SVR TSTMS WITH HAIL SFC AND ALF TO 2 IN. EXTRM TURBC AND SFC WND GUSTS TO 65 KT. A FEW CBS WITH MAX TOPS TO 500. MEAN WIND VECTOR 26025.

D. . . WARM SLY FLO FM OK MVG INTO MOIST UNSTBL AMS OVR E KS WILL ENHANCE ISTM DVL PMT.

.. OSTBY. .

Aug 5 21 49 76

HELTON CUMMERCE

ZCZC WWUS RWRD 052145 tKCYM7

77.777

SVR TSTM WATCH BULLETIN NR 308 WIBIS

VALID \$52200Z - 060400Z

AXIS 20 N CNU -50 ESE LBO....60 EITHER SIDE

REPLACES WW 307

NNNN

NNNN

BE IN EFFECT AFTER 5 PM COT.

C... A FEW SVR TSTMS WITH HAIL SFC AND ALF TO 2 IN. EXTRM TURBC AND SFC WND GUSTS TO 65 KT. A FEW CBS WITH MAX TOPS TO 500. MEAN WIND VECTOR 26025.

D...LO LVL WARM AXIS INTERSECTING LO LVL MOIST AXIS OVR SERN KS. PRES CHGS INDC IMPL MOVG THRU SERN KS AND SWRN NOW HRS. TSTM ACTVTY INCRG IN ERN KS EXPCD TO CONT STG AS IT MOV SEWD INTO SWR

ZCZC WWUS RWRD 092232 MKC

A

77777

TORNADO WATCH BLTN NR 309 WIBIS Aug 9 12 36.76 VAL ID OUR TENT - 100400Z AXIS 20W DVL -40 SSE MHE ... 70 EITHER SIDE DEPT OF COMMERC SELS MKC WEATHER BUREA

2233Z RK

NNNN

TORNADO WATCH NUMBER 309 NATIONAL WEATHER SERVICE KANSAS CITY MO 5 43 PM CDT MON AUG 9 1976

A... THE NATIONAL SEVERE STORMS FORECAST CENTER SAYS THERE IS A POSSIBILITY OF TORNADOES AND SEVERE THUNDERSTORMS WITH LARGE HAIL

PORTIONS OF CENTRAL AND EASTERN NORTH DAKOTA PORTIONS OF CENTRAL AND EASTERN SOUTH DAKOTA

FROM NOW UNTIL 1100PM THIS MONDAY AFTERNOON AND

THE WATCH AREA IS ALONG AND 70 STATUTE MILES EITHER SIDE OF A LINE FROM 20 MILES WEST DIVELS LAKE NORTH DAKOTA TO 40 MILES SOUTH SOUTHEAST MITCHELL SOUTH DAKOTA.

REMEMBER . . A TORNADO WATCH MEANS CONDITIONS ARE FAVORABLE FOR TORNADORS AND SEVERE THUNDERSTORMS IN AND CLOSE TO THE WATCH AREA. . . PERSONS IN THESE AREAS SHOULD BE ON THE LOOKOUT FOR THREATENING WEATHER CONDITIONS AND LISTEN FOR LATER STATEMENTS AND POSSIBLE WARNINGS.

C ... TORNADOES AND A FEW SUR TSTMS WITH WAIL SEC AND ALF TO TWO IN. FXTRM TURBO AND SEC WND GUSTS TO 65 KT. SCTD CBS WITH MAX TOPS TO 550. MEAN WIND VECTOR 22525.

D ... SHRTWV IN JETSTRM MOVE EWD THRU CHTRL DAKOTAS EXPOD TO GENERATE SOLN EXTNOG FM N TO S MOVE THRU UNSTABLE AIR MASS AND NNNNZ CZ C WUS RWRD 102236 TKCYM 7

ZZZZZ

SVR TSTM WATCH BULLETIN NR 310 WIBIS

VALID CURRENT 110400Z

AXIS 70 SSW TOP - BRL ... 60 EITHER SIDE SELS RDW

AND DAMAGING WINDS FUR

PORTION OF EASTERN KANSAS PORTIONS OF NORTHERN AND WESTERN MISSOURI SMALL PORTION OF WEST CENTRAL ILLINOIS SMALL PORTION OF SOUTHEAST IOWA

FROM NOW UNTIL 11 PM CDT THIS TUESDAY EVENING.

THE WATCH AREA IS ALONG AND 60 STATUTE MILES EITHER SIDE OF A LINE FROM 70 STATUTE MILES SOUTH SOUTHWEST OF TOPEKA KANSAS TO BURLINGTON IOWA.

REMEMBER . . A SEVERE THUNDERSTORM WATCH MEANS CONDITIONS ARE FAVORABLE FOR SEVERE THUNDERSTORMS IN AND CLOSE TO THE WATCH AREA ... PERSONS IN THESE AREAS SHOULD BE ON THE LOOK OUT FOR THREATENING WEATHER CONDITIONS AND LISTEN FOR LATER STATEMENTS AND POSSIBLE WARNINGS

C .. . A FEW SVR TSTMS WITH HAIL SFC AND ALF TO 2 1/2 IN. EXTRM TURBC AND SFC WND GUSTS TO 65 KT. A FEW CBS WITH MAX TOPS TO 550 . MEAN WIND VECTOR 24025.

D...STG TSTMS CONTG TO DVLP ALG BNDRY FM NR 30 I TO MKC TO TOP. VERY HOT ... MOIST AIR SOUTH OF BNDRY WILL AID INSTABILITY.

AUG 11 19 40 '76

T↓↓A ZCZC WWUS RWRD 111935

77777

SVR TSTM WATCH BULLETIN NR 311 WIBIS

VALID 112000Z-120200Z

AXIS 50 SSE GRI-30 ENE ALO... 70 EITHER SIDE SELS

UNA CONTA DEITOPENAN AND

MOST OF IOWA A LARGE PORTION OF EASTERN NEBRASKA A PORTION OF NORTHEAST KANSAS EXTREME NORTHWEST MISSOURI

FROM 3 00 PM CDT UNTIL 9 00 PM CDT THIS WEDNESDAY AFTERNTON AND EVENING.

THE WATCH AREA US ALONG AND 70 STATUTE MILES EITHER SIDE OF A LINE FROM 50 MILES SOUTH SOUTHEAST OF GRAND ISLAND NEBRASKA TO 30 MILES EAST FONDGONLOO IOWA.

REMEMBER..A SEVERE THUNDERSTORM WATCH MEANS CONDITIONS ARE FAVORABLE FOR SEVERE THUNDERSTORMS IN AND CLOSE TO THE WATCH AREA...PERSONS IN THESE AREAS SHOULD BE ON THE LOOKOUT FOR THREATENING WEATHER CONDITIONS AND LISTEN FOR LATER STATEMENTS AND POSSIBLE WARNINGS.

C...A FEW SVR ISTMS WITH HAIL SFC AND ALF TO 2 IN. EXTRM TURBC AND SFC WND GUSTS TO 70 KT. A FEW CBS WITH MAX TOPS TO 600. MEAN WIND VECTOR 25035.

D...TSTMS EXPCD TO INTENSIFY IN CONVERGENT ZONE ACRS SE NEB AND IA AND MOVE EWD.

E...OTR TSTMS ADDITIONAL WW MAY BE RQD FOR ERN KS... SRN IA AND NRN MO.

..OSTBY ..

MT ZC ZC WWUS RWRD 1 12001 TK CY M7

SZZZZZ

SVR TSTM WATCH BULLETIN NR 312 WIBIS

VALID 1 12030-1 20 2007

AXIS 25 NW ICT-IRK ... 70 EITHER SIDE SELS RL

THE WATCH AREA IS ALONG AND 70 STATUTE MILES EITHER SIDE OF A LINE FROM 25 MILES NORTHWEST OF WICHITA KANSAS TO KIRKSVILLE MISSOURI. REMEMBER. A SEVERE THUNDERSTORM WATCH MEANS CONDITIONS ARE FAVORABLE FOR SEVERE THUNDERSTORMS IN AND CLOSE TO THE WATCH AREA. PERSONS IN THESE AREAS SHOULD BE ON THE LOOKOUT FOR THREATENING WEATHER CONDITIONS AND LISTEN FOR LATER STATEMENTS AND POSSIBLE WARNINGS.

C.. A FEW SVR TSTMS WITH HAIL SFC AND ALF TO 2 IN EXTRM TURBC AND SFC WND GUSTS TO 70 KT. A FEW CBS WITH MAX TOPS TO 600. MEAN WIND VECTOR 25035.

D... TSTMS DVLPG OVR AREA OF FVRBL LO LVL MOIST CONVG.

... O STB Y ..

ZZZZZ

SYR TSTM WATCH BULLETIN NR 313 WIBIS

VALID CURRENT - 1206007

AXIS 60 ENE IWD -20 SSW MKT ... 60 EITHER SIDE SELS RDW

BULLETIN
SEVERE THUNDERSTORM WATCH NUMBER 313
NATIONAL WEATHER SERVICE KANSAS CITY MO
7 52 PM CDT WED AUG 11 1976

A...THE NATIONAL SEERE STORMS FORECAST CENTER SAYS THERE IS A POSSIBILITY OF SEVERE THUNDERSTORMS WITH LARGE HAIL AND DAMAGING WINDS FOR

... PORTIONS OF SOUTHEAST AND EAST CENTRAL MINNESOTA...

... PORTIONS OF WEST CENTRAL AND NORTHERN WISCONSIN ...

... A PORTION OF WESTERN UPPER MICHIGAN ...

... AND A SMALL PORTION OF SOUTHE-N LAKE SUPERIOR ...

FROM NOW UNTIL 1 AM CDT THIS WEDNESDAY EVENING AND EARLY THURSDAY MORNING.

THE WATCH AREA IS ALONG AND 60 STATUTE MILES EITHER SIDE OF A LINE FROM 60 MILES EAST NORTHEAST OF IRONWOOD MICHIGAN TO 20 MILES SOUTH SOUTHWEST OF MANKATO MINNESOTA.

REMEMBER..A SEVERE THUNDERSTORM WATCH MEANS CONDITIONS ARE FAVORABLE FOR SEVERE THUNDERSTORMS IN AND CLOSE TO THE WATCH AREA...PERSONS IN THESE AREAS SHOULD BE ON THE LOOK OUT FOR THREATENING WEATHER CONDITIONS AND LISTEN FOR LATER STATEMENTS AND POSSIBLE WARNINGS.

C...A FEW SVR TSTMS WITH HAIL SFC AND ALF TO 2 IN. EXTRM TURBC AND SFC WND GUSTS TO 65 KT. A FEW CBS WITH MAX TOPS TO 500. MEAN WIND VECTOR 27035.

D...LN TSTMS OVR ERN MN AND NWRN WI EXPCD TO MOV EWD THRU WW -AT 25 TO 35 KT.

E...OTR TSTMS ... WW NR 311 AND WW 312 NOT EXPCD TO BE XTNDD. ACTVTY MAY CONT NR SVR LMTS NEXT FEW HRS IN ERN KS NRN MO SERN IA AND NRN IL.

NNNN ZCZC WWUS RWRD 142009 MM KC

Aug 14 (1) 11.76

LA

ZZZZZ

SVR TSTM WATCH BLTN NR 314 WIBIS VALID 142100-150300Z AXIS 60WSW JOP-POF...60 EITHER SIDE

SELS MKC 2009Z RK

NNNN

BARL I EVENTIVE

THE WATCH AREA IS ALONG AND 60 STATUTE MILES EITHER SIDE OF A LINE FROM 60 MILES WEST SOUTHWEST OF JOPLIN MISSOURI TO POPLAR BLUFF MISSOURI.

REMEMBER..A SEVERE THUNDERSTORM WATCH MEANS CONDITIONS ARE FAVORABLE FOR SEVERE THUNDERSTORMS IN AND CLOSE TO THE WATCH AREA...PERSONS IN THESE AREAS SHOULD BE ON THE LOOKOUT FOR THREATENING WEATHER CONDITIONS AND LISTEN FOR LATER STATEMENTS AND POSSIBLE WARNINGS.

C...A FEW SVR TSTMS WITH HAIL SFC AND ALF TO 2 1/2 IN. EXTRM TURBC AND SFC WND GUSTS TO 70 KT. A FEW CBS WITH MAX TOPS TO 600. MEAN WIND VECTOR 26025.

D... SMALL SHRTWV IN JETSTRM CRNTLY MOVE EWD THRU NCNTRL OK IS ACTIVE TSTM ACTIVE IN OLD CHUCC ZONE NERN OK TO SCHTRL MO WITH TSTM ACTIVE EXPCD TO RAPPULY INTSFY.

.. MAGOR ..

ZCZC WUS RWRA 142019 COR

A

Aug 14 3 28 PH 76

ZZZZZ

CORRECTION ...

SVR TSTSM WATCH BLTN NR 315 WIBIS VAL ID 142100-150300Z AX IS 20S POF-40ESE EVV ... 70 EITHER SIDE

SELS MKC 2028Z RK

ART A TO THE LARA EARLY EVENING.

THE WATCH AREA IS ALONG AND 70 STATUTE MILES EITHER SIDE OF A LINE FROM 20 MILES SOUTH OF POPLAR BLUFF MISSOURI TO 40 MILES

REMEMBER .. A SEVERE THUNDERSTORM WATCH MEANS CONDITIONS ARE FAVORABLE FOR SEVERE THUNDERSTORMS IN AND CLOSE TO THE WATCH AREA... PERSONS IN THESE AREAS SHOULD BE ON THE LOOKOUT FOR THREATENING WEATHER CONDITIONS AND LISTEN FOR LATER STATEMENTS AND POSSIBLE WARNINGS.

C ... A FEW SVR TSTMS WITH HAIL SFC AND ALF TO 2 1/2 IN. EXTRM TURBC AND SFC WND GUSTS TO 70 KT. A FEW CBS WITH MAX TOPS

D... SWLY FLOW OF VY WRM MOIST AIR OVR AR IS CNVGG INTO OH VLY WITH TSTM ACTIVTY EXPCD TO INTSFY DURG THE NEXT TWO HRS AND MOV

.. MAGOR ..

Aug 15 17 42.76

Z CZ C WWUS RWRA 151740 MKC

TIA

77777

SVR TSTM WATCH BLIN NR 316 WIBIS VALID 151800-160000Z AXIS ILG-20 W RDU... 70 EITHER SIDE

SELS MKC 174 17 RK

A PORTION OF NORTHERN NORTH CAROLINA
PORTIONS OF CENTRAL AND EASTERN VIRGINIA
CENTRAL AND EASTERN MARYLAND
DELAWARE
THE DISTRICT OF COLUMBIA
A SMALL PORTION OF SOUTH CENTRAL PENNSYLVANIA
A SMALL PORTION OF SOUTHERN NEW JERSEY

FROM 2 PM EDT UNTIL 8 PM EDT THIS SUNDAY AFTER NOON AND EARLY EVENING.

THE WATCH AREA IS ALONG AND 70 STATUTE MILES EITHER SIDE OF A LINE FROM WILMINGTON DELAWARE TO 20 MILES SOUTHWEST OF RALEIGH NORTH CAROLINA.

REMEMBER.. A SEVERE THUNDERSTORM WATCH MEANS CONDITIONS ARE FAVORABLE FOR SEVERE THUNDERSTORMS IN AND CLOSE TO THE WATCH AREA.. PERSONS IN THESE AREAS SHOULD BE ON THE LOOKOUT FOR THREATENING WEATHER CONDITIONS AND LISTEN FOR LATER STATEMENTS AND POSSIBLE WARNINGS.

C... A FEW SVR TSTMS WITH HAIL SFC AND ALF TO TWO IN. EXTRM TURBC AND SFC WND GUSTS TO 70 KT. A FEW CBS WITH MAX TOPS TO 550. MEAN WIND VECTOR 25020.

EXPCD TO INTSFY AND MOV EWD AT 20 TO 25 K.

E...OTR TSTMS .. TSTM ACTVTY DVLPG IN SCNTR AND SWRN KS SHUD BE MONITORED FOR ERY INTSFCTN THIS AFTN WITH PSBLTY APCHG SVR.

H

Aug 18 3 28 PH '76

ZZZZZ

SVR TSTM WATCH BLTN NR 317 WIBIS VALID 162130-170130Z AXIS 40SSW GRI-50NNW OFK...70 EITHER SIDE

SELS MKC 2024Z RK

ATATATAT

A...THE NATIONAL SEVERE STORMS FORECAST CENTER SAYS THERE IS A POSSIBILITY OF SEVERE THUNDERSTORMS WITH LARGE HAIL AND DAMAGING WINDS FOR

PARTS OF CENTRAL AND EASTERN NEBRASKA

FROM 4 30 PM CDT UNTIL 8 30 PM CDT THIS MONDAY AFTERNOON AND EARLY EVENING..

THE WATCH AREA IS ALONG AND 70 STATUTE MILES EITHER SIDE OF A LINE FROM 40 MILES SOUTHSOUTHWEST OF GRAND ISLAND TO 50 MILES NORTHNORTHWEST OF NORFOLK NEBRASKA..

REMEMBER..A SEVERE THUNDERSTORM WATCH MEANS CONDITIONS ARE FAVORABLE FOR SEVERE THUNDERSTORMS IN AND CLOSE TO THE WATCH AREA...PERSONS IN THESE AREAS SHOULD BE ON THE LOOKOUT FOR THREATENING WEATHER CONDITIONS AND LISTEN FOR LATER STATEMENTS AND POSSIBLE WARNINGS.

C...A FEW SVR ISTMS WITH HAIL SFC AND ALF TO 2 IN. EXTRM TURBC AND SFC WND GUSTS TO 65 KT. A FEW CBS WITH MAX TOPS TO 550. MEAN WIND VECTOR 22020.

D...TSTM ACTVTY DVLPG OVR WRN KS EXPCD TO DVLP NNEWD AND INT NSFY IN AREA OF STG CONVG IN CNTRL AND ERN NE.

.. PEARSON ..

ZZZZZ

Aug 17 5 32 PH 376

SVR TSTM WATCH BLTN NR 318 WIBIS VALID 172330-180500Z AXIS GONW BIS-GFK ... 80 EITHER SIDE

SELS MKC 2231Z RK

NNNWV

FURILLIAN OF CHAINER MAN PURETH MANTER PHACTE

THE THEFT HERE WE THE WE THE STEEL STREET, STR

.. WILSON ..

AND THE STATE OF STREET PARTIES TO STREET, WITH LARE WALL NNNN

FROM 6 30 PM CDT UNTIL MIDNIGHT CDT THIS TUESDAY EVENING.

THE WATCH AREA IS ALONG AND 80 STATUTE EITHER SIDE OF A LINE FROM 60 MILES NORTHWEST OF BISMARCK NORTH DAKOTA TO GRAND FORKS NORTH DAKOTA.

REMEMBER .. A SEVERE THUNDERSTORM WATCH MEANS CONDITIONS ARE FAVORABLE FOR SEVERE THUNDERSTORMS IN AND CLOSE TO THE WATCH AREA ... PERSONS IN THESE AREAS SHOULD BE ON THE LOOKOUT FOR THREATENING WEATHER CONDITIONS AND LISTEN FOR LATER STATEMENTS AND POSSIBLE WARNINGS.

C ... A FEW SVR TSTMS WITH HAIL SFC AND ALF TO 2 IN. EXTRM TURBC AND SFC WND GUSTS TO 70 KT. A FEW CBS WITH MAX TOPS TO 550. MEAN WIND VECTOR 23030.

D...TSTM ACTIVTY EXPCD TO DULP IN AREA OF SFC CONVG NR INTSCTN OF LO LVL JET WITH LO LVL MOIST AXIS. CELLS MOVE NEWD AT 25 TO 30 KT.

.. JOHNS ..

NNNNIA ZCZC WBC160 WWUS9 KMKC 200305 MKC WW 200305

ZZZZZ

Aug 20 13 19 76 DEAT OF COMMERCE

MEATHER BUKEAU

MKC 200305

BULLETIN SEVERE THUNDERSTORM WATCH CANCELLATION NATIONAL WEATHER SERVICE KANSAS CITY MO 10 05 PM CDT THU AUG 19 1976

THE NATIONAL SEVERE STORMS FORECAST CENTER HAS CANCELLED SEVERE THUNDERSTORM WATCH NR 319 ISSUED AT 5 55 PM CDT

... A LARGE PORTION OF NORTHERN MINNESOT ...

.. WILSON ...

A ... THE NATIONAL SEVERE STORMS FORECAST CENTER SAYS THERE IS A POSSIBILITY OF SEVERE THUNDERSTORMS WITH LARGE HAIL AND DAMAGING WINDS FOR

... A LARGE PORTION OF NORTHERN MINNESOTA ...

FROM NOW UNTIL 11 PM CDT THIS THURSDAY EVENING.

THE WATCH AREA IS ALONG AND 60 STATUTE MILES EITHER SIDE OF A LINE FROM 40 MILES NORTHWEST OF DETROIT LAKES MINNESOTA TO 20 MILES NORTH OF ELY MINNESOTA.

REMEMBER .. A SEVERE THUNDERSTORM WATCH MEANS CONDITIONS ARE FAVORABLE FOR SEVERE THUNDERSTORMS IN AND CLOSE TO THE WATCH AREA ... PERSONS IN THESE AREAS SHOULD BE ON THE LOOK OUT FOR THREATENING WEATHER CONDITIONS AND LISTEN FOR LATER STATEMENTS AND POSSIBLE WARNINGS.

C ... A FEW SVR TSTMS WITH HAIL SFC AND ALF TO 2 IN. EXTRM TURBC AND SFC WND GUSTS TO 65 KT. A FEW CBS WITH MAX TOPS TO 520. MEAN WIND VECTOR 23030.

D...TSTM ACTVTY EXPCD TO INTNSFY IN AREA OF LO LVL CONVG.

.. WILSON ..

Z CZ C WB C3 73
RG US KCIN 20183 Ø
NAT IO NA
T A VT
Z CZ C WB C33 8
WW US9 KM KC 20173 Ø
M KC WW 20173 Ø

ZZZZZ

Aug 20 17 36 76

MKC 201730

DEFT OF COMMERCE WEATHER BUREAU

BULLETIN
AVIATION TORNADO WATCH NUMBER 319 A
NATIONAL WEATHER SERVICE KANSAS CITY MO
173 @ Z FR I AUG 20 1976

A... ALG AND 30 MILES EITHER SIDE OF A LN FM 20 STATUTE MILES WNW CHS TO 20 NW ILM. THIS INCLS ERN PINS OF SC AND SE PIN OF NC. VALID 201800Z-210000Z.

C... TORNADOES AND A FEW SVR TSTMS... WITH HAIL SFC AND ALF TO I IN... EXTREME TURBC AND SFC WND GUSTS TO 65 KT... A FEW CBS WITH MAX TOPS TO 480. MEAN WIND VECTOR 18025.

D. TORNADOES AND SVR TSTMS ASSOCD WITH TROPICAL STORM DOTT IE.

.. HALES ..

REMEMBER..A TORNADO WATCH MEANS CONDITIONS ARE FAVORABLE FOR TORNADOES AND SEVERE THUNDERSTORMS IN AND CLOSE TO THE WATCH AREA...PERSONS IN THESE AREAS SHOULD BE ON THE LOOKOUT FOR THREATENING WEATHER CONDITIONS AND LISTEN FOR LATER STATEMENTS AND POSSIBLE WARNINGS.

C...TORNADOES AND A FEW SVR TSTMS WITH HAIL SFC AND ALF TO 11/2 IN. EXTRM TURBC AND SFC WND GUSTS TO 65 KT. SCTD CBS WITH MAX TOPS TO 500. MEAN WIND VECTOR 27025.

D... SQLN FRMG N TO S IN NCNTRL ND IS EXPCD TO INTSFY AND MOVEWD AT 20 TO 25K INTO ZONE OF INCRSD LO LVL MSTR.

.. MAGOR ..

NNNN

ZCZC WBC4 16 WWUS9 KMKC 271905 MKC WW 271905

Aug 27 13 15 76

ZZZZZ

XUMBU

DEPT OF COMMERCE WEATHER BUREAU

MKC 27 19 05

BULLET IN - IMMEDIATE BROADCAST REQUESTED TORNADO WATCH NUMBER 321 NATIONAL WEATHER SERVICE KANSAS CITY MO 2 05 PM CDT FRI AUG 27 1976

A... THE NATIONAL SEVERE STORMS FORECAST CENTER SAYS THERE IS A POSSIBILITY OF TORNADOES AND SEVERE THUNDERSTORMS WITH LARGE HAIL AND DAMAGING WINDS FOR

A LARGE PORTION OF WISCONSIN A PORTION OF UPPER MICH GAN AND A PORTION OF NORTHERN LAKE MICHIGAN

OM 4 PM COT UNTIL 10 PM COT THIS FRIDAY AFTERNOON AND

THE WATCH AREA IS ALONG AND 70 STATUTE MILES EITHER SIDE OF A LINE FROM 20 MILES SOUTH OF MADISON WISCONSIN TO 40 MILES NORTHEAS OF MARQUETTE MICHIGAN.

REMEMBER.. A TORNADO WATCH MEANS CONDITIONS ARE FAVORABLE FOR TORNADOES AND SEVERE THUNDERSTORMS IN AND CLOSE TO THE WATCH AREA.. PERSONS IN THESE AREAS SHOULD BE ON THE LOOKOUT FOR THREATENING WEATHER CONDITIONS AND LISTEN FOR LATER STATEMENTS AND POSSIBLE WARNINGS.

C... TORNADOES AND A FEW SVR TSTMS WITH HAIL SFC AND ALF TO 2 IN. EXTRM TURBC AND SFC WND GUSTS TO 65 KT. SCTD CBS WITH MAX TOPS TO 550. MEAN WIND VECTOR 24035.

D... LN OF TSTMS DVL PG WRN PTN OF WATCH EXPCD TO INTSFY AND MOV

.. DAVID ..

XUMMU. Sunterly watch compartanton 1330ED 1836M CDL VIO HOTAW OGAMAS GANICE HAS CANCELLED AFTERWOON FOR STAR WATER WATER SOSPA COT THIS AFTERWOON THE WATER STAR SOSPA COT THE WATER SELL TOWN THE WATER STAR SOSPA COT THE WATER S Wiles An Seoosa A CARTION OF WISCONSIN AND WISCHISAN A PORTION OF SORTHERN LOW OF SORTION OF A PORTION OF A PORT N ETN2 RODAM 38,500

NNNNZCZC WWUS RWRD 932154 1 KCYM7

ZZZZZ

TOR NADO WATCH BULLETIN NR 322 WIBIS

VALID CURRENT- 04 03 00 Z

AXIS SSM- MKE ... 70 EAST AND WEST OF A LINE SEL S ROW

AND DAMAGING WINDS FUR

PORTIONS OF NORTH AND CENTRAL LOWER MICHIGAN A PORTION OF NORTH AND CENTRAL LAKE MICHIGAN A SMALL PORTION OF NORTHERN LAKE HURON.

FROM NOW UNTIL 11 PM EDT THIS FRIDAY EVENING.

THE WATCH AREA IS ALONG AND 70 STATUTE MILES EAST AND WEST OF A LINE FROM SAULT STE MARIE MICHIGAN TO MUSKEGON MICHIGAN.

REMEMBER . . A TORNADO WATCH MEANS CONDITIONS ARE FAVORABLE FOR TORNADOES AND SEVERE THUNDERSTORMS IN AND CLOSE TO THE WATCH AREA. . . PERSONS IN THESE AREAS SHOULD BE ON THE LOOK OUT FOR THREATENING WEATHER CONDITIONS AND LISTEN FOR LATER STATEMENTS AND POSSIBLE WARNINGS.

C .. TORNADOES AND A FEW SVR TSTMS WITH HAIL SFC AND ALF TO 1 1/2 IN. EXTRM TURBC AND SFC WND GUSTS TO 65 XT. SCTD CBS WITH MAX TOPS TO 540. MEAN WIND VECTOR 26040.

D...STG TSTMS EXP OD TO CONT DVLPG ALG CD FNT AS PVA ASSOC WITH S/WV TRF ENHANCES CNVRGNC OF WARM MOIST AIRMASS WITH FNT.

.. HALES ..

ZCZC WWUS RWRB 112044 † KCYM7

ZZZZZ

SVR TSTM WATCH BULLETIN NR 323 WIBIS VALID 102100-110100Z

AXIS 20 SSE ST AUGUSTINE FL-60 WSW CTY... 70 EITHER SIDE

NNNN

... GULT UT MEXICO ...

.. WILSON ...

TURBC AND SEC WND GUSTS TO 50 KT. A FEW CBS WITH MAX TOPS

.. PEARSON.

NNNN

MNNN ZCZC WWUS RWRC 182009 TKCYM 7

ZZZZZ

SVR TSTM WATCH BULLETIN NR 325 WIBIS VALID 182100Z-190200Z AXIS DVL-50 S PIR... 70 EITHER SIDE

NATIONAL WEATHER SERVICE KANSAS CITY MU 3 12 PM CDT SAT SEP 18 1976

A...THE NATIONAL SEVERE STORMS FORECAST CENTER SAYS THERE IS A POSSIBILITY OF SEVERE THUNDERSTORMS WITH LARGE HAIL AND DAMAGING WINDS FOR

A LARGE PORTION OF NORTH DAKOTA AND A LARGE PORTION OF SOUTH DAKOTA.

FROM 4 PM CDT UNTIL 9 PM CDT THIS SATURDAY AFTERNOON AND

THE WATCH AREA IS ALONG AND 70 STATUTE MILES EITHER SIDE OF A LINE FROM 50 STATUTE MILES SOUTH OF PIERRE SOUTH DAKOTA TO DEVILS LAKE NORTH DAKOTA.

REMEMBER . . A SEVERE THUNDERSTORM WATCH MEANS CONDITIONS ARE FAVORABLE FOR SEVERE THUNDERSTORMS IN AND CLOSE TO THE WATCH AREA...PERSONS IN THESE AREAS SHOULD BE ON THE LOOK OUT FOR THREATENING WEATHER CONDITIONS AND LISTEN FOR LATER STATEMENTS AND POSSIBLE WARNINGS.

C...A FEW SVR TSTMS WITH HAIL SEC AND ALF TO 13/4 IN. EXTRM TURBC AND SEC WND GUSTS TO 65 KT. A FEW CBS WITH MAX TOPS TO 500. MEAN WIND VECTOR 24525.

D...LN TSTMS DVLPG FM NR BIS TO Y26 EXPCD TO INTNSFY IN UNSTBL AMS IN RESPONSE TO UPPER LVL WIND MAX APCHG AREA FM SW.

NNNN + 4 A ZCZ C WB C4 Ø8 WWUS 9 KMKC 262 136 MKC WW 262 136

SEP 26 21 47 76

HALT HELDOMMERCE

77777

MKC 262136

SEVERE THUMDER STORM WATCH NUMBER 326 NATIONAL WEATHER SERVICE KANSAS CITY MO 4 36 PM CDT SUN SEP 26 1976

A. . THE NATIONAL SEVERE STORMS FORECAST CENTER SAYS THERE IS A POSSIBILITY OF SEVERE THUNDERSTORMS WITH LARGE HAIL AND DAMAGING WINDS FOR

PORTIONS OF EAST CENTRAL AND NORTHEAST TEXAS

FROM NOW UNTIL 9 PM COT THIS SUNDAY AFTERNOON AND EVENING.

THE WATCH AREA IS ALONG AND 50 STATUTE MILES EITHER SIDE OF A DE FROM 10 STATUTE MILES SOUTH OF AUST IN TEXAS TO 30 STATUTE MILES NORTHEAST OF LONGVIEW TEXAS.

REMEMBER. A SEVERE THUNDERSTORM WATCH MEANS CONDITIONS ARE FAVORABLE FOR SEVERE THUNDERSTORMS IN AND CLOSE TO THE WATCH AREA. . PERSONS IN THESE AREAS SHOULD BE ON THE LOOKOUT FOR THREATENING WEATHER CONDITIONS AND LISTEN FOR LATER STATEMENTS AND POSSIBLE WARNINGS.

C... A FEW SVR TSTMS WITH HAIL SFC AND ALF TO 11/2 IN. EXTRM TURBC AND SFC WND GUSTS TO 65 KT. A FEW CBS WITH MAX TOPS TO 580. MEAN WIND VECTOR 26025.

D... LN OF STG TSTMS APCHG WRN PTN OF WW EXPOD TO CONT STG IN VER Y WARM UNSTBL AMS. LNS EXPOD TO MOV SLOLY SEWD.

.. HALES ..

NNNN

MZCZC WW US RWRD 272025 + K CY M7

22222

SVR TSTM WATCH BULLETIN NR 327 WIBIS

VAL ID 272 13 0-280230 Z

AXIS 20 SW RMG - 10 SE GSO ... 70 EITHER SIDE

SELS RDW

NATIONAL WEATHER SERVICE AMMOND 7 45 PM EDT MON SEP 27 1976

THE NATIONAL SEVERE STORMS FORECAST CENTER HAS CANCELLED SEVERE THUNDERSTORM WATCH NR 327 ISSUED AT 4 20 PM EDT FOR

Ser 6. 0 30176

EXTREME NORTHEASTERN ALABAMA A PORTION OF ZXTREME EASTERN TENNESSEE NORTHERN GEORGIA MOST OF NORTHERN SOUTH CAROLINA THE WESTERN HALF OF NORTH CAROLINA AND A SMALL PORTION OF SOUTHWEST VIRGINIA

.. HALES..

ZCC WWUS RAR C 272235 +KCM7 SVR TSTM WATCH BULLETIN NR 328 WIBIS VAL ID 272300-280300Z

AXIS 30 SW BGS-30 N MWL ... 60 EITHER SIDE

NNN

WEATHER BUREAU BELL OF COMMERCE

96. 88 27 15 938

FAVORABLE FOR SEVERE THUNDERSTORMS IN AND CLOSE TO THE WATCH AREA. . PERSONS IN THESE AREAS SHOULD BE ON THE DKOUT FOR THREATENING WEATHER CONDITIONS AND LISTEN R LATER STATEMENTS AND POSSIBLE WARNINGS.

C ... A FEW SVR TSTMS WITH HAIL SFC AND ALF TO 21/2 IN. EXTRM TURBC AND SEC WND GUSTS TO 60 KT. A FEW CBS WITH MAX TOPS TO 520. MEAN WIND VECTOR 27020.

D... TSTMS EXPOD TO CONT TO DVLP AND INTNSFY ALG SFC THERMAL BNDRY IN RESPONSE TO PVA ALF MOVE EWD FM SWRN US TROF.

.. HALES..

NNNN

LNNHN ZCZC WFUS RWRD 301813 T K CYM7

222222

TORNADO WATCH BULLETIN NR 329 WIB IS

VALID CURRENT -3 02300Z

AXIS 20 NW TPA-30 ENE MLB ... 60 EITHER SIDE

SEL S

FROM CURRENT TIME UNTIL 7 PM EDT THIS THURSDAY AFTERNOON.

THE WATCH AREA IS ALONG AND 60 STATUTE MILES EITHER SIDE OF A LINE FROM 20 STATUTE MILES NORTHWEST OF TAMPA FL TO 30 STATUTE MILES EAST NORTHEAST OF MELBOURNE FL.

\$12 m

REMEMBER .. A TORNADO WATCH MEANS CONDITIONS ARE FAVORABLE FOR TORNADOES AND SEVERE THUNDERSTORMS IN AND CLOSE TO THE WATCH AREA...PERSONS IN THESE AREAS SHOULD BE ON THE LOOK OUT FOR THREATENING WEATHER CONDITIONS AND LISTEN FOR LATER STATEMENTS AND POSSIBLE WARNINGS.

C ... TORNADOES AND A FEW SVR TSTMS WITH HAIL SFC AND ALF TO 1 IN. EXTRM TURBC AND SFC WND GUSTS TO 65 KT. SCTD CBS WITH MAX TOPS TO 550. MEAN WIND VECTOR 25030.

D... LN TSTMS DVLPG ALNG CDFNT FCST TO MOV ESEWD 15 TO 20 KT ACRS AREA OF HIGH INSTBLTY.

.. HALES ..

NNNN ZCZC WWUS RWRA 89 1838 TMKC

ZZZZZ

TOR NADO WATCH BULLETIN NR 330 WIBIS

VALID. .. CURRENT- 09 1430 Z

AXIS .. BAL-GSB. .. 70 EITHER SIDE

NNNN

NATIONAL WEATHER SERVICE KANSAS CITY MO 6 35 AM EDT SAT OCT 9 1976

A... THE NATIONAL SEVERE STORMS FORECAST CENTER SAYS THERE IS A POSSIBILITY OF TORNADOES AND SEVERE THUNDERSTORMS WITH LARGE HAIL AND DAMAGING WINDS FOR

MOST OF EASTERN VIRGINIA MOST OF NOTHEAST NORTH CAROLINA MOST OF EASTERN MARYLAND PORTIONS OF SOUTHERN DELAWARE.

FROM CURRENT TIME UNTIL 10 30 AM EDT THIS SATURDAY MORNING.

THE WATCH AREA IS ALONG AND 70 STATUTE MILES EITHER SIDE OF A LINE FROM BALTIMORE MARYLAND TO GOLDSBORD NORTH CAROLINA.

REMEMBER.. A TORNADO WATCH MEANS CONDITIONS ARE FAVORABLE FOR TORNADOES AND SEVERE THUNDERSTORMS IN AND CLOSE TO THE WATCH AREA...PERSONS IN THESE AREAS SHOULD BE ON THE LOCKOUT FOR THREATENING WEATHER CONDITIONS AND LISTEN FOR LATER STATEMENTS AND POSSIBLE WARNINGS.

C.. TORNADOES AND A FEW SVR ISIMS WITH HAIL SFC AND ALF TO I IN. EXTRM TURBC AND SFC WND GUSTS TO 70 KT. SCID CBS WITH MAX TOPS TO 480. MEAN WIND VECTOR 21040.

D... TSTMS DULPG ALNG COFNT AND MVG NEWD 40 KT.

COMMERCE

ALL ZCZC WB CA 62 WWU 9 KMKC 09 1826 MKC WW 09 182 6

ZZZZZ

MKC @ 1826

BULLETIN TORNADO WATCH CANCELLATION NATIONAL WEATHER SERVICE KANSAS CITY MO 2 26 PM EDT SAT OCT 9 1976

THE NATIONAL SEVERE STORMS FORECAST CENTER HAS CANCELLED TORNADO WATCH NR 331 ISSUED AT 10 07 AM EDT FOR

... PORTIONS OF SOUTHEAST NEW YORK ...

... SO UT HWEST CO NNECTICUT. ..

... A LARGE PORTION OF EASTERN PENNSYLVANIA DELAWARE ...

... PORTIONS OF EASTERN MARYLAND ...

. . WIL SO N . .

LOOKOUL FUR INNEMALE. FOR LATER STATEMENTS AND POSSIBLE WARNINGS.

B. . . OTHER WATCH INFORMATION .

THIS TORNADO WATCH REPLACES TORNADO WATCH NUMBER 330 ISSUED AT 6 35 AM EDT. WATCH NUMBER 330 WILL NOT BE IN EFFECT AFTER 10 30 AM EDT.

C .. TORNADOES AND A FEW SVR TSTMS WITH HAIL SFC AND ALF TO 1 IN. EXTRM TURBC AND SFC WND GUSTS TO 75 KT. SCTD CBS WITH MAX TOPS TO 400. MEAN WIND VECTOR 22045.

D... SVR TSTM ACTIVITY EXP CD TO CONT IN WARM SECTOR AS DEEPENING SFC LO MOVS NNEWD.

ZC 20 WWUS RWRD 201 510 1K CY M7

ZZZZZ

TORNADO WATCHBULLETIN NR 332 WIBIS

VALID 201 800-2020007

AXIS 50 SE AGS -30 NE GSB ... 50 EITHER SIDE

SELS RDW

MKUZUIJI

BULLETIN - IMMEDIATE BROADCAST REQUESTED TORNADO WATCH NUMBER 332 NATIONAL WEATHER SERVICE KANSAS CITY MO 11 15 AM EDT WED OCT 20 1976

A...THE NATIONAL SEVERE STORMS FORECAST CENTER SAYS THERE IS A POSSIBILITY OF TORNADOES AND SEVERE THUNDERSTORMS WITH LARGE HAIL AND DAMAGING WINDS FOR

THE SOUTHEASTERN HALF OF SOUTH CAROLINA A LARGE PART OF EASTERN NORTH CAROLINA. A SMALL SECTION OF EXTREME EASTERN GEORGIA.

FROM NOON UNTIL 4 00 PM EDT THIS WEDNESDAY AFTERNOON.

THE WATCH AREA IS ALONG AND 50 STATUTE MILES EITHER SIDE OF A LINE FROM 50 MILES SOUTHEAST OF AUGUSTA GEORGIA TO 30 MILES NORTHEAST OF GOLDSBORO NORTH CAROLINA.

REMEMBER..A TORNADO WATCH MEANS CONDITIONS ARE FAVORABLE FOR TORNADOES AND SEVERE THUNDERSTORMS IN AND CLOSE TO THE WATCH AREA...PERSONS IN THESE AREAS SHOULD BE ON THE LOOK OUT FOR THREATENING WEATHER CONDITIONS AND LISTEN FOR LATER STATEMENTS AND POSSIBLE WARNINGS.

C...TORNADOES AND A FEW SVR TSTMS WITH HAIL SFC AND ALF TO TWO IN. EXTRM TURBC AND SFC WND GUSTS TO 65 KT. SCTD CBS WITH MAX TOPS TO 500. MEAN WIND VECTOR 22040.

D...DP NG SFC LO OVR SC MVG NEWD ALG STG THRML BNDRY. AMS IS MOIST AND UNSTBL WITH FVRBL PVA AND UPPER DIFFLUENCE. MSG UPPER AIR DATA AT GSO AND HAT MASK SOME OF THE DETAILS.

E ... WW MAY BE RORD LTR OVR RMDNR CSTL PLN NWD INTO VA.

..OSTBY..

NNNNIIA ZCZC WBC 163 WWUS9 KMKC 301145 MKC WW 301145

ZZZZZ

MC 301145

BULLETIN TORNADO WATCH CANCELLATION NATIONAL WEATHER SERVICE KANSAS CITY MO 6 45 AM COT SAT OCT 30 1976

THE NATIONAL SEVERE STORMS FORECAST CENTER HAS CANCELLED TORNADO WATCH NR 333 ISSUED AT 1 40

PORTION OF SOUTHERN MISSISSIPPI PORTION OF SOUTHERN ALABAMA PORTION OF EXTREME WEST FLORIDA

.. HALES ..

PORTION OF SOUTHERN ALABAMA PORTION OF EXTREME WEST FLORIDA

OM 2 AM CDT UNTIL 8 AM CDT THIS SATURDAY MORNING.

THE WATCH AREA IS ALONG AND 40 STATUTE MILES EITHER SIDE OF A LINE FROM 40 STATUTE MILES NORTHWEST GULFPORT MISSISSIPPI TO 50 MILES NORTHEAST OF PENSACOLA FLORIDA.

REMEMBER. . A TORNADO WATCH MEANS CONDITIONS ARE FAVORABLE FOR TORNADOES AND SEVERE THUNDERSTORMS IN AND CLOSE TO THE WATCH AREA... PERSONS IN THESE AREAS SHOULD BE ON THE LOOKOUT FOR THREATENING WEATHER CONDITIONS AND LISTEN FOR LATER STATEMENTS AND POSSIBLE WARNINGS.

... TORNADOES AND A FEW SVR TSTMS WITH HAIL SFC AND ALF TO 1 1/2 IN. EXTRM TURBC AND SFC WND GUSTS TO 60 KT. SCTD CBS WITH MAX TOPS TO 480. MEAN WIND VECTOR 22050.

D... STG FLOW OF MOIST UNSTABLE AIRMASS OFF GULF CNVRG ALG WM FNT JUST OFF SHORE. LN TSTMS DVLPG ALG CD FNT WILL BE MOST INTENSE NR PT OF OCCLUSION AND SML SFC LOW.

E. . HALES ...

NNNN↓↓A CZC WBC586 MS9 KMKC 131830 MKC WW 131830

ZZZZZ

JAN 13 12 35 PM '76

MKC 131830

BULLETIN
BROADCASTERS PLEASE REPEAT THIS BULLETIN FREQUENTLY

TORNADO WATCH NUMBER 1 ISSUED 12-30 PM CST JANUARY 13...1976.

THE THREAT OF TORNADOES AND SEVERE THUNDERSTORMS WITH LARGE HAIL AND DAMAGING WINDS WILL EXIST IN THESE AREAS FROM 1 PM NTIL 5 PM CST THIS TUESDAY AFTERNOON.

THE WATCH AREA IS ALONG AND 70 STATUTE MILES EITHER SIDE OF A LINE FROM 20 MILES WEST OF TUPELO MISSISSIPPI TO 70 MILES NORTHNORTHEAST OF EVANSVILLE INDIANA.

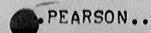
REMEMBER .. A TORNADO WATCH MEANS CONDITIONS ARE FAVORABLE FOR TORNADOES AND SEVERE THUNDERSTORMS IN AND CLOSE TO THE WITCH AREA...PERSONS IN THESE AREAS SHOULD BE ON THE LOOK OUT FOR THREATENING WEATHER CONDITIONS AND LISTEN FOR LATER STATEMENTS AND POSSIBLE WARNINGS.

B...OTHER WATCH INFORMATION ..

C...TORNADOES AND A FEW SVR TSTMS WITH HAIL SFC AND ALF TO 3/4X IN. EXTRM TURBC AND SFC WND GUSTS TO 65 KT. SCTD CBS WITH MAX TOPS TO 350. MEAN WIND VECTOR 24055.

D... SQUALL LN FRMG ERN AR AND ERN MO COUPLED WTH STG UPPER LVL JET WILL CAUSE CONTINUED INTENSIFICATION THIS AFTN.

E...OTR TSTMS NONE



BO + + A ZCZC WB C608 WWUS9 KMKC 132105 MKC WW 132105



MKC 132105

JAN 13 3 15 PH '76

BULLETIN
SEVERE THUNDERSTORM WATCH NUMBER 2 .
ISSUED 3 05 PM CST TUESDAY JANUARY 13 1976

A...THE NATIONAL SEVERE STORMS FORECAST CENTER SAYS THE POSSIBILITY OF SEVERE THUNDERSTORMS WILL EXIST FOR... EXTREME SOUTHERN OHIO...EXTREME SOUTHEAST INDIANA...PORTIONS OF CENTRAL AND EASTERN KENTUCKY...PORTIONS OF MIDDLE AND EASTERN TENNESSEE...AND EXTREME NORTHERN ALABAMA...

THE THREAT OF SEVERE THUNDERSTORMS WITH LARGE HAIL AND DAMAGING WINDS WILL EXIST IN THESE AREAS FROM 3 30 PM CST UNTIL 8 00 PM CST THIS TUESDAY AFTERNOON AND NIGHT..

THE WATCH AREA IS ALONG AND 70 STATUTE MILES EITHER SIDE OF A LINE FROM 30 MILES EAST OF MUSCLE SHOALS ALABAMA TO 50 MILES EAST OF CINCINNATI OHIO...

REMEMBER A SEVERE THUNDERSTORM WATCH MEANS CONDITIONS ARE AVORABLE FOR SEVERE THUNDERSTORMS IN AND CLOSE TO THE WATCH AREA... PERSONS IN THESE AREAS SHOULD BE ON THE LOOK OUT FOR THREATENING WEATHER CONDITIONS AND LISTEN FOR LATER STATEMENTS AND POSSIBLE WARNINGS.

B...OTHER WATCH INFORMATION ...

THIS SEVERE THUNDERSTORM WATCH REPLACES TORNADO WATCH NUMBER Ø1 ISSUED AT 12 30 PM CST. WATCH NUMBER Ø1 WILL NOT BE IN EFFECT AFTER 3 30 PM CST.

C...A FEW SVR TSTMS WTH HAIL SFC AND ALF TO 1 IN. EXTRM TURBOUT SFC WND GUSTS TO 65 KT. A FEW CBS WITH MAX TOPS TO 370.
MEAN WIND VECTOR 24055.

D...ISOLD STG TSTMS CONTG AHD CDFNT IN AREA OF STG SFC CNVRG

..WILSON...

B+A ZCZC WBC630 WWUS9 KMKC 132315 MKC WW 132315

ZZZZZ

JAN 13 5 26 PM '76

MKC 132315

SEVERE THUNDERSTORM WATCH NUMBER 3 ISSUED 6 15 EST JANUARY 13 1976.

A...THE NATIONAL SEVERE STORMS FORECAST CENTER SAYS THE POSSIBILITY OF SEVERE THUNDERSTORMS WILL EXIST FOR... PORTIONS OF SOUTHEAST OHIO ... WESTERN AND CENTRAL WEST VIRGINIA... PORTIONS OF EASTERN KENTUCKY... PORTIONS OF EAST TENNESSEE AND THE EXTREME WEST PORTIONS OF VIRGINIA AND NORTH CAROLINA.

THE THREAT OF SEVERE THUNDERSTORMS WITH LARGE HAIL AND DAMAGING WINDS WILL EXIST IN THESE AREAS FROM 6 30 PM EST UNTIL 10 30 PM EST THIS TUESDAY EVENING.

THE WATCH AREA IS ALONG AND 60 STATUTE MILES EITHER SIDE OF A LINE FROM PITTSBURG PENNSYLVANIA TO 10 STATUTE MILES SOUTHWEST OF KNOXVILLE TENNESSEE.

REMEMBER A SEVERE THUNDERSTORM WATCH MEANS CONDITIONS ARE FAVORABLE FOR SEVERE THUNDERSTORMS IN AND CLOSE TO THE WATCH AREA... PERSONS IN THESE AREAS SHOULD BE ON THE LOOKOUT FOR THREATENING WEATHER CONDITIONS AND LISTEN FOR LATER STATEMENTS AND POSSIBLE WARNINGS.

B...OTHER WATCH INFORMATION ...

THIS SEVERE THUNDERSTORM WATCH REPLACES SEVERE THUNDERSTORM WATCH NUMBER 2 ISSUED AT 3 05 PM CST. WATCH NUMBER 2 WILL NOT BE IN EFFECT AFTER 6 30 PM EST.

C...A FEW SVR TSTMS WITH HAIL SFC AND ALF TO 1 IN. EXTRM TURBO AND SFC WND GUSTS TO 75 KT. A FEW CBS WITH MAX TOPS TO 300. MEAN WIND VECTOR 22070.

D...STG STRAIGHT LN WINDS ASSOCIATED WITH SQLN AHD OF DPNG LO EXPCD TO MOV THRU AREA.

..JOHNS..

NOUS + 4 SHAL

MNNN

WKC MM 521842 MM N20 K WKC 521842 SCSC MBC481 ↑↑∀

22222

MKC 251845

BULLETIN

BROADCASTERS PLEASE REPEAT THIS BULLETIN FREQUENTLY

TORNADO WATCH NUMBER 4

A. THE NATIONAL SEVERE STORMS FORECAST CENTRAL MISSISSIPPI.

POSSIBILITY OF TORNADOES WILL EXIST FOR PORTIONS OF SOUTHERN
AND EASTERN LOUISIANA. SOUTHERN AND CENTRAL MISSISSIPPI.

AND DAMAGING WINDS WILL EXIST IN THESE AREAS FROM NOW ANTIL 6 PM CST THIS SUNDAY AFTERNOON.

THE WATCH AREA IS ALONG AND 70 STATUTE MILES EITHER SIDE OF A MILES OF A MILES SOUTH OF LAFATETTE LOUISIANA TO AS MILES AST OF JACKSON MISSISSIPPI.

FOR LATER STATEMENTS AND POSSIBLE WARNINGS.

TORNADOES AND SEVERE THUNDERSTORMS IN AND CLOSE TO THE
TORNADOES AND SEVERE THUNDERSTORMS IN AND CLOSE TO THE
TORNADOES AND SEVERE THUNDERSTORMS IN AND CLOSE TO THE
TORNADOES AND SEVERE THUNDERSTORMS IN AND CLOSE TO THE
TORNAMENTS AND POSSIBLE WARNINGS.

C. . TORNADOES AND A FEW SVR TSTMS WITH HAIL SFC AND ALF TO ONE TOPS TO ASO. MEAN WIND VECTOR 22055.

CELLS MOVE NEWRD 40 TO 50 KTS.

D. . LN SVR TSIMS FM WRN MS TO SWRN LA MOVG EWRD 20 KTS AS

... DAVID ...

THE NATIONAL SEVERE STORMS FORECAST CENTER HAS CANCELLED FORTIONS OF SOUTHMEST FENNING FOR ISSUED AT CANCELLED EXTREME MEST PENNING FOR ISSUED AT EXTREME MEST PORTIONS OF SOUTHEST FENNING FOR ISSUED AT EXTREME MEST PORTIONS OF VIRGINIA PORTIONS OF SOUTHEAST PORTIONS OF VIRGINIA PORTIONS OF SOUTHEAST TENNIESSEE. AND THE BULLETIN SEVERE THUNDERSTORM WATCH CANCELLATION MKC 140205 77777 TCTC MBC658 MMIUS9 KNKC 140205 NKC WW 140285 NINNTA 92. W. 27 8 81 MM.

ZCZC WBC546 WWUS9 KMKC 260545 MKC WW 260545

77777

MKC 260545

BULLETIN
BROADCASTERS PLEASE REPEAT THIS BULLETIN FREQUENTLY

TORNADO WATCH NUMBER 005
ISSUED 1145 PM CST SUNDAY JAN 25 1976

A...THE NATIONAL SEVERE STORMS FORECAST CENTER SAYS THE POSSIBILITY OF TORNADOES WILL EXIST FOR PORTIONS OF NW FL AND SCNTRL AND SE AL.

THE THREAT OF TORNADOES AND SEVERE THUNDERSTORMS WITH LARGE HAIL AND DAMAGING WINDS WILL EXIST IN THESE AREAS FROM MIDNIGHT CST UNTIL 0300 AM CST THIS EARLY MONDAY MORNING.

THE WATCH AREA IS ALONG AND 50 STATUTE MILES EITHER SIDE OF A LINE FROM 30 MILES NORTHWEST OF DOTHAN AL TO 20 MILES SOUTH EAST OF PENSACOLA FL.

REMEMBER .. A TORNADO WATCH MEANS CONDITIONS ARE FAVORABLE FOR TORNADOES AND SEVERE THUNDERSTORMS IN AND CLOSE TO THE WATCH AREA...PERSONS IN THESE AREAS SHOULD BE ON THE LOOK OUT FOR THREATENING WEATHER CONDITIONS AND LISTEN FOR LATER STATEMENTS AND POSSIBLE WARNINGS.

C...TORNADOES AND A FEW SVR TSTMS WITH HAIL SFC AND ALF TO ONE IN. EXTRM TURBC AND SFC WND GUSTS TO 70 KT. SCTD CBS WITH MAX TOPS TO 450. MEAN WIND VECTOR 22050.

D...ONE OR TWO ISTM CELLS MOVG NNEWD FM GULF MEX TWD PENSACOLA BAY AREA EXPCD TO INTSFY AS THEY MOV INLAND. PSBLTY TSTM ACTUTY FRMG LN N TO S AND MOVG EWD ABT 25K. A

ZCZC WBC566 WWUS9 KMKC 260850 MKC WW 260850

ZZZZZ

MKC 260850

BULLETIN
BROADCASTERS PLEASE REPEAT THIS BULLETIN FREQUENTLY

TORNADO WATCH NUMBER 6
ISSUED 2-50 AM CST MONDAY JAN 26 1976

A... THE NATIONAL SEVERE STORMS FORECAST CENTER SAYS THE POSSIBILITY OF TORNADOES WILL EXIST FOR PORTION S OF NORTHWEST FLORIDA SOUTHEAST ALABAMA AND EXTREME SOUTHWEST GEORGIA.

THE THREAT OF TORNADOES AND SEVERE THUNDERSTORMS WITH LARGE HAIL DAMAGING WINDS WILL EXIST IN THESE AREAS FROM 3 AM CST UNTIL 9 AM CST THIS MONDAY MORNING.

THE WATCH AREA IS ALONG AND 70 STATUTE MILES EITHER SIDE OF A LINE FROM 30 MILES NORTH OF DOTHAN ALABAMA TO 60 MILES SOUTH OF PENSACOLA FLORIDA.

REMEMBER .. A TORNADO WATCH MEANS CONDITIONS ARE FAVORABLE FOR TORNADOES AND SEVERE THUNDERSTORMS IN AND CLOSE TO THE WATCH AREA...PERSONS IN THESE AREAS SHOULD BE ON THE LOOKOUT FOR THREATENING WEATHER CONDITIONS AND LISTEN FOR LATER STATEMENTS AND POSSIBLE WARNINGS.

C...TORNADOES AND A FEW SVR TSTMS WITH HAIL SFC AND ALF TO ONE IN. EXTRM TURBC AND SFC WND GUSTS TO 70 KT. SCTD CBS WITH MAX TOPS TO 450. MEAN WIND VECTOR 22050.

D...LN OF TSTMS EXTRM SWRN AL MOVG EWD AT ABT 20 KT AS CELLS MOV NEWD AT ABT 50 KT.

.. DAVID ...

ZCZC WBC576
WWUS9 KMKC Ø1175Ø
MKC WW Ø1175Ø

7.7.7.7

MKC 011 750

FEB 1 12 01 PM '76

BULLETIN - IMMEDIATE BROADCAST REQUESTED TORNADO WATCH NUMBER 007 NATIONAL WEATHER SERVICE KANSAS CITY MO 1150 AM CST SUNDAY FEB 01 1976

A...THE NATIONAL SEVERE STORMS FORECAST CENTER SAYS THERE IS A POSSIBILITY OF TORNADOES AND SEVERE THUNDERSTORMS WITH HAIL AND DAMAGING WINDS FOR

A MAJOR PORTION OF CENTRAL FLORIDA. FROM Ø130 PM EST UNTIL Ø630 PM EST THIS SUNDAY AFTERNOON AND EARLY EVENING.

THE WATCH AREA IS ALONG AND 70 STATUTE MILES EITHER SIDE OF A LINE FROM 35 MILES SOUTH OF FORT MYERS FLORIDA TO 50 MILES EAST OF GAINESVILLE FLORIDA.

REMEMBER..A TORNADO WATCH MEANS CONDITIONS ARE FAVORABLE FOR TORNADOES AND SEVERE THUNDERSTORMS IN AND CLOSE TO THE WATCH AREA...PERSONS IN THESE AREAS SHOULD BE ON THE OOK OUT FOR THREATENING WEATHER CONDITIONS AND LISTEN OR LATER STATEMENTS AND POSSIBLE WARNINGS.

C...TORNADOES AND A FEW SVR TSTMS WITH HAIL SFC AND ALF TO ONE IN. EXTRM TURBC AND SFC WND GUSTS TO 60 KT. SCTD CBS WITH MAX TOPS TO 500. MEAN WIND VECTOR 23050.

D...SQLN FRMG N TO S ALG WRN COAST FL IS EXPCD TO MOV FWD ABT 20 K AND INTSFY WITH CELLS MOVG RAPIDLY NNEWD ALG LN.

.. MAGOR ...

NNNN

NNNNUVITA

ZCZC WBC606 WWUS9 KMKC 012130 MKC WW 012130

FEB 1 3 34 PM '76

77777

MKC 012130

BULLETIN
TORNADO WATCH CANCELLATION
ISSUED 430 PM EST SUNDAY FEB. 1 1976.

THE NATIONAL SEVERE STORMS FORECAST CENTER HAS CANCELLED TORNADO WATCH NUMBER 007 ISSUED AT 1250 PM EST THIS SUNDAY AFTERNOON FOR.. A MAJOR PORTION OF CENTRAL FLORIDA.

.. MAGOR ...

NNNN

MNNTTA ZC ZC WBC129 WWUS9 K MKC 161 720 MK C WW 161 720

ZZZZZ

MKC 161 720

BULLETIN - IMMEDIATE BROADCAST REQUESTED TORNADO WATCH NUMBER 8 NATIONAL WEATHER SERVICE KANSAS CITY MO 11-20 AM CST FEB 16 1976

all Raware + 424 FEB 16 17 27 86

suc A 17292

A... THE NATIONAL SEVERE STORMS FORECAST CENTER SAYS THERE IS A POSSIBILITY OF TORNADOES AND SEVERE THUNDERSTORMS WITH LARGE HAIL AND DAMAGING WINDS FOR

PORTIONS OF CENTRAL AND NORTHEAST MISSOURI AND AND A LARGE PORTION OF ILLINOIS.

FROM 1 PM CST UNTIL 6 PM CST THIS MONDAY AFTERNOON AND EVENING.

THE WATCH AREA IS ALONG AND 70 STATUTE MILES EITHER SIDE OF A LINE FROM 60 STATUTE MILES WEST OF COLUMBIA MISSOURI TO 60 STATUTE MILES EASTNORTHEAST OF SPRINGFIELD ILLINOIS.

REMEMBER .. A TORNADO WATCH MEANS CONDITIONS ARE FAVORABLE FOR TORNADOES AND SEVERE THUNDERSTORMS IN AND CLOSE TO THE WATCH AREA ... PERSONS IN THESE AREAS SHOULD BE ON THE LOOKOUT FOR THREATENING WEATHER CONDITIONS AND LISTEN FOR LATER STATEMENTS AND POSSIBLE WARNINGS.

C ... TORNADOES AND A FEW SVR TSTMS WITH HAIL SFC AND ALF TO 1 IN. EXTRM TURBC AND SFC WND GUSTS TO 70 KT. SCTD CBS WITH MAX TOPS TO 450. MEAN WIND VECTOR 24050.

D...LN OF TSTMS EXPCD TO DVLP WRN PTN OF WATCH AS SFC LOW MOVS EWD.

.. DAVID ..

NNNNTTA ZCZC WBC183 WUS9 K MC 162330 MK C WW 1 62330

ZZZZZ

FEB 16 5 43 PM '76

NC 1 @330

BULLETIN - IMMEDIATE BROADCAST REQUESTED TORNADO WATCH NUMBER 009 NATIONAL WEATHER SERVICE KANSAS CITY MO 530 PM CST MONDAY FEB. 16 1976

A... THE NATIONAL SEVERE STORMS FORECAST CENTER SAYS THERE IS A POSSIBILITY OF TORNADOES AND SEVERE THUNDERSTORMS WITH LARGE HAIL

A PORTION OF EXTREME SOUTHEAST MISSOURI A MAJOR PORTION OF SOUTHERN AND EAST CENTRAL ILLINOIS A MAJOR PORTION OF SOUTHWEST AND EAST CENTRAL INDIANA AND A SMALL PORTION OF EXTREME WESTERN OHIO

FROM CURRENT TIME UNTIL NINE PM CST THIS MONDAY EVENING.

THE WATCH AREA IS ALONG AND 40 STATUTE MILES EITHER SIDE OF A LINE FROM 35 MILES WEST NORTHWEST OF CAPE GIRARDEAU MISSOURI TO 35 MILES NORTH NORTHWEST OF DAYTON OHIO.

REMEMBER .. A TORNADO WATCH MEANS CONDITIONS ARE FAVORABLE FOR TORNADOES AND SEVERE THUNDERSTORMS IN AND CLOSE TO THE WATCH AREA ... PERSONS IN THESE AREAS SHOULD BE ON THE LOOK OUT FOR THREATENING WEATHER CONDITIONS AND LISTEN FOR LATER STATEMENTS AND POSSIBLE WARNINGS.

B...OTHER WATCH INFORMATION ..

THIS TORNADO WATCH REPLACES TORNADO WATCH NUMBER 008 ISSUED AT 1120 AM. WATCH NUMBER 008 WILL NOT BE IN EFFECT AFTER SIX P.M.

C ... TORNADOES AND A FEW SVR TSTMS WITH HAIL SFC AND ALF TO ONE IN. EXTRM TURBC AND SFC WND GUSTS TO 70 KT. SCTD CBS WITH MAX TOPS TO 450. MEAN WIND VECTOR 24050.

D...LN OF TSTMS CRNTLY EXTNDG FM ECNTRL IL TO SE MO IS EXPCD TO CONT MOVE EWD AT 35 TO 40 K WITH TSTMS MOVE ENEWD ALE LN AT NNNN

424 FEB 17 19 55'66

Rawares 2 19552

TTA ZC ZC WB C339 WWUS9 KMK C 171946 MK C WW 171946

77.7.7.7

MK C 1 71 946

BULLETIN SEVERE THUNDERSTORM WATCH NUMBER 10 NATIONAL WEATHER SERVICE KANSAS CITY MO 1 46 PM CST TUES FEB 17 1976

A...THE NATIONAL SEVERE STORMS FORECAST CENTER SAYS THERE IS A POSSIBILITY OF SEVERE THUNDERSTORMS WITH LARGE HAIL AND DAMAGING WINDS FOR

A LARGE PORTION OF ARKANSAS

A PORTION OF WEST TENNESSEE

A PORTION OF NORTHWEST MISSISSIPPI

A PORTION OF SOUTHEAST MISSOURI

A SMALL PORTION OF WESTERN KENTUCKY

A SMALL PORTION OF NORTHERN LOUISIANA AND

A SMALL PORTION OF EASTERN OKLAHOMA

FROM 2 PM CST UNTIL 8 PM CST THIS TUESDAY AFTERNOON AND EVENING.

THE WATCH AREA IS ALONG AND 70 STATUTE MILES EITHER SIDE OF A LINE FROM TEXARK ANA ARKANSAS TO 40 STATUTE MILES NORTH OF JACKSON TENNESSEE.

FAVORABLE FOR SEVERE THUNDERSTORMS IN AND CLOSE TO THE WATCH AREA... PERSONS IN THESE AREAS SHOULD BE ON THE LOOKOUT FOR THREATENING WEATHER CONDITIONS AND LISTEN FOR LATER STATEMENTS AND POSSIBLE WARNINGS.

C...A FEW SVR TSTMS WTH HAIL SFC AND ALF TO 2 IN. EXTRM TURBC AND SFC WND GUSTS TO 60 KT. A FEW CBS WITH MAX TOPS TO 480. MEAN WIND VECTOR 24055.

D...TSTMS EXPCD TO INTSFY IN UNSTABLE AIR MASS AND MOV NEWD AT ABT 50 KT.

DVLP ALG DRY LN.

.. DAVID ..

COM MUSICEN



NNNN

424 FER 17 21 52°66 SVC, A
all Paware
FER 11 11 55'BB

↓↓A ZC ZC WBC 355 WWUS9 K MKC 17215Ø MK C WW 17215Ø

77.777

MK C 1 72150

BULLETIN
SEVERE THUNDERSTORM WATCH NUMBER 11
NATIONAL WEATHER SERVICE KANSAS CITY MO
3 50 PM CST TUES FEB 17 1976

latter RK

A...THE NATIONAL SEVERE STORMS FORECAST CENTER SAYS THERE IS A POSSIBILITY OF SEVERE THUNDERSTORMS WITH LARGE HAIL NO DAMAGING WINDS FOR

A LARGE PORTION OF LOUISIANA A PORTION OF EAST TEXAS

FROM 4 PM CST UNTIL 8 PM CST THIS TUESDAY AFTERNOON AND EVENING .

THE WATCH AREA IS ALONG AND 70 STATUTE MILES EITHER SIDE OF A LINE FROM 50 EAST NORTHEAST OF SHREVEPORT LOUISIANA TO 30 WEST OF BEAUMONT TEXAS.

REMEMBER...A SEVERE THUNDERSTORM WATCH MEANS CONDITIONS ARE FAVORABLE FOR SEVERE THUNDERSTORMS IN AND CLOSE TO THE WATCH AREA... PERSONS IN THESE AREAS SHOULD BE ON THE LOOK OUT FOR THREATENING WEATHER CONDITIONS AND LISTEN FOR LATER STATEMENTS AND POSSIBLE WARNINGS.

C...A FEW SVR TSTMS WITH HAIL SFC AND ALF TO 2 IN. EXTRM TURBC AND SFC WND GUSTS TO 60 KT. A FEW CBS WITH MAX TOPS TO 480. MEAN WIND VECTOR 24055.

D...TSTMS EXPCD TO INTSFY IN UNSTABLE AIR MASS AND MOV NEWD AT ABT 50 KT.

.DAVID ..

ZZZZZ

MC 172325

BULLETIN - IMMEDIATE BROADCAST REQUESTED TORNADO WATCH NUMBER Ø12 NATIONAL WEATHER SERVICE KANSAS CITY MO 5 25 PM CST TUESDAY FEBRUARY 17 1976

A...THE NATIONAL SEVERE STORMS FORECAST CENTER SAYS THERE IS A POSSIBILITY OF TORNADOES AND SEVERE THUNDERSTORMS WITH LARGE HAIL AND DAMAGING WINDS FOR

MOST OF SOUTHERN AND EAST CENTRAL ARKANSAS A PORTION OF NORTHERN LOUISIANA NORTHERN AND PORTIONS OF WEST CENTRAL MISSISSIPPI AND A MAJOR PORTION OF WEST TENNESSEE

FROM NOW UNTIL TEN P.M.CST THIS TUESDAY EVENING .

THE WATCH AREA IS ALONG AND 45 STATUTE MILES EITHER SIDE OF A INE FROM 35 MILES WEST OF ELDORADO ARKANSAS TO 10 MILES EAST OF JACKSON TENNESSEE.

REMEMBER..A TORNADO WATCH MEANS CONDITIONS ARE FAVORABLE FOR TORNADOES AND SEVERE THUNDERSTORMS IN AND CLOSE TO THE WATCH AREA...PERSONS IN THESE AREAS SHOULD BE ON THE LOOK OUT FOR THREATENING WEATHER CONDITIONS AND LISTEN FOR LATER STATEMENTS AND POSSIBLE WARNINGS.

B...OTHER WATCH INFORMATION ..

THIS TORNADO WATCH REPLACES SEVERE THUNDERSTORM WATCH NUMBER 10 ISSUED AT 0146 PM CST . WATCH NUMBER 10 IS NO LONGER IN EFFECT.

C...TORNADOES AND A FEW SVR TSTMS WITH HAIL SFC AND ALF TO 3 IN. EXTRM TURBC AND SFC WND GUSTS TO 70 KT. SCTD CBS WITH MAX TOPS TO 500. MEAN WIND VECTOR 24055.

D...SOLN CRNTLY EXTNDG FM SW AR THRU NW LA IS EXPCD TO CONT MOVG EWD AT ABT 40K TO INCRS CNVGC INTO TSTM BNDY AREA EXTNDG FM SW AR INTO NW MS.

FEB 17 7 46 PH '76

NNNNIA ZCZC WBC385 WWUS9 KMKC 180138 MKC WW 180138

77777

MKC 180138

BULLETIN - IMMEDIATE BROADCAST REQUESTED TORNADO WATCH NUMBER 13 NATIONAL WEATHER SERVICE KANSAS CITY MO 738 PM CST FEBRUARY 17 1976

A... THE NATIONAL SEVERE STORMS FORECAST CENTER SAYS THERE IS A POSSIBILITY OF TORNADOES AND SEVERE THUNDERSTORMS WITH LARGE HAIL AND DAMAGING WINDS FOR

PORTIONS OF EASTERN TEXAS
PORTIONS OF WEST CENTRAL AND NORTHEASTERN LOUISIANA
EXTREME SOUTHEAST ARKANSAS AND
PORTIONS OF WEST CENTRAL MISSISSIPPI.

FROM 800 PM CST UNTIL 200 AM CST THIS TUESDAY EVENING AND FARLY WEDNESDAY.

THE WATCH AREA IS ALONG AND 45 STATUTE MILES EITHER SIDE OF A LINE FROM 50 MILES SOUTHWEST OF LUFKIN TEXAS TO 20 MILES SOUTHEAST OF GREENWOOD MISSISSIPPI.

REMEMBER. A TORNADO WATCH MEANS CONDITIONS ARE FAVORABLE FOR TORNADOES AND SEVERE THUNDERSTORMS IN AND CLOSE TO THE WATCH AREA. PERSONS IN THESE AREAS SHOULD BE ON THE LOOKOUT FOR THREATENING WEATHER CONDITIONS AND LISTEN FOR LATER STATEMENTS AND POSSIBLE WARNINGS.

B ... OTHER WATCH INFORMATION ..

THIS TORNADO WATCH REPLACES SEVERE THUNDERSTORM WATCH NUMBER 11 ISSUED AT 350 PM CST. WATCH NUMBER 11 WILL NOT BE IN EFFECT AFTER 0800 PM.

C...TORNADOES AND A FEW SVR TSTMS WITH HAIL SFC AND ALF TO 3 IN. EXTRM TURBC AND SFC WND GUSTS TO 70 KT. SCTD CBS WITH MAX TOPS TO 500. MEAN WIND VECTOR 24058.

D...LN TSTMS EXTNOS FM SE AR THRU NCNTRL LA TO ECNTRL TX MOVG SE ABT 20K WHILE SMALL WAVE FRMG NE OF LFK EXPCD TO MOV ALG LN AT 50 TO 60 K.

22222

FEB 18 2 08 AM . 76

MKC 180805

BULLETIN TORNADO WATCH CANCELLATION ISSUED 2 05 AM CST WED FEB 18 1976

THE NATIONAL SEVERE STORMS FORECAST CENTER HAS CANCELLED TORNADO WATCH NUMBER 14 I SUED AT 925 PM CST FOR...

... NORTHEAST AND PORTIONS OF CENTRAL MISSISSIPPI ... NORTHWEST AND A PORTION OF NORTH CENTRAL ALABAMA

... NORTHWEST AND A PORTION OF MIDDLE TENNESSEE ... A MAJOR PORTION OF MEST TENNESSEE THE EASTERN PORTION OF WEST TENNESSEE .

.. OSTBY ..

SOUTHEAST OF NASHVILLE TENNESSEE.

REMEMBER. A TOR NADO WATCH MEANS CONDITIONS ARE FAVORABLE FOR TOR NADOES AND SEVERE THUNDERSTORMS IN AND CLOSE TO THE WATCH AREA. PERSONS IN THESE AREAS SHOULD BE ON THE LOOKOUT FOR THREATENING WEATHER CONDITIONS AND LISTEN FOR LATER STATEMENTS AND POSSIBLE WARNINGS.

B. . . OTHER WATCH INFORMATION . .

THIS TOR NADO WATCH REPLACES TOR NADO WATCH NUMBER 12 ISSUED AT 5 25 PM CST. WATCH NUMBER WILL NOT BE IN EFFECT AFTER 10 00 PM.

C... TOR NADOES AND A FEW SUR TSTMS WITH HAIL SEC AND ALF TO 3
IN. EXTRM TURBC AND SEC WND GUSTS TO 70 KT. SCTD CBS WITH MAX
TOPS TO 560. MEAN WIND VECTOR 23060.

D... SQ N EXT ND G FM W TN TO SE AR TO W CNTRL LA MOVG SE 20 KT

WW059 KMKC 181050 MKC WW 181050

ZZZZZ

MKC 181050

BULLETIN SEVERE THUNDERSTORM WATCH NUMBER 15 NATIONAL WEATHER SERVICE KANSAS CITY MO 450 AM CST WED FEBRUARY 18 1976

A... THE NATIONAL SEVERE STORMS FORECAST CENTER SAYS THERE IS A POSSIBILITY OF SEVERE THUNDERSTORMS WITH LARGE HAIL AND DAMAGING WINDS FOR

A LARGE PORTION OF LOUISIANA A PORTION OF WESTERN MISSISSIPPI A SMALL PORTION OF SOUTHEAST ARKANSAS

FROM 5 00 AM CST UNTIL 10 AM CST THIS WEDNESDAY MORNING.

THE WATCH AREA IS ALONG AND 70 STATUTE MILES EITHER SIDE OF A DIE FROM 10 MILES NORTHWEST OF GREENWOOD MISSIS SIPPI TO 25 MILES SOUTHSOUTHWEST OF LAFYETTE LOUISIANA.

REMEMBER..A SEVERE THUNDERSTORM WATCH MEANS CONDITIONS ARE FAVORABLE FOR SEVERE THUNDERSTORMS IN AND CLOSE TO THE WATCH AREA...PERSONS IN THESE AREAS SHOULD BE ON THE LOOKOUT FOR THREATENING WEATHER CONDITIONS AND LISTEN FOR LATER STATEMENTS AND POSSIBLE WARNINGS.

C... A FEW SVR TSTMS WITH HAIL SFC AND ALF TO 2IN. EXTRM TURBC AND SFC WND GUSTS TO 70 KT. SCTD CBS WITH MAX TOPS TO 450. MEAN WIND VECTOR 23060.

D...SQLN DVLPG AHD OF SFC CDFNT MVG EWD ACRS LA INTO AREA OF HI SFC DEWPNTS.

.. OSTBY ..

NNNN++A
ZC ZC WBC472
WWUS9 K MK C 181445
MKC WW 181445
ZZZZZ
MK C 181445

424 d 50°66 all Powers FEB 18 1458'66

lel less RK

BULLETIN
SEVERE THUNDERSTORM WATCH NUMBER 16
NATIONAL WEATHER SERVICE KANSAS CITY MO
8 45 AM CST WED FEB 18 1976

A...THE NATIONAL SEVERE STORMS FORECAST CENTER SAYS THERE IS A POSSIBILITY OF SEVERE THUNDERSTORMS WITH LARGE HAIL AND DAMAGING WINDS FOR

A LARGE PORTION OF ALABAMA

A PORTION OF SOUTHERN MISSISSIPPI

A SMALL PORTION OF SOUTHERN TENNESSEE AND

A SMALL PORTION OF NORTHWEST GEORGIA

FROM 8 45 AM CST UNTIL 1 PM CST THIS WEDNESDAY MORNING AND EARLY AFTERNOON.

THE WATCH AREA IS ALONG AND 70 STATUTE MILES EITHER SIDE OF A LINE FROM 30 MILES NORTHWEST OF ROME GEORGIA TO 20 MILES SOUTH EAST OF HATTIESBURG MISSISSIPPI.

REMEMBER..A SEVERE THUNDERSTORM WATCH MEANS CONDITIONS ARE FAVORABLE FOR SEVERE THUNDERSTORMS IN AND CLOSE TO THE WATCH AREA...P ERSONS IN THESE AREAS SHOULD BE ON THE LOOK OUT FOR THREATENING WEATHER CONDITIONS AND LISTEN FOR LATER STATEMENTS AND POSSIBLE WARNINGS.

B...OTHER WATCH INFORMATION ...

THIS SEVERE THUNDERSTORM WATCH REPLACES SEVERE THUNDERSTORM WATCH NUMBER 15 ISSUED AT 4 50 AM CST. WATCH NUMBER 15 IS NO LONGER IN EFFECT.

C...A FEW SVR TSTMS WITH HAIL SFC AND ALF TO 1 IN. EXTRM TURBO AND SFC WND GUSTS TO 65 KT. A FEW CBS WITH MAX TOPS TO 480. MEAN WIND VECTOR 22060.

D...LN OF TSTMS MOVG EWD AT ABT 40 KT AS CELLS MOV NEWD AT ABT 60 KT.

DAVID.

14A ZCZC WBC551 WWUS9 K MKC 182320 MK C WW 182320

72.7.7.7

MK C 182320

BULLETIN
TORNADO WATCH CANCELLATION
ISSUED 6.20 PM EST WED FEB 18 1976.

THE NATIONAL SEVERE STORMS FORECAST CENTER HAS CANCELLED TORNADO WATCH NUMBER 17 ISSUED AT 1.38 PM EST WED FEB 18 1976 FOR A PORTION OF NORTHERN GEORGIA... A PORTION OF SOUTH CAROLINA... PORTIONS OF WESTERN AND CENTRAL NORTH CAROLINA APORTION OF SOUTHWEST VIRGINIA... AND THE EXTREME EASTERN PORTION OF TENNESSEE.

... GALWAY ...

WATCH AREA...PERSONS IN THESE AREAS SHOULD BE ON THE LOOK OUT FOR THREATENING WEATHER CONDITIONS AND LISTEN FOR LATER STATEMENTS AND POSSIBLE WARNINGS.

B...OTHER WATCH INFORMATION ..

THIS TORNADO WATCH REPLACES SEVERE THUNDERSTORM WATCH NUMBER 16 ISSUED AT 8.45 AM CST. WATCH NUMBER 16 WILL NOT BE IN EFFECT AFTER 2 PM EST.

C...TORNADOES AND A FEW SVR TSTMS WITH HAIL SFC AND ALF TO 1 IN. EXTRM TURBC AND SFC WND GUSTS TO 65 KT. SCTD CBS WITH MAX DPS TO 400. MEAN WIND VECTOR 24050.

D...STG TSTMS EXPCD TO CONT AS AMS OVR SRN APPALACHIANS DESTABILIZES AS WARM MOIST AIR IS DRAWN NWD.

ZZZZZ

FEB 20 21 42 66

MK C 202137

BULLETIN - IMMEDIATE BROADCAST REQUESTED TORNADO WATCH NUMBER 18 NATIONAL WEATHER SERVICE KANSAS CITY MO 3.37 PM CST FRI FEB 20 1976

A...THE NATIONAL SEVERE STORMS FORECAST CENTER SAYS THERE IS A POSSIBILITY OF TORNADOES AND SEVERE THUNDERSTORMS WITH LARGE HAIL AND DAMAGING WINDS FOR

A PORTION OF CENTRAL AND EASTERN OKLAHOMA A SMALL PORTION OF NORTH CENTRAL TEXAS.

FROM 5.00 PM CST UNTIL 11.00 PM CST THIS FRIDAY EVENING.

THE WATCH AREA IS ALONG AND 60 STATUTE MILES EITHER SIDE OF A INE FROM 20 MILES WEST SOUTHWEST SHERMAN TEXAS TO 15 MILES NORTH TULSA OKLAHOMA.

REMEMBER..A TORNADO WATCH MEANS CONDITIONS ARE FAVORABLE FOR TORNADOES AND SEVERE THUNDERSTORMS IN AND CLOSE TO THE WATCH AREA...PERSONS IN THESE AREAS SHOULD BE ON THE LOOK OUT FOR THREATENING WEATHER CONDITIONS AND LISTEN FOR LATER STATEMENTS AND POSSIBLE WARNINGS.

C...TORNADOES AND A FEW SVR TSTMS WITH HAIL SFC AND ALF TO 21/2 IN. EXTRM TURBC AND SFC WND GUSTS TO 70 KT. SCTD CBS WITH MAX TOPS TO 530. MEAN WIND VECTOR 24055.

D...LN TSTMS FRMG CRNTLY OVR ECNTRL OK IS EXPCD TO INTSFY AND DVLP SWD INTO NCNTRL TX AS IT MOVS EWD ABT 30 TO 40 K.

.. MAGOR ..

ZZZZZ

MKC 202345

FEB 20 5 49 PM '76

BULLETIN - IMMEDIATE BROADCAST REQUESTED TORNADO WATCH NUMBER 19 NATIONAL WEATHER SERVICE KANSAS CITY MO 5.45 PM CST FEBRUARY 20 1976

A... THE NATIONAL SEVERE STORMS FORECAST CENTER SAYS THERE IS A POSSIBILITY OF TORNADOES AND SEVERE THUNDERSTORMS WITH LARGE HAIL AND DAMAGING WINDS FOR

PORTIONS OF SOUTHERN AND CENTRAL MISSOURI EXTREME NORTHWEST ARKANSAS EXTREME SOUTHEAST KANSAS NORTHEAST OKLAHOMA

FROM 7.00 PM CST UNTIL 1.00 AM CST THIS FRIDAY EVENING.

THE WATCH AREA IS ALONG AND 70 STATUTE MILES EITHER SIDE OF A NE FROM 15 MILES NORTH OF TULSA OKLAHOMA TO 60 MILES EAST-NORTHEAST OF VICHY MI SOURI.

REMEMBER.. A TORNADO WATCH MEANS CONDITIONS ARE FAVORABLE FOR TORNADOES AND SEVERE THUNDERSTORMS IN AND CLOSE TO THE WATCH AREA... PERSONS IN THESE AREAS SHOULD BE ON THE LOOKOUT FOR THREATENING WEATHER CONDITIONS AND LISTEN FOR LATER STATEMENTS AND POSSIBLE WARNINGS.

B... OTHER WATCH INFORMATION ..

CONTINUE TORNADO WATCH NUMBER 18.

C...TORNADOES AND A FEW SVR TSTMS WITH HAIL SFC AND ALF TO 13/4 IN. EXTRM TURBC AND SFC WND GUSTS TO 70 KT. SCTD CBS WITH MAX TOPS TO 550. MEAN WIND VECTOR 24045.

D...LN TSTMS NR TUL TO ADM MOVG EWD ABT 20 KTS DVLPG NWD AND NEWD.

E... OTR TSTMS. CONT RMNDR AC ISSUED AT 202100Z.

... GALWA



ZCZC WBC921 WWUS9 KMKC 210300 MKC WW 210300

77777

MKC 210300

BULLETIN - IMMEDIATE BROADCAST REQUESTED TORNADO WATCH NUMBER 20 NATIONAL WEATHER SERVICE KANSAS CITY MO 9.00 PM CSTT FEBRUARY 20 1976

A... THE NATIONAL SEVERE STORMS FORECAST CENTER SAYS THERE IS A POSSIBILITY OF TORNADOES AND SEVERE THUNDERSTORMS WITH LARGE HAIL AND DAMAGING WINDS FOR

PORTIONS OF NORTHERN AND CENTRAL ARKANS AS PORTIONS OF SOUTHEAST MISSOURI

FROM 9.30 PM CST UNTIL 3.00 AM CST THIS FRIDAY EVENING AND EARLY SATURDAY MORNING.

THE WATCH AREA IS ALONG AND 60 STATUTE MILES EITHER SIDE OF A LINE FROM 40 MILES SOUTH OF FORT SMITH ARKANS AS TO 45 MILES NORTH OF JONESBORO ARKANS AS.

REMEMBER.. A TORNADO WATCH MEANS CONDITIONS ARE FAVORABLE FOR TORNADOES AND SEVERE THUNDERSTORMS IN AND CLOSE TO THE WATCH AREA...PERSONS IN THESE AREAS SHOULD BE ON THE LOOKOUT FOR THREATENING WEATHER CONDITIONS AND LISTEN FOR LATER STATEMENTS AND POSSIBLE WARNINGS.

B... OTHER WATCH INFORMATION ..

THIS TORNADO WATCH REPLACES TORNADO WATCH NUMBER 18 ISSUED AT 3.37 PM CST. WATCH NUMBER 18 WILL NOT BE IN EFFECT AFTER 9.30 PM.

C...TORNADOES AND A FEW SVR TSTMS WITH HAIL SFC AND ALF TO 13/4 IN. EXTRM TURBC AND SFC WND GUSTS TO 70 KT. SCTD CBS WITH MAX PS TO 500. MEAN WIND VECTOR 24045.

D...LN TSTMS NR JLN 20 E MLC TO 40 E DAL MOVG EWD ABT 20 KTS. SOME ALCTN EXPCD NRN PTN LN NXT TWO HRS.

E...OTR TSTMS. CONT RMNDR AC ISSUED AT 202100Z.

... GALWAY ...

NNNN

424 4 SUCA

FEB 21 0 8 87 166

FEB 21 11 11 07 66

MWW RK 8082

14A ZCZC WBC954 WWU59 KMKC 210802 MKC WW 210802

ZZZZZ

MK C 21 080 2

BULLETIN - IMMEDIATE BROADCAST REQUESTED TORNADO WATCH NUMBER 21 NATIONAL WEATHER SERVICE KANSAS CITY MO 202 AM CST SAT FEB 21 1976

A...THE NATIONAL SEVERE STORMS FORECAST CENTER SAYS THERE IS A POSSIBILITY OF TORNADOES AND SEVERE THUNDERSTORMS WITH LARGE HAIL AND DAMAGING WINDS FOR

A PORTION OF SOUTHEAST MISSOURI A PORTION OF NORTHEAST ARKANSAS MOST OF WEST TENNESSEE A PORTION OF WESTERN KENTUCKY AND A PORTION OF SOUTHERN ILLINOIS

FROM 2 AM CST UNTIL 7 AM CST THIS SATURDAY MORNING.

THE WATCH AREA IS ALONG AND 70 STATUTE MILES EITHER SIDE OF A LINE FROM 60 MILES NORTH OF CAPE GIRARDEAU MISSOURI TO MEMPHIS TENNESSEE

REMEMBER...A TORNADO WATCH MEANS CONDITIONS ARE FAVORABLE FOR TORNADOES AND SEVERE THUNDERSTORMS IN AND CLOSE TO THE WATCH AREA...PERSONS IN THESE AREAS SHOULD BE ON THE LOOK OUT FOR THREATENING WEATHER CONDITIONS AND LISTEN FOR LATER STATEMENTS AND POSSIBLE WARNINGS.

B...OTHER WATCH INFORMATION ..

THIS TORNADO WATCH REPLACES TORNADO WATCH NUMBER 20 ISSUED AT 9 PM CST. WATCH NUMBER 20 WILL NOT BE IN EFFECT AFTER 2 AM CST.

C...TORNADOES AND A FEW SVR TSTMS WITH HAIL SFC AND ALF TO 1 N. EXTRM TURBC AND SFC WND GUSTS TO 65 KT. SCTD CBS WITH MAX TOPS TO 450. MEAN WIND VECTOR 22045.

D...LN OF TSTMS MOVG EWD AT ABT 40 KT THRU THE WATCH. CELLS MOVG NEWD AT ABT 45 KT.

..DAVID ..

11A ZCZC WBC027 WWUS9 K MK C 211 644 MK C WW 21 1644 FEB 21 16 47 AM '76

ZZZZZ

MK C 211 644

BULLETIN - IMMEDIATE BROADCAST REQUESTED TORNADO WATCH NUMBER 22 NATIONAL WEATHER SERVICE KANSAS CITY MO 1044 AM CST SAT. FEB. 21ST 1976

A...THE NATIONAL SEVERE STORMS FORECAST CENTER SAYS THERE IS A POSSIBILITY OF TORNADOES AND SEVERE THUNDERSTORMS WITH LARGE HAIL AND DAMAGING WINDS FOR

THE NORTHEAST PORTION OF SOUTHEASTERN LOUISIANA PORTIONS OF SOUTHERN AND MOST OF EASTERN MISSISSIPPI WEST CENTRAL AND MOST OF NORTHERN ALABAMA AND A SMALL PORTION OF MIDDLE TENNESSEE

FROM NOW UNTIL 330 PM CST THIS SATURDAY MORNING AND AFTERNOON.

THE WATCH AREA IS ALONG AND 45 STATUTE MILES EITHER SIDE OF A LINE FROM 45 MILES SOUTH OF MCCOMB MISSISSIPPI TO 35 MILES NORTHWEST OF HUNTSVILLE ALABAMA.

REMEMBER..A TORNADO WATCH MEANS CONDITIONS ARE FAVORABLE FOR TORNADOES AND SEVERE THUNDERSTORMS IN AND CLOSE TO THE WATCH AREA...PERSONS IN THESE AREAS SHOULD BE ON THE LOOK OUT FOR THREATENING WEATHER CONDITIONS AND LISTEN FOR LATER STATEMENTS AND POSSIBLE WARNINGS.

C...TORNADOES AND A FEW SVR TSTMS WITH HAIL SFC AND ALF TO TWO IN. EXTRM TURBC AND SFC WND GUSTS TO 70 KT. SCTD CBS WITH MAX TOPS TO 550. MEAN WIND VECTOR 24545.

D...ISOLD TSTM CELLS FRMG IN SE LA ARE EXPCD TO MOV RAPIDLY NEWD ALG AND E OF LN OF TSTMS WHICH CRNTLY EXTNDS FM MIDDL TN TO LA AND MOVS EWD ABT 25K.

ZCZC WBC046 WWUS9 KMKC 211840 MKC WW 211840

FEB 21 12 55 PM . 76

ZZZZZ

MKC 2 1184 a

BULLETIN - IMMEDIATE BROADCAST REQUESTED TOR NADO WATCH NUMBER 23 NATIONAL WEATHER SERVICE KANSAS CITY MO 1240 PM CST SAT. FEB 21ST 1976

A.. THE NATIONAL SEVERE STORMS FORECAST CENTER SAYS THERE IS A POSSIBILITY OF TORNADOES AND SEVERE THUNDERSTORMS WITH LARGE HAIL AND DAMAGING WINDS FOR

SOUTHEAST MISSISSIPPI AND SOUTHWEST AND MOST OF CENTRAL ALABAMA

FROM ONE PM. CST UNTIL SIX PM. CST THIS SATURDAY AFTER NOON AND EVENING.

THE WATCH AREA IS ALONG AND 60 STATUTE MILES EITHER SIDE OF A LINE FROM BILOXI MISSISSIPPI TO GADSDEN ALABAMA.

REMEMBER.. A TORNADO WATCH MEANS CONDITIONS ARE FAVORABLE FOR TORNADOES AND SEVERE THUNDERSTORMS IN AND CLOSE TO THE WATCH AREA.. PERSONS IN THESE AREAS SHOULD BE ON THE LOOKOUT FOR THREATENING WEATHER CONDITIONS AND LISTEN FOR LATER STATEMENTS AND POSSIBLE WARNINGS.

B. . . OTHER WATCH INFORMATION . .

THIS TORNADO WATCH REPLACES TORNADO WATCH NUMBER 22 ISSUED AT 1044 AM CST. WATCH NUMBER 22 WILL NO LONGER BE IN EFFECT AFTER ONE P.M. CST.

C... TOR NADOES AND A FEW SVR TSTMS WITH HAIL SFC AND ALF TO TWO IN. EXTRM TURBC AND SFC WND GUSTS TO 70 KT. SCTD CBS WITH MAX TOPS TO 550. MEAN WIND VECTOR 24545.

D. . . SQL N CR NTLY EXT NDG FM NW AL TO SE MS CONTS TO MOV EWD AT 25 K WITH ISOLD CELLS FRMG NEAR GULF COAST AND MOVG NEWD 40 K.

NNNN AGIN PLEASE GARBLED HERE

FEB 21 5 32 PH . 76

ZCZC WBC077 WWUS9 KMKC 212325 MKC WW 212325

ZZZZZ

MKC 212325

BULLETIN SEVERE THUNDERSTORM WATCH CANCELLATION ISSUED 5.25 PM SATURDAY FEBRUARY 21 1976.

THE NATIONAL SEVERE STORMS FORECAST CENTER HAS CANCELLED SEVERE THUNDERSTORM WATCH NUMBER 24 ISSUED AT 3.22 PM THIS SATURDAY AFTERNOON AND EVENING FOR...

MOST OF SOUTHERN AND PORTIONS OF EAST CENTRAL ALABAMA PORTIONS OF SOUTHEWEST AND WEST CENTRAL GEORGIA.

.. HALES...

WATCH AREA. . PERSONS IN THESE AREAS SHOULD BE UN THE LOOKOUT FOR THREATENING WEATHER CONDITIONS AND LISTEN FOR LATER STATEMENTS AND POSSIBLE WARNINGS.

B. . . OTHER WATCH INFORMATION . .

THIS SEVERE THUNDERSTORM WATCH REPLACES TORNADO WATCH NUMBER 23 ISSUED AT 1240 PM CST. WATCH NUMBER 23 WILL NOT BE IN EFFECT AFTER 4 PM CST.

C.. A FEW SVR TSTMS WITH HAIL SFC AND ALF TO TWOH IN. EXTRM TURBC AND SFC WND GUSTS TO 65 KT. A FEW CBS WITH MAX TOPS TO 500. MEAN WIND VECTOR 24545.

D. . . SQ! N CRNTLY EXTNOG FM NCNTRL GA THRU SCNTRL AL TO GULF

.. MAGOR. .

11A ZC ZC WBCØ65 WWUS9 K MKC Ø4172Ø MK C WW Ø4172Ø

77.777

MK C 041 720

BULLETIN - IMMEDIATE BROADCAST REQUESTED TORNADO WATCH NUMBER 25 NATIONAL WEATHER SERVICE KANSAS CITY MO 11 20 AM CST THU MARCH 4 1975 1976

A...THE NATIONAL SEVERE STORMS FORECAST CENTER SAYS THERE IS A POSSIBILITY OF TORNADOES AND SEVERE THUNDERSTORMS WITH LARGE HAIL AND DAMAGING WINDS FOR

.. PORTIONS OF NORTH CENTRAL AND NORTHEAST TEXAS .. PORTIONS OF SOUTH CENTRAL AND EASTERN OKLAHOMA

FROM 12 NOON CST UNTIL 5 00 PM CST THIS THURSDAY AFTERNOON.

THE WATCH AREA IS ALONG AND 70 STATUTE MILES EITHER SIDE OF A LINE FROM 60 MILES SOUTH SOUTHWEST OF FT WORTH TEXAS TO 70 MILES NORTH NORTHEAST OF MACALESTER OKLAHOMA.

REMEMBER..A TORNADO WATCH MEANS CONDITIONS ARE FAVORABLE FOR TORNADOES AND SEVERE THUNDERSTORMS IN AND CLOSE TO THE WATCH AREA...PERSONS IN THESE AREAS SHOULD BE ON THE LOOK OUT FOR THREATENING WEATHER CONDITIONS AND LISTEN FOR LATER STATEMENTS AND POSSIBLE WARNINGS.

C...TORNADOES AND A FEW SVR TSTMS WITH HAIL SFC AND IN. EXTRM TURBC AND SFC WND GUSTS TO 70 KT. SCTP TOPS TO 520. MEAN WIND VECTOR 22050.

D... RPD INCRS IN TSTM ACTVY EXPCD AHD DRY LN IN MO UNSTBL AMS.

.. WILSON ..

NNNN↓↓A ZC ZC WBCØ66 WWUS9 K MK C Ø41722 MK C WW Ø41722

77777

MAR 4 17 28 66

MK C Ø41722

BULLETIN - IMMEDIATE BROADCAST REQUESTED TORNADO WATCH NUMBER 26 NATIONAL WEATHER SERVICE KANSAS CITY MO 11 22 AM CST THURS MARCH 4 1976

A...THE NATIONAL SEVERE STORMS FORECAST CENTER SAYS THERE IS A POSSIBILITY OF TORNADOES AND SEVERE THUNDERSTORMS WITH LARGE HAIL ND DAMAGING WINDS FOR

NORTHEAST OK LAHO MA
EXTREME NORTHWEST ARKANSAS
EXTREME SOUTHEAST KANSAS
PORTIONS OF SOUTHWEST CENTRAL AND NORTHEAST MISSOURI

FROM 12 30 PM UNTIL 6 00 PM CST THIS THURSDAY AFTERNOON.

THE WATCH AREA IS ALONG AND 70 STATUTE MILES EITHER SIDE OF A LINE FROM 40 MILES SOUTHEAST OF TULSA OKLAHOMA TO 35 MILES SOUTHEAST OF KIRKSVILLE MISSOURI.

REMEMBER..A TORNADO WATCH MEANS CONDITIONS ARE FAVORABLE FOR TORNADOES AND SEVERE THUNDERSTORMS IN AND CLOSE TO THE WATCH AREA...PERSONS IN THESE AREAS SHOULD BE ON THE LOOK OUT FOR THREATENING WEATHER CONDITIONS AND LISTEN FOR LATER STATEMENTS AND POSSIBLE WARNINGS.

C...TORNADOES AND A FEW SVR TSTMS WITH HAIL SFC AND ALF TO 2 IN. EXTRM TURBC AND SFC WND GUSTS TO 70 KT. SCTD CBS WITH MAX TOPS TO 550. MEAN WIND VECTOR 22050.

D...TSTMS EXPCD TO INTNSFY ALG FNT AS SFC LOW IN NE OKLA MOVES NEWD.

..WILSON ..

WNNNTTA ZC ZC WBC110 WUS9 K M C 042055 KC WW 042055

ZZZZZ

MAR 4 21 01°66

MKC 042055

BULLETIN - IMMEDIATE BROADCAST REQUESTED TORNADO WATCH NUMBER 27 NATIONAL WEATHER SERVICE KANSAS CITY MO 2 55 PM CST THU MARCH 4 1976

A... THE NATIONAL SEVERE STORMS FORECAST CENTER SAYS THERE IS A POSSIBILITY OF TORNADOES AND SEVERE THUNDERSTORMS WITH LARGE HAIL AND DAMAGING WINDS FOR

- .. SOUTHEAST IOWA ..
- .. EXTREME NORTHEAST MISSOURI ..
- .. MOST OF NORTHERN ILLINOIS ...

FROM 4 00 PM CST UNTIL 10 00 PM CST THIS THURSDAY AFTERNOON AND

HE WATCH AREA IS ALONG AND 60 STATUTE MILES EITHER SIDE OF A THE FROM 50 MILES SOUTH OF OTTUMWA IOWA TO CHICAGO ILLINOIS ... NIGHT .

REMEMBER . . A TORNADO WATCH MEANS CONDITIONS ARE FAVORABLE FOR TORNADOES AND SEVERE THUNDERSTORMS IN AND CLOSE TO THE WATCH AREA ... PERSONS IN THESE AREAS SHOULD BE ON THE LOOK OUT FOR THREATENING WEATHER CONDITIONS AND LISTEN FOR LATER STATEMENTS AND POSSIBLE WARNINGS.

C .. . TORNADOES AND A FEW SVR TSTMS WITH HAIL SFC AND ALF TO 1 1/2 IN. EXTRM TURBC AND SEC WND GUSTS TO 60 KT. SCTD CBS WITH MAX TOPS TO 480. MEAN WIND VECTOR 22040.

D...TSTMS EXPCD TO INCRS VCNTY OF STG WRM FNT AS SERIES OF MESO LOWS MOVE NEWD ALG FNT.

E...OTR TSTMS..CONT WW NR 25 AND 26.

14 ZCZC WBC136 WWUS9 KMKC COR 042300 MKC WW COR 042300

MAR 4 5 21 PM . 76

77777

MKC 042300

BULLETIN - IMMEDIATE BROADCAST REQUESTED NATIONAL WEATHER SERVICE KANSAS CITY NO 5.00 PM CST THUR MARCH 4 1976

A... THE NATIONAL SEVERE STORMS FORECAST CENTER SAYS THERE IS A AND DAMAGING WINDS FOR

.. NORTH CENTRAL ANS NORTH EAST ARKANSAS..
SOUTHEAST MISSOURI... MOST OF SOUTHERN ILLINOIS.
FROM CURRENT UNTIL 11.00 PM CST THIS THRUSDAY AFTERNOON AND

THE WATCH AREA IS ALONG AND 70 STATUTE MILES EITHER SIDE OF A LINE FROM 50 STATUTE MILES NORTHWEST OF LITTLE ROCK ARKANSAS TO

REMEMBER. A TORNADO WATCH MEANS CONDITIONS ARE FAVORABLE FOR TORNADOES AND SEVERE THUNDERSTORMS IN AND CLOSE TO THE WATCH AREA. PERSONS IN THESE AREAS SHOULD BE ON THE FOR LATER STATEMENTS AND POSSIBLE WARNINGS.

B ... OTHER WATCH INFORMATION ..

THIS TORNADO WATCH REPLACES TORNADO WATCH NUMBER 26 ISSUED AT 11.22 AM CST. WATCH NUMBER 26 IS NO

C... TOR MADOES AND A FEW SVR ISTMS WITH HAIL SEC AND ALF TO 11/2 IN. EXTRM TURBE AND SEC WND GUSTS TO 65 KT. SCTD CRS WITH MAX TOPS TO 450. MEAN WIND VECTOR 22040.

D... LN TSTMS FM NR UIN TBN FYV CONTG TO MOV EWD AND SEWD 20-25KT. E...OTR TSTMS CONT WW 27. ... GAL WAY ...

ZCZC WBC768 WBC768 WBS9 KMKC 081622 WW 081622

MAR 8 16 31 66

77777

MKC 081622

BULLETIN - IMMEDIATE BROADCAST REQUESTED TORNADO WATCH NUMBER 29 NATIONAL WEATHER SERVICE KANSAS CITY MO 10-22 AM CST MONDAY MARCH 8 1976.

A... THE NATIONAL SEVERE STORMS FORECAST CENTER SAYS THERE IS A POSSIBILITY OF TORNADOES AND SEVERE THUNDERSTORMS WITH LARGE HAIL AND DAMAGING WINDS FOR

A SMALL PORTION OF SOUTHEAST TEXAS...
A LARGE PORTION OF LOUISIANA...
AND A PORTION OF SOUTHWEST MISSIS SIPPI...

FROM NOON CST UNTIL 6 PM CST THIS MONDAY AFTERNOON.

THE WATCH AREA IS ALONG AND 70 STATUTE MILES EITHER SIDE OF A LINE FROM 60 STATUTE MILES SOUTH OF LUFKIN TEXAS TO MC COMB MISSIPPI.

REMEMBER.. A TORNADO WATCH MEANS CONDITIONS ARE FAVORABLE FOR TORNADOES AND SEVERE THUNDERSTORMS IN AND CLOSE TO THE WATCH AREA... PERSONS IN THESE AREAS SHOULD BE ON THE LOOKOUT FOR THREATENING WEATHER CONDITIONS AND LISTEN FOR LATER STATEMENTS AND POSSIBLE WARNINGS.

C...TORNADOES AND A FEW SVR TSTMS WITH HAIL SFC AND ALF TO 2 IN. EXTRM TURBC AND SFC WND GUSTS TO 65 KT. SCTD CBS WITH MAX TOPS TO 500. MEAN WIND VECTOR 23030.

D...TSTMS EXPCD TO INTSFY VCNTY OF WARM FRONT AHEAD OF STC LOW. TSTMS MOVG NEWD AT ABT 35 KT.

E...OTR TSTMS... INTS TSTMS LKLY IN COOL AIR MAS S NRN LA AND SRN ARK WITH HAIL AND GUSTY SFC WNDS.

.. DAVID ..

MAR 8 33_{16 PH} •76

TTA ZC ZC WBC821 WWUS9 K MK C Ø82311 MK C WW Ø82311

ZZZZZ

MK C Ø82311

BULLETIN - IMMEDIATE BROADCAST REQUESTED TORNADO WATCH NUMBER 30 NATIONAL WEATHER SERVICE KANSAS CITY MO 5.11 PM CST MON MARCH 8 1976

A...THE NATIONAL SEVERE STORMS FORECAST CENTER SAYS THERE IS A POSSIBILITY OF TORNADOES AND SEVERE THUNDERSTORMS WITH LARGE HAIL AND DAMAGING WINDS FOR

PORTIONS OF SOUTHERN MISSISSIPPI A PORTION OF SOUTHEAST LOUISIANA A PORTION OF NORTHWEST FLORIDA AND A LARGE PORTION OF SOUTHERN ALABAMA

FROM NOW UNTIL 9 PM CST THIS MONDAY EVENING.

THE WATCH AREA IS ALONG AND 70 STATUTE MILES EITHER SIDE OF A LINE FROM 35 STATUTE MILES SOUTH SOUTHEAST OF MCCOMB MISSISSIPPI TO 35 STATUTE MILES EAST NORTHEAST OF TROY ALABAMA.

REMEMBER..A TORNADO WATCH MEANS CONDITIONS ARE FAVORABLE FOR TORNADOES AND SEVERE THUNDERSTORMS IN AND CLOSE TO THE WATCH AREA...PERSONS IN THESE AREAS SHOULD BE ON THE LOOK OUT FOR THREATENING WEATHER CONDITIONS AND LISTEN FOR LATER STATEMENTS AND POSSIBLE WARNINGS.

B...OTHER WATCH INFORMATION ..

THIS TORNADO WATCH REPLACES TORNADO WATCH NUMBER 29 ISSUED AT 10.22 AM CST. WATCH NUMBER 29 IS NO LONGER IN EFFECT.

C...TORNADOES AND A FEW SVR TSTMS WITH HAIL SFC AND ALF TO 1
IN. EXTRM TURBC AND SFC WND GUSTS TO 70 KT. SCTD CBS WITH MAX
TOPS TO 500. MEAN WIND VECTOR 24035.

WHILE WRM FNT VCNTY LUL MOB CEW WL MOV NWD TO CNVG WITH SOLN.

E...OTR TSTMS .. ISOLD TSTM ACTVTY IN SW LA WILL CONT POT ISOLD SVR NXT 3 HRS.

TA ZCZC WBC893 WWUS9 KMKC 091045 MKC WW 091045

MAR 9 10 53°66

77777

MKC 091045

BULLETIN - IMMEDIATE BROADCAST REQUESTED TORNADO WATCH NUMBER 31 NATIONAL WEATHER SERVICE KANSAS CITY MO 5 45 AM EST TUESDAY MARCH 9 1976

A...THE NATIONAL SEVERE STORMS FORECAST CENTER SAYS THERE IS A POSSIBILITY OF TORNADOES AND SEVERE THUNDERSTORMS WITH LARGE HAIL AND DAMAGING WINDS FOR

... EXTREME SOUTHERN GEORGIA...

... PORTIONS OF NORTHERN FLORIDA...

FROM 6 00 AM EST UNTIL 10 00 AM EST THIS TUESDAY MORNING.

THE WATCH AREA IS ALONG AND 60 STATUTE MILES EITHER SIDE OF A LINE FROM 30 MILES SOUTHWEST OF TALLAHASSEE FLORIDA TO 30 MILES NORTHEAST OF JACKSONVILLE FLORIDA.

REMEMBER..A TORNADO WATCH MEANS CONDITIONS ARE FAVORABLE FOR TORNADOES AND SEVERE THUNDERSTORMS IN AND CLOSE TO THE WATCH AREA...PERSONS IN THESE AREAS SHOULD BE ON THE LOOKOUT FOR THREATENING WEATHER CONDITIONS AND LISTEN FOR LATER STATEMENTS AND POSSIBLE WARNING.

C...TORNADOES AND A FEW SVR TSTMS WITH HAIL SFC AND ALF TO I IN. EXTRM TURBC AND SFC WND GUSTS TO 60 KT. SCTD CBS WITH MAX TOPS TO 500. MEAN WIND VECTOR 25040.

D...STG TSTM ACTVY INCDC BY STLT AND RADAR MOVG INTO WATCH AREA AHD SFC MESO LOW

NNNN

ALL ZCZC WBC319 WWUS9 K MK C 120103 MK C WW 120103

ZZZZZ

MKC 120103

BULLETIN TORNADO WATCH CANCELLATION ISSUED 7 03 PM CST THU MAR 11 1976

THE NATIONAL SEVERE STORMS FORECAST CENTER HAS CANCELLED TORNADO WATCH NUMBER 32 ISSUED AT 2 30 PM CST THIS THURSDAY AFTERNOON AND EVENING FOR ... A LARGE PORTION OF WEST AND CENTRAL OKLAHOMA AND A PORTION OF SOUTH CENTRAL KANSAS.

NNNN

REMEMBER. A LONGON THUNDERSTURMS IN AND SEVERE THUNDERSTURMS IN AND SEVERE THUNDERSTURMS IN AND BE ON THE WATCH AREA. PERSONS IN THESE AREAS SHOULD BE ON THE LOOK OUT FOR THREATENING WEATHER CONDITIONS AND LISTEN FOR LATER STATEMENTS AND POSSIBLE WARNINGS.

C...TORNADOES AND A FEW SVR TSTMS WITH HAIL SFC AND ALF TO ONE IN. EXTRM TURBC AND SFC WND GUSTS TO 60 KT. SCTD CBS WITH MAX TOPS TO 450. MEAN WIND VECTOR 24050.

D... SQLN XPCTD TO FRM ALG W EDG OF WW AND MV EWD ABT 30-40 KT.

E...OTR TSTMS...WW MAY BE RORD THIS EVE FOR PTNS NRN KS AND NW MO ALG WRM FNT AHD OF SFC LO.

.. USTBY ..

NNNN++ A

Z CZ C WB 0449 WWU 59 KMK C 12 19 55 MKC WW 12 19 55

ZZZZZ

MKC 12 19 55

BULLETIN
SEVERE THUNDERSTORM WATCH NUMBER 33
NAT IO NAL WEATHER SERVICE KANSAS CITY MO
1.55 PM CST FRI MAR 12 1976

OSSIBILITY OF SEVERE THUNDERSTORMS WITH LARGE HAIL
AND DAMAGING WINDS FOR

MOST OF EASTERN ILLINOIS A MAJOR PORTION OF INDIANA EXCEPT THE SOUTH SOUTHWEST AND SOUTH CENTRAL LOWER MICHIGAN AND A PORTION OF NORTHWEST OHIO

FROM NOW UNTIL 5 PM CST THIS FRIDAY AFTER NOON.

THE WATCH AREA IS ALONG AND 80 STATUTE MILES NORTH AND SOUTH OF A LINE FROM 20 STATUTE MILES SOUTH OF CHAMPAIGN ILLINOIS TO 35 STATUTE MILES SOUTH SOUTHEAST OF JACKSON MICHIGAN.

REMEMBER. A SEVERE THUNDERSTORM WATCH MEANS CONDITIONS ARE FAVORABLE FOR SEVERE THUNDERSTORMS IN AND CLOSE TO THE WATCH AREA. PERSONS IN THESE AREAS SHOULD BE ON THE LOOKOUT FOR THREATENING WEATHER CONDITIONS AND LISTEN FOR LATER STATEMENTS AND POSSIBLE WARNINGS.

C.. A FEW SVR TSTMS WITH HAIL SFC AND ALF TO 1 IN EXTRM TURBO AND SFC WND GUSTS TO 60 KT. A FEW CBS WITH MAX TOPS TO 400. MEAN WIND VECTOR 24050.

... SOLN FRMG IN ERN IL EXPCD TO MOV RPDLY EWD AT 40-50 KTS.

E...OTR TSTMS...ACTVTY BEING MONITORED IN CHTRL MS FOR PSBL INTENSIFICATION LTR THIS AFT N.

MAC 122027 ZCZC WBC451 WWUS9 KMKC 122027 MKC WW 122027

Mar 12 2 35 PM '76

77777

MKC 122027

BULLETIN - IMMEDIATE BROADCAST REQUESTED TORNADO WATCH NUMBER 34 NATIONAL WEATHER SERVICE KANSAS CITY MO 2.27 PM CST FRI MAR 12 1976

A... THE NATIONAL SEVERE STORMS FORECAST CENTER SAYS THERE IS A POSSIBILITY OF TORNADOES AND SEVERE THUNDERSTORMS WITH LARGE HAIL AND DAMAGING WINDS FOR

A PORTION OF NORTHEAST LOUISIANA
PORTIONS OF CENTRAL MISSISSIPPI
AND PORTIONS OF NORTHWEST AND NORTH CENTRAL ALABAMA.

FROM 3.00 PM CST UNTIL 7.00 PM CST THIS FRIDAY AFTERMOON AND EVENING.

THE WATCH AREA IS ALONG AND 45 STATUTE MILES EITHER SIDE OF A LINE FROM 35 STATUTE MILES NORTH OF BIRMINGHAM ALABAMA TO 60 STATUTE MILES WEST OF NATCHEZ MISSISSIPPI.

REMEMBER..A TORNADO WATCH MEANS CONDITIONS ARE FAVORABLE FOR TORNADOES AND SEVERE THUNDERSTORMS IN AND CLOSE TO THE WATCH AREA...PERSONS IN THESE AREAS SHOULD BE ON THE LOOKOUT FOR THREATENING WEATHER CONDITIONS AND LISTEN FOR LATER STATEMENTS AND POSSIBLE WARNINGS.

C...TORNADOES AND A FEW SVR TSTMS WITH HAIL SFC AND ALF TO 11/2 IN. EXTRM TURBC AND SFC WND GUSTS TO 70 KT. SCTD CBS WITH MAX TOPS TO 550. MEAN WIND VECTOR 25060.

D... SOLN IS FRMG N-S IN E CNTRL LA AND IS EXPCD TO MOV RPDLY EWD TO INCRS CNVGC INTO ZONE OF INSTBY EXTOG FM CRM TO AEX.

.. MAG OR ..

MAR 12 7 10 PM '76

ZCZC WBC493 WWUS9 KMKC 130100 MKC WW 130100

ZZZZZ

MKC 130100

BULLETIN TORNADO WATCH CANCELLATION ISSUED 8.00 PM EST FRI MAR 12 1976

THE NATIONAL SEVERE STORMS FORECAST CENTER HAS CANCELLED TORNADO WATCH NUMBER 35 ISSUED AT 5.37PM EST THIS FRIDAY EVENING FOR... PORTIONS OF SOUTHEAST LOWER MICHIGAN PORTIONS OF EASTERN INDIANA PORTIONS OF WESTERN AND CENTRAL OHIO PORTIONS OF WESTERN AND CENTRAL OHIO PORTIONS OF WESTERN LAKE ERIE.

.. OSTBY..

B...OTHER WATCH INFURMATION ..

THIS TORNADO WATCH REPLACES SEVERE THUNDERSTORM WATCH NUMBER 33 ISSUED AT 1.55 PM CST. WATCH NUMBER 33 WILL NOT BE IN EFFECT AFTER 6.00PM EST.

C...TORNADOES AND A FEW SVR TSTMS WITH HAIL SFC AND ALF TO ONE IN. EXTRM TURBC AND SFC WND GUSTS TO 60 KT. SCTD CBS WITH MAX TOPS TO 400. MEAN WIND VECTOR 24050.

D. . . ACT VTY OVR IN CONTG TO DVLP AND MV NEWD ABT 50 KT.

E...OTR TSTMS...WW34 WL BE MONITORED FOR PSBL REISSUANCE LTR THIS EVE.

424 4 SUE A MAR 16 08 09.66

Raware 8102

THA ZCZC WBC Ø34 WWUS9 KMKC 160804 MKC WW 160804

ZZZZZ

MK C 1 60804

BULLETIN - IMMEDIATE BROADCAST REQUESTED TORNADO WATCH NUMBER 36 NATIONAL WEATHER SERVICE KANSAS CITY MO 2-05 AM CST 16 MAR 1976 lel loof 08/22 RK

A...THE NATIONAL SEVERE STORMS FORECAST CENTER SAYS THERE IS A POSSIBILITY OF TORNADOES AND SEVERE THUNDERSTORMS WITH LARGE HAIL AND DAMAGING WINDS FOR

A PORTION OF SOUTHEAST MISSISSIPPI

A LARGE PORTION OF ALABAMA

A PORTION OF WESTERN GEORGIA AND

A SMALL PORTION OF NORTHWEST FLORIDA

FROM 3 AM CST UNTIL 9 AM CST THIS TUESDAY MORNING.

THE WATCH AREA IS ALONG AND 70 STATUTE MILES EITHER SIDE OF A LINE FROM 60 STATUTE MILES WEST NORTHWEST OF MOBILE ALABAMA TO ATLANTA GEORGIA.

REMEMBER..A TORNADO WATCH MEANS CONDITIONS ARE FAVORABLE FOR TORNADOES AND SEVERE THUNDERSTORMS IN AND CLOSE TO THE WATCH AREA...PERSONS IN THESE AREAS SHOULD BE ON THE LOOK OUT FOR THREATENING WEATHER CONDITIONS AND LISTEN FOR LATER STATEMENTS AND POSSIBLE WARNINGS.

C...TORNADOES AND A FEW SVR TSTMS WITH HAIL SFC AND ALF TO 2 IN. EXTRM TURBC AND SFC WND GUSTS TO 65 KT. SCTD CBS WITH MAX TOPS TO 480. MEAN WIND VECTOR 25045.

D...SCID TO BRKN TSTMS THRU NRN AND WRN PTN OF WATCH MOVG SEWD AT 15 TO 20 KT AS CELLS MOV ENEWD AT ABT 40 KT.

..DAVID ..

MNNN

Sve A 4424 MAR 16 12 33.66

Paware 12337

lolloof 12352

TA ZC ZC WBCØ74 WWUS9 KMK C 161 225 MKC WW 161 225

ZZZZZ

MK C 1 61 225

BULLETIN - IMMEDIATE BROADCAST REQUESTED TORNADO WATCH NUMBER 37 NATIONAL WEATHER SERVICE KANSAS CITY MO 6-25 AM CST 16 MAR 1976

A...THE NATIONAL SEVERE STORMS FORECAST CENTER SAYS THERE IS A POSSIBILITY OF TORNADOES AND SEVERE THUNDERSTORMS WITH LARGE HAIL AND DAMAGING WINDS FOR

A PORTION OF SOUTHEAST ALABAMA A LARGE PORTION OF GEORGIA AND A PORTION OF NORTHWEST FLORIDA

FROM 7 AM CST UNTIL NOON CST THIS TUESDAY MORNING.

THE WATCH AREA IS ALONG AND 70 STATUTE MILES EITHER SIDE OF A LINE FROM 30 STATUTE MILES SOUTHEAST OF ATHENS GEORGIA TO PANAMA CITY FLORIDA.

REMEMBER..A TORNADO WATCH MEANS CONDITIONS ARE FAVORABLE FOR TORNADOES AND SEVERE THUNDERSTORMS IN AND CLOSE TO THE WATCH AREA...PERSONS IN THESE AREAS SHOULD BE ON THE LOOK OUT FOR THREATENING WEATHER CONDITIONS AND LISTEN FOR LATER STATEMENTS AND POSSIBLE WARNINGS.

B...OTHER WATCH INFORMATION ..

THIS TORNADO WATCH REPLACES TORNADO WATCH NUMBER 36 ISSUED AT 2.05 AM CST WATCH NUMBER 36 WILL NOT BE IN EFFECT AFTER 7 AM CST.

C...TORNADOES AND A FEW SVR TSTMS WITH HAIL SFC AND ALF TO 1 IN. EXTRM TURBC AND SFC WND GUSTS TO 65 KT. SCTD CBS WITH MAX TOPS TO 450. MEAN WIND VECTOR 24045.

D...LNS OF TSTMS MOVG EWD AT 20-25 KT AS CELLS MOV ENEWD AT ABT 45 KT.

.. DAVID ..

ZCZC WBC12Ø WWUS9 KMKC COR 161553 MKC WW COR 161553

Mar 16 10 31 AM '76

ZZZZZ

MK C 1 61 553

BULLETIN
SEVERE THUNDERSTORM WATCH NUMBER 38
NATIONAL WEATHER SERVICE KANSAS CITY MO
10.53 AM EST TUE MAR 16 1976

A...THE NATIONAL SEVERE STORMS FORECAST CENTER SAYS THERE IS A POSSIBILITY OF SEVERE THUNDERSTORMS WITH LARGE HAIL AND DAMAGING WINDS FOR

PORTIONS OF NORTHERN FLORIDA AND EXTREME EASTERN AND SOUTHEAST GEORGIA.

FROM 11 AM EST UNTIL 3 PM EST THIS TUESDAY AFTERNOON.

THE WATCH AREA IS ALONG AND 60 STATUTE MILES EITHER SIDE OF A LINE FROM 25 STATUTE MILES WEST OF CROSS CITY FLORIDA TO 50 STATUTE MILES SOUTHEAST OF SAVANNAH GEORGIA.

REMEMBER..A SEVERE THUNDERSTORM WATCH MEANS CONDITIONS ARE FAVORABLE FOR SEVERE THUNDERSTORMS IN AND CLOSE TO THE WATCH AREA...PERSONS IN THESE AREAS SHOULD BE ON THE LOOK OUT FOR THREATENING WEATHER CONDITIONS AND LISTEN FOR LATER STATEMENTS AND POSSIBLE WARNINGS.

B...OTHER WATCH INFORMATION ..

THIS SEVERE THUNDERSTORM WATCH REPLACES TORNADO WATCH NUMBER 37 ISSUED AT 6.25 AM CST. WATCH NUMBER 37 WILL NOT BE IN EFFECT AFTER 11 AM EST.

C...A FEW SVR TSTMS WITH HAIL SFC AND ALF TO 1 IN. EXTRM TURBOUND SFC WND GUSTS TO 65 KT. A FEW CBS WITH MAX TOPS TO 480 MEAN WIND VECTOR 24045.

D...LN TSTMS FM 30 E AGS TO 30 W AYS VCNTY TLH MOVG EWD AND SEWD 30 TO 35 KTS EXPCD TO RMN ACTV NXT 3 TO 4 HRS.

E...OTR TSTMS. CONT RMNDR AC ISSUED AT 161500Z.

... GALWAY ...

Man 211 11 22 111 776

TTTT## N ZCZC WBC827 WWUS9 KMKC 201716 MKC WW 201716

ZZZZZ

MKC 201716

BULLETIN - IMMEDIATE BROADCAST REQUESTED TORNADO WATCH NUMBER 39 NATIONAL WEATHER SERVICE KANSAS CITY MO 11 17 AM CST SATURDAY MARCH 20 1976

A... THE NATIONAL SEVERE STORMS FORECAST CENTER SAYS THERE IS A POSSIBILITY OF TORNADOES AND SEVERE THUNDERSTORMS WITH LARGE HAIL AND DAMAGING WINDS FOR

... PORTIONS OF SOUTHERN AND EASTERN ILLINOIS ...

... PORTIONS OF SOUTHEAST MISSOURI ...

... PORTIONS OF WESTERN AND NORTHERN INDIANA ...

... EXTREME WESTERN KENTUCKY. ..

... EXTREME SOUTHERN LAKE MICHIGAN ...

FROM 12 MM NOON CST UNTIL 5 00 PM CST THIS SATURDAY AFTER NOON.

THE WATCH AREA IS ALONG AND 70 STATUTE MILES EITHER SIDE OF A LINE FROM 40 STATUTE MILES SOUTHWEST OF CAPE GIRARDEAU MISSOURI TO SOUTH BEND INDIANA...

REMEMBER. . A TORNADO WATCH MEANS CONDITIONS ARE FAVORABLE FOR TORNADOES AND SEVERE THUNDERSTORMS IN AND CLOSE TO THE WATCH AREA. . PERSONS IN THESE AREAS SHOULD BE ON THE LOOKOUT FOR THREATENING WEATHER CONDITIONS AND LISTEN FOR LATER STATEMENTS AND POSSIBLE WARNINGS.

C...TORNADOES AND A FEW SVR TSTMS WITH HAIL SFC AND ALF TO 1 1/2 IN. EXTRM TURBC AND SFC WND GUSTS TO 65 KT. SCTD CBS WITH MAX TOPS TO 53 0. MEAN WIND VECTOR 23045.

D... INCRSG TSTMS ACTVY EXPCD INTO WATCH AREA UNDER UPR LVL DIFFLUENCE.

E...OTR ISTMS ... AREA IN NE TEX INTO SRN AR AND NW LA BEING MONITORED OLOSELY WITH WATCH LKLY WITHIN 2 HRS.

.. WILSON ...

WINNTTA ZC ZC WBC841 WUS9 K MC 201825 MC WW 201 825 ZZZZZ MK C 201 825 BULLETIN - IMMEDIATE BROADCAST REQUESTED TORNADO WATCH NUMBER 40 NATIONAL WEATHER SERVICE KANSAS CITY MO 12 25 PM CST SAT MARCH 20 1976 .. EXTREME SOUTHEAST OKLAHOMA PORTIONS OF NORTHEAST TEXAS MOST OF SOUTHERN AND EASTERN ARKANSAS ..

MAR LU 12 36 PH '76

A... THE NATIONAL SEVERE STORMS FORECAST CENTER SAYS THERE IS A POSSIBILITY OF TORNADOES AND SEVERE THUNDERSTORMS WITH LARGE HAIL

.. EXTREME NORTHWEST LOUISIANA ..

.. PORTIONS OF EXTREME SOUTHEAST MISSOURI ..

.. PORTIONS OF WESTERN TENNESSEE ..

.. EXTREME NORTHEAST MISSISSIPPI..

FROM 1 00 PM CST UNTIL 6 00 PM CST THIS SATURDAY AFTERNOON.

THE WATCH AREA IS ALONG AND 70 STATUTE MILES EITHER SIDE OF A LINE FROM LONGVIEW TEXAS TO 30 STATUTE MILES NORTHWEST OF

REMEMBER .. A TORNADO WATCH MEANS CONDITIONS ARE FAVORABLE FOR TORNADOES AND SEVERE THUNDERSTORMS IN AND CLOSE TO THE WATCH AREA ... PERSONS IN THESE AREAS SHOULD BE ON THE LOOK OUT FOR THREATENING WEATHER CONDITIONS AND LISTEN FOR LATER STATEMENTS AND POSSIBLE WARNINGS.

C ... TORNADOES AND A FEW SVR TSTMS WITH HAIL SFC AND ALF TO 3 IN. EXTRM TURBC AND SFC WND GUSTS TO 70 KT. SCTD CBS WITH MAX TOPS TO 600. MEAN WIND VECTOR 24550.

D...STG TSTMS EXPCD TO DVLP IN CNVGNT ZONE AHD CDFNT. AMS IS

.. WILSON ..

TTA ZCZC WBC 849 WUS9 KMK C 201 920 MK C WW 201 920

ZZZZZ

MK C 201 920

BULLETIN - IMMEDIATE BROADCAST REQUESTED TORNADO WATCH NUMBER 41 NATIONAL WEATHER SERVICE KANSAS CITY MO 3 20 PM EST SAT MARCH 20 1976

A... THE NATIONAL SEVERE STORMS FORECAST CENTER SAYS THERE IS A POSSIBILITY OF TORNADOES AND SEVERE THUNDERSTORMS WITH LARGE HAIL ND DAMAGING WINDS FOR

- .. MUCH OF SOUTHERN AND CENTRAL LOWER MICHIGAN ..
- .. EXTREME NORTHEAST INDIANA ..
- .. EXTREME NORTHWEST OHIO ..

FROM 3 00 PM EST UNTIL 8 00 PM EST THIS SATURDAY AFTERNOON AND EVENING.

THE WATCH AREA IS ALONG AND 60 STATUTE MILES EITHER SIDE OF A LINE FROM 50 MILES SOUTHWEST OF BATTLE CREEK MICHIGAN TO 20 MILES NORTHEAST OF SAGINAW MICHIGAN ...

REMEMBER. . A TORNADO WATCH MEANS CONDITIONS ARE FAVORABLE FOR TORNADOES AND SEVERE THUNDERSTORMS IN AND CLOSE TO THE WATCH AREA ... PERSONS IN THESE AREAS SHOULD BE ON THE LOOK OUT FOR THREATENING WEATHER CONDITIONS AND LISTEN FOR LATER STATEMENTS AND POSSIBLE WARNINGS.

C ... TORNADOES AND A FEW SVR TSTMS WITH HAIL SFC AND ALF TO 2 IN. EXTRM TURBC AND SFC WND GUSTS TO 65 KT. SCTD CBS WITH MAX MEAN WIND VECTOR 24040. TOPS TO 500.

D. . . STG TSTM ACTVY NOW OVR NRN ILL EXPCD TO MOV INTO MI IN RESPONSE TO PVA AND UPR LVL DIFFLUENENT ZONE.

.WILSON...

Mar 20 23 29.86

一个

WWUS9 KWKC 202325 ZCZC WBC880 #T >

17777

WKC 282325

BULLETIN TORNADO WATCH CANCELLATION ISSUED 6.25PM EST SAT MAR 20 1976

SATURDAY AFTERNOON FOR...
WUCH OF SOUTHERN AND CENTRAL LOWER MICHIGAN... THE NATIONAL SEVERE STORMS FORECAST CENTER HAS CANCELLED TORNADO WATCH NUMBER 41 ISSUED AT 3.20PM EST THIS EXTREME NORTHEAST INDIANA..

HALES.

NNNN++A
ZCZC WBC866
WWUS9 KMKC 202119
MK C WW 202119

ZZZZZ

MAR CU 3 28 PM 376

MK C 202119

BULLETIN - IMMEDIATE BROADCAST REQUESTED TORNADO WATCH NUMBER 42 NATIONAL WEATHER SERVICE KANSAS CITY MO 3 19 PM CST SAT MARCH 20 1976

A...THE NATIONAL SEVERE STORMS FORECAST CENTER SAYS THERE IS A POSSIBILITY OF TORNADOES AND SEVERE THUNDERSTORMS WITH LARGE HAIL AND DAMAGING WINDS FOR

- .. PORTIONS OF WEST AND MIDDLE TENNESSEE ..
- .. PORTIONS OF WESTERN AND CENTRAL KENTUCKY ..
- .. PORTIONS OF SOUTHERN AND EASTERN INDIANA ..
- .. MOST OF WESTERN OHIO ..

FROM 4 00 PM CST UNTIL 10 00 PM CST THIS SATURDAY AFTERNOON AND EVENING...

THE WATCH AREA IS ALONG AND 70 STATUTE MILES EITHER SIDE OF A LINE FROM 25 MILES EAST OF JACKSON TENNESSEE TO 25 MILES SOUTHEAST TOLEDO OHIO..

REMEMBER..A TORNADO WATCH MEANS CONDITIONS ARE FAVORABLE FOR TORNADOES AND SEVERE THUNDERSTORMS IN AND CLOSE TO THE WATCH AREA...PERSONS IN THESE AREAS SHOULD BE ON THE LOOK OUT FOR THREATENING WEATHER CONDITIONS AND LISTEN FOR LATER STATEMENTS AND POSSIBLE WARNINGS.

C...TORNADOES AND A FEW SVR TSTMS WITH HAIL SFC AND ALF TO 2 1/2 IN. EXTRM TURBC AND SFC WND GUSTS TO 65 KT. SCTD CBS WITH MAX TOPS TO 580. MEAN WIND VECTOR 24040.

D...LN STG TSTMS EXPCD TO CONT MOVG EWD INTO AREA OF UNSTBL AMS AND STG LOW LVL CNVRG.

E...OTR TSTMS..CONT WW NR 39..40..41.

.. WILSON ..

NNNN

↓↓A ZC ZC WBC879 WWUS9 KMK C 202304 MK C WW 202304

ZZZZZ

MK C 20 23 04

BULLETIN - IMMEDIATE BROADCAST REQUESTED TORNADO WATCH NUMBER 43 NATIONAL WEATHER SERVICE KANSAS CITY MO 5.04 PM CST SAT MAR 20 1976

A...THE NATIONAL SEVERE STORMS FORECAST CENTER SAYS THERE IS A POSSIBILITY OF TORNADOES AND SEVERE THUNDERSTORMS WITH LARGE HAIL AND DAMAGING WINDS FOR

424 450e A MAR 20 23 10.66

PORTIONS OF NORTHEAST AND EAST CENTRAL MISSISSIPPI NORTHWEST AND EXTREME WEST CENTRAL ALABAMA AND PORTIONS OF SOUTHWEST TENNESSEE.

FROM NOW UNTIL 10.00 PM CST THIS SATURDAY EVENING.

THE WATCH AREA IS ALONG AND 60 STATUTE MILES EITHER SIDE OF A LINE FROM 35 STATUTE MILES WEST OF MERIDIAN MISSISSIPPI TO 30 STATUTE MILES NORTHWEST OF MUSCLE SHOALS ALABAMA.

REMEMBER..A TORNADO WATCH MEANS CONDITIONS ARE FAVORABLE FOR TORNADOES AND SEVERE THUNDERSTORMS IN AND CLOSE TO THE WATCH AREA...PERSONS IN THESE AREAS SHOULD BE ON THE LOOK OUT FOR THREATENING WEATHER CONDITIONS AND LISTEN FOR LATER STATEMENTS AND POSSIBLE WARNINGS.

C...TORNADOES AND A FEW SVR TSTMS WITH HAIL SFC AND ALF TO 13/4
IN. EXTRM TURBC AND SFC WND GUSTS TO 65 KT. SCTD CBS WITH MAX
TOPS TO 550. MEAN WIND VECTOR 24045.

D... IMPLS MOVG NEWD AHD OF MAIN SQLN IN MOIST VERY UNSTBL AIR.

E...OTR TSTMS...LN STG TSTMS EXTRM W KY AND EXTRM SE IL MOVG SEWD

SUCA + 424

MAR 21 11 10.66

ldlb=801492

HA ZC ZC WBC907 WWUS9 KMK C 210143 MK C WW 210143

ZZZZZ

MK C 21 01 43

BULLETIN - IMMEDIATE BROADCAST REQUESTED TORNADO WATCH NUMBER 44
NATIONAL WEATHER SERVICE KANSAS CITY MO
7.43 PM CST SAT MAR 20 1976

A...THE NATIONAL SEVERE STORMS FORECAST CENTER SAYS THERE IS A POSSIBILITY OF TORNADOES AND SEVERE THUNDERSTORMS WITH LARGE HAIL AND DAMAGING WINDS FOR

A LARGE PORTION OF MISSISSIPPI PORTIONS OF WESTERN AND NORTHERN ALABAMA PORTIONS OF MIDDLE AND EASTERN TENNESSEE AND A PORTION OF SOUTH CENTRAL KENTUCKY.

FROM NOW UNTIL MIDNIGHT CST THIS SATURDAY NIGHT.

THE WATCH AREA IS ALONG AND 70 STATUTE MILES EITHER SIDE OF A LINE FROM 35 STATUTE MILES SOUTH SOUTHEAST OF JACKSON MISSISSIPPI TO 40 STATUTE MILES NORTH OF CROSSVILLE TENNESSEE.

REMEMBER..A TORNADO WATCH MEANS CONDITIONS ARE FAVORABLE FOR TORNADOES AND SEVERE THUNDERSTORMS IN AND CLOSE TO THE WATCH AREA...PERSONS IN THESE AREAS SHOULD BE ON THE LOOKOUT FOR THREATENING WEATHER CONDITIONS AND LISTEN FOR LATER STATEMENTS AND POSSIBLE WARNINGS.

B...OTHER WATCH INFORMATION ..

THIS TORNADO WATCH REPLACES TORNADO WATCH NUMBER 43 ISSUED AT 5.04 PM CST. WATCH NUMBER 43 IS NO LONGER IN EFFECT.

C...TORNADOES AND A FEW SVR TSTMS WITH HAIL SFC AND ALF TO 13/4 IN. EXTRM TURBC AND SFC WND GUSTS TO 70 KT. SCTD CBS WITH MAX TOPS TO 550. MEAN WIND VECTOR 24050.

D...STG SQLN EXPCD TO INTNSFY AS S/W TROF IN OK APCHS VERY UNSTBL AMS.

sue A + 424 99.04 SO 12 NAMES 11 15

all favore 02442

TIA ZCZC WBC913 WUS9 KMKC 210234 MKC WW 210234

77777

MKC 21 0234

BULLETIN - IMMEDIATE BROADCAST REQUESTED TORNADO WATCH NUMBER 45 NATIONAL WEATHER SERVICE KANSAS CITY MO 9.34 PM EST SAT MAR 20 1976

ldloop 02462 RK A... THE NATIONAL SEVERE STORMS FORECAST CENTER SAYS THERE IS A POSSIBILITY OF TORNADOES AND SEVERE THUNDERSTORMS WITH LARGE HAIL AND DAMAGING WINDS FOR

EASTERN KENTUCKY A PORTION OF EASTERN TENNESSEE PORTIONS OF EASTERN AND SOUTHERN OHIO WESTERN PORTIONS OF WEST VIRGINIA AND A PORTION OF WESTERN PENNSYLVANIA.

FROM NOW UNTIL 2.00 AM EST THIS SATURDAY NIGHT AND EARLY SUNDAY MORNING.

THE WATCH AREA IS ALONG AND 70 STATUTE MILES EITHER SIDE OF A LINE FROM 60 STATUTE MILES SOUTHWEST OF LONDON KENTUCKY TO YOUNGSTOWN OHIO.

REMEMBER . . A TORNADO WATCH MEANS CONDITIONS ARE FAVORABLE FOR TORNADOES AND SEVERE THUNDERSTORMS IN AND CLOSE TO THE WATCH AREA...PERSONS IN THESE AREAS SHOULD BE ON THE LOOK OUT FOR THREATENING WEATHER CONDITIONS AND LISTEN FOR LATER STATEMENTS AND POSSIBLE WARNINGS.

B...OTHER WATCH INFORMATION ..

THIS TORNADO WATCH REPLACES TORNADO WATCH NUMBER 42. WATCH NUMBER 42 IS NO LONGER IN EFFECT.

C .. TORNADOES AND A FEW SVR TSTMS WITH HAIL SFC AND ALF TO 11/2 IN. EXTRM TURBC AND SFC WND GUSTS TO 70 KT. SCTD CBS WITH MAX TOPS TO 480. MEAN WIND VECTOR 24045.

D... STG LN OF TSTMS ENTRG WRN PTN OF WATCH. LN MOVG SEWD 25 KT.

0++A ZCZC W8C934 WWUS9 KMKC 210537 MKC WW 210537

 $\frac{36}{36} \frac{29}{417} = \frac{82}{82} \frac{29}{03}$

ZZZZZ

MKC 210537

MAR 21 05 44.66

BULLETIN - IMMEDIATE BROADCAST REQUESTED TORNADO WATCH NUMBER 46 NATIONAL WEATHER SERVICE KANSAS CITY MO 12.37 AM EST SUN MAR 21 1976

A... THE NATIONAL SEVERE STORMS FORECAST CENTER SAYS THERE IS A POSSIBILITY OF TORNADOES AND SEVERE THUNDERSTORMS WITH LARGE HAIL AND DAMAGING WINDS FOR

PORTIONS OF CENTRAL AND EASTERN ALABAMA WESTERN AND NORTHERN GEORGIA A PORTION OF EASTERN TENNESSEE A PORTION OF WESTERN NORTH CAROLINA AND A SMALL PORTION OF WESTERN VIRGINIA.

FROM NOW UNTIL 4 AM EST THIS SUNDAY MORNING.

THE WATCH AREA IS ALONG AND 60 STATUTE MILES EITHER SIDE OF A LINE FROM SELMA ALABAMA TO 25 STATUTE NORTHEAST OF BRISTOL PRINESSEE.

REMEMBER.. A TORNADO WATCH MEANS CONDITIONS ARE FAVORABLE FOR TORNADOES AND SEVERE THUNDERSTORMS IN AND CLOSE TO THE WATCH AREA...PERSONS IN THESE AREAS SHOULD BE ON THE LOOKOUT FOR THREATENING WEATHER CONDITIONS AND LISTEN FOR LATER STATEMENTS AND POSSIBLE WARNINGS.

B... OTHER WATCH INFORMATION ..

THIS TORNADO WATCH REPLACES TORNADO WATCH NUMBER 44 ISSUED AT 7.43 PM CST. WATCH NUMBER 44 IS NO LONGER IN EFFECT.

C...TORNADOES AND A FEW SVR TSTMS WITH HAIL SEC AND ALF TO 11/2 IN. EXTRM TURBC AND SEC WND GUSTS TO 65 KT. SCTD CBS WITH MAX TOPS TO 520. MEAN WIND VECTOR 24045.

D... STG LN TSTMS NR WRN EDGE OF WATCH MOVE SEWD.

.. HALES ..

ECZC MB C017 MWUS9 KMKC 211635 MKC WW COR 211635 22222 MKC 211635 BULLETIN CORRECTION SEVERE THUNDERSTORM WATCH NUMBER 47 11 35 AM EST SUN WARCH 21 1976 CITY NO MAR 21 17 12 66 ... NOTE CORRECTION IN VALID TIME... ASSIBILITY OF SEVERE STORMS FORECAST CENTER SAYS THERE IS A A LARGE PORTION OF NEW JERSEY
EASTERN TWO THIRDS OF WARYLAND
SOUTHWEST CONNECTICUT VIRGINIA FROM 12 30 PM EST UNTIL 5 80 PM EST THIS SUNDAY AFTERNOON. THE WATCH AREA IS ALONG AND 60 STATUTE MILES EITHER SIDE OF POUGHKEEPSIE NEW YORK. REMEMBER. A SEVERE THUNDERSTORM MATCH MEANS CONDITIONS ARE LOOKOUT FOR THERSONS IN THESE AREAS IN AND CLOSE TO THE AREAS SHOULD BE ON THE WARNINGS. AND LISTEN C. A FEW SVR ISTMS WITH HAIL SFC AND ALF TO 11/2 IN EXTRM TURBC MEAN WIND VECTOR 23055. KT. A FEW CBS WITH MAX TOPS TO 400. TURBC Diti STG S/MV TRF MVG INTO MOIST UNSTABLE AIRMASS ALONG PITH
WITH VERY STRONG DIFFLUENCE ALOFT AND GOOD SFC HEATING. WITH ·· HALES...

77777

Mar 21 117 45 '66

SVR TSTM WATCH BULLETIN NR 48 WIBIS

VALID 260300-260900Z

AXIS 60 SSE OMA - 35 SE RWF ... 70 E/S

SELS

0240DA

NNNN

FROM 9 PM CST UNTIL 3 AM CST THIS THURSDAY NIGHT AND EAR Y FRIDAY MORNING.

THE WATCH AREA IS ALONG AND 70 STATUTE MILES EITHER SIDE OF A LINE FROM 60 STATUTE MILES SOUTH SOUTHEAST OF OMAHA NEBRASKA TO STATUTE MILES SOUTHEAST OF REDWOOD FALLS MINNESOTA.

REMEMBER. A SEVERE THUNDERSTORM WATCH MEANS CONDITIONS ARE FAVORABLE FOR SEVERE THUNDERSTORMS IN AND CLOSE TO THE WATCH AREA. . PERSONS IN THESE AREAS SHOULD BE ON THE LOOKOUT FOR THREATENING WEATHER CONDITIONS AND LISTEN FOR LATER STATEMENTS AND POSSIBLE WARNINGS.

C.. A FEW SVR TSTMS WITH HAIL SFC AND ALF TO 2 IN. EXTRM TURBO AND SFC WND GUSTS TO 65 KT. A FEW CBS WITH MAX TOPS TO 480. MEAN WIND VECTOR 23040.

D... TSTMS EXPCD TO CONT TO DVLP WRN PIN OF WATCH AND MOV EWD AS CELLS MOV NEWD AT ABT 30 KT.

.. DAVID ..

MAR 26 12 40 °66

NNNN+A ZCZC WWUS9 KMKC 261228 +MKC

MKC WW 261288

ZZZZZ

MKC 261228

BULLETIN

SEVERE THUNDERSTORM WATCH CANCELLATION

THE NATIONAL SEVERE STORMS FORECAST CENTER HAS CANCELLED SEVERE PEARSON.

LOOK OUT FOR THREATENING WEATHER CONTINUES.

C...A FEW SVR TSTMS WITH HAIL SFC AND ALF TO 1 IN. EXTRM TURBO AND SFC WND GUSTS TO 65 KT. A FEW CBS WITH MAX TOPS TO 450. MEAN WIND VECTOR 24035.

D...SQUALL LN FRMG ON FNT IN MOIST AIR WL MOV SEWD 20 KTS WTH CELLS MOVG ENEWD.LN XPCD TO WKN BY LATE MRNG AS NEW ACTIVITY FRMS TO E.

PEARSON.

ZCZC WWUS BWRD 261754

TTA

ZZZZZ

TORNADO WATCH BLTN NR 50 WIBIS VALID 261900-270000Z AXIS 40W PRX-70N SGF...70 E/S

MAR 26 11 57 MM . 76

SELS 1755Z RK

NNNN

POSSIBILITY OF TORNADOES AND SEVERE THUNDERSTORMS WITH LARGE HAIL AND DAMAGING WINDS FOR

A LARGE PORTION OF EASTERN OKLAHOMA SOUTHWEST MISSOURI A SMALL PORTION OF SOUTHEAST KANSAS A PORTION OF NORTHWEST ARKANSAS AND A SMALL PORTION OF NORTHEAST TEXAS.

FROM 1 PM CST UNTIL 6 PM CST THIS FRIDAY AFTERNOON.

THE WATCH AREA IS ALONG AND 70 STATUTE MILES EITHER SIDE OF A LINE FROM 40 STATUTE MILES WEST OF PARIS TEXAS TO 70 STATUTE MILES NORTH OF SPRINGFIELD MISSOURI.

REMEMBER..A TORNADO WATCH MEANS CONDITIONS ARE FAVORABLE FOR TORNADOES AND SEVERE THUNDERSTORMS IN AND CLOSE TO THE WATCH AREA...PERSONS IN THESE AREAS SHOULD BE ON THE LOOK OUT FOR THREATENING WEATHER CONDITIONS AND LISTEN FOR LATER STATEMENTS AND POSSIBLE WARNINGS.

C...TORNADOES AND A FEW SVR TSTMS WITH HAIL SFC AND ALF TO 2 IN. EXTRM TURBC AND SFC WND GUSTS TO 70 KT. SCTD CBS WITH MAX TOPS TO 550. MEAN WIND VECTOR 24040.

D...TSTMS EXPOD TO DVLP AND INTNSFY IN VRY UNSTBL AMS ALG AND AHD OF SFC CLD FNT UNDER DIFFLUENT ZONE AT JET LEVEL.

E...OTR TSTMS...WATCHES MAY BE NEEDED THIS AFTN AHD OF SFC FNT FM MO INTO WI.

ZCZC WWUS RWRD 261841 +MKC

MAR 26 1 A 43 ° 66

IA

77777

TORNADO WATCH BLTN NR 51 WIBIS VALID 261930-2701007 AXIS 705W JEF-60ESE DBQ...70 E/S

SELS 1842Z RK

NNNNN

FROM 1.30 PM CST UNTIL 7 PM CST THIS FRIDAY AFTERNOON AND EVENING.

THE WATCH AREA IS ALONG AND TO STATUTE MILES EITHER SIDE OF A LINE FROM TO STATUTE MILES SOUTHWEST OF JEFFERSON CITY MISSOURI TO 60 STATUTE MILES EAST SOUTHEAST OF DUBUQUE IOWA.

REMEMBER.. A TORNADO WATCH MEANS CONDITIONS ARE FAVORABLE FOR TORNADOES AND SEVERE THUNDERSTORMS IN AND CLOSE TO THE WATCH AREA...PERSONS IN THESE AREAS SHOULD BE ON THE LOOKOUT FOR THREATENING WEATHER CONDITIONS AND LISTEN FOR LATER STATEMENTS AND POSSIBLE WARNINGS.

C.. TORNADOES AND A FEW SVR TSTMS WITH HAIL SFC AND ALF TO 13/4
IN. EXTRM TURBC AND SFC WND GUSTS TO 70 KT. SCID CBS WITH MAX
TOPS TO 520. MEAN WIND VECTOR 23040.

D... TSTMS EXPCD TO INTNSFY IN UNSTBL AMS AS WAVE IN SE KS MOVS NEWD ALG SEC FNT.

ALL

ZZZZZ

TORNADO WATCH BLIN NR 52 WIBIS VALID 262200-270400Z AXIS 4055E GGG-40E H63...70 E/S WOR SE SI 10.00

SELS 21162 RK

NNNN

NATIONAL WEATHER SERVICE KANSAS CITY MO 3.25 PM CST FRI MAR 26 1976

A...THE NATIONAL SEVERE STORMS FORECAST CENTER SAYS THERE IS A POSSIBILITY OF TORNADOES AND SEVERE THUNDERSTORMS WITH LARGE HAIL AND DAMAGING WINDS FOR

A LARGE PORTION OF ARKANSAS A PORTION OF NORTHEAST TEXAS PORTIONS OF NORTHWEST LOUISIANA AND A PORTION OF SOUTHERN MISSOURI.

FROM 4 PM CST UNTIL 10 PM CST THIS FRIDAY AFTERNOON AND EVENING.

THE WATCH AREA IS ALONG AND 70 STATUTE MILES FITHER SIDE OF A LINE FROM 40 STATUTE MILES SOUTH SOUTHEAST OF LONGVIEW TEXAS TO 40 STATUTE MILES EAST OF WEST PLAINS MISSOURI.

REMEMBER..A TORNADO WATCH MEANS CONDITIONS ARE FAVORABLE FOR TORNADOES AND SEVERE THUNDERSTORMS IN AND CLOSE TO THE WATCH AREA...PERSONS IN THESE AREAS SHOULD BE ON THE LOOKOUT FOR THREATENING WEATHER CONDITIONS AND LISTEN FOR LATER STATEMENTS AND POSSIBLE WARNINGS.

C...TORNADOES AND A FEW SVR TSTMS WITH HAIL SFC AND ALF TO 2 IN. EXTRM TURBO AND SFC WND GUSTS TO 70 KT. SCTD CBS WITH MAX TOPS TO 580. MEAN WIND VECTOR 24035.

D...STG LN TSTMS EXPCD TO CONT MOVG SEWD INTO AREA OF FAVORABLE SFC PRESS FALLS.

E ... OTR TSTMS ... WATCH WIBIS SHORTLY FOR PTNS NRN IL AND SE WI.

NNNN ALL

Paware Sve A 492

ZCZC WBC932 WUS9 KMKC 262144 MC WW 262144

ZZZZZ

MK C 262144

BULLETIN - IMMEDIATE BROADCAST REQUESTED TORNADO WATCH NUMBER 53 NATIONAL WEATHER SERVICE KANSAS CITY MO 3.44 PM CST FRI MAR 26 1976

lallog RK

A... THE NATIONAL SEVERE STORMS FORECAST CENTER SAYS THERE IS A POSSIBILITY OF TORNADOES AND SEVERE THUNDERSTORMS WITH LARGE HAIL AND DAMAGING WINDS FOR

A PORTION OF NORTHERN ILLINOIS PORTIONS OF SOUTHERN AND EASTERN WISCONSIN PORTIONS OF WESTERN LOWER MICHIGAN A SMALL PORTION OF UPPER MICHIGAN AND PORTIONS OF CENTRAL AND SOUTHERN LAKE MICHIGAN.

FROM 4.30 PM CST UNTIL 10 PM CST THIS FRIDAY AFTERNOON AND EVENING .

THE WATCH AREA IS ALONG AND 70 STATUTE MILES FITHER SIDE OF A LINE FROM 20 STATUTE MILES SOUTH SOUTHWEST OF ROCKFORD ILLINOIS TO 30 STATUTE MILES NORTHWEST OF TRAVERSE CITY MICHIGAN.

REMEMBER . . A TORNADO WATCH MEANS CONDITIONS ARE FAVORABLE FOR TORNADOES AND SEVERE THUNDERSTORMS IN AND CLOSE TO THE WATCH AREA. . . PERSONS IN THESE AREAS SHOULD BE ON THE LOOK OUT FOR THREATENING WEATHER CONDITIONS AND LISTEN FOR LATER STATEMENTS AND POSSIBLE WARNINGS.

C ... TORNADOES AND A FEW SVR TSTMS WITH HAIL SFC AND ALF TO 11/2 IN. EXTRM TURBO AND SEC WND GUSTS TO 65 KT. SCTD CBS WITH MAX TOPS TO 480. MEAN WIND VECTOR 24045.

... TSTMS EXPCD TO INTNSFY IN WATCH AREA AS MESO LOW IN S CNTRL IA MOVS NEWD ALG SEC BNDRY.

PVP3 252139 STATION OF SUMMAN SUMMON SUMMO SYM 00 Posts nunn

ZCZC WWUS RWRD 262353 TMK C

MAR 26 23 57 66

77777

TORNADO WATCH BULLETIN NR 54 WIBIS

VALID 2701002-2707007

ADK\$S 60 SE LBO O IMO ... 70 E/S

SELS

2354DA

NN LOOKOUT FOR THREATENING VEATHER CONDITIONS AND LISTEN FOR LATER STATEMENTS AND POSSIBLE VARNINGS.

B... OTHER WATCH INFORMATION ..

THIS TORNADO WATCH REPLACES TORNADO WATCH NUMBER 51 ISSUED AT 12 43 PM CST. VATCH NUMBER 51 VILL NOT BE IN EFFECT AFTER 7 PM CST.

C...TORNADOES AND A FEW SVR TSTMS WITH HAIL SFC AND ALF TO 1 3/4
IN. EXTRM TURBC AND SFC WND GUSTS TO 65 KT. SCTD CBS WITH MAX TOPS TO 550. MEAN WIND VECTOR 24040.

D...LN TSTMS FM NR JVL UIN COU HRO MOVG EWD 15-20 KTS EXPCD TO RMN INTS NXT 4-5 HRS. MESO SYM VCNTY COU PAST HR MOVG ALG

.. GAL WAY ..

TA ZC ZC WB C9 75 WWUS9 KMK C 270127 MK C WW 270127

77777

MK C 270127

BULLETIN - IMMEDIATE BROADCAST REQUESTED TORNADO WATCH NUMBER 55 NATIONAL WEATHER SERVICE KANSAS CITY MO 727 PM CST FRIDAY MARCH 26 1976

A...THE NATIONAL SEVERE STORMS FORECAST CENTER SAYS THERE IS A POSSIBILITY OF TORNADOES AND SEVERE THUNDERSTORMS WITH LARGE HAIL AND DAMAGING WINDS FOR

PORTIONS OF NORTHERN AND NORTHEAST LOUISIANA A LARGE PORTION OF EASTERN ARKANSAS...
NORTHWEST AND WEST CENTRAL MISSISSIPPI...
WESTERN TENNESSEE...
THE BOOTHEEL OF MISSOURI...
EXTREME WESTERN KENTUCKY...
AND EXTREME SOUTHERN ILLINOIS.

FROM 8 PM CST UNTIL 2 AM CST THIS FRIDAY NIGHT AND FARLY SATURDAY MORNING.

THE WATCH AREA IS ALONG AND 70 STATUTE MILES EITHER SIDE OF A LINE FROM 30 STATUTE MILES WEST OF MONROE LOUISIANA TO PADUCAH KENTUCKY.

REMEMBER..A TORNADO WATCH MEANS CONDITIONS ARE FAVORABLE FOR TORNADOES AND SEVERE THUNDERSTORMS IN AND CLOSE TO THE WATCH AREA...PERSONS IN THESE AREAS SHOULD BE ON THE LOOK OUT FOR THREATENING WEATHER CONDITIONS AND LISTEN FOR LATER STATEMENTS AND POSSIBLE WARNINGS.

B...OTHER WATCT INFORMATION ..

THIS TORNADO WATCH REPLACES TORNADO WATCH NUMBER 52 ISSUED AT 3 25 PM CST. WATCH NUMBER 52 WILL NOT BE IN EFFECT AFTER 8 PM CST.

C...TORNADOES AND A FEW SVR TSTMS WITH HAIL SEC AND ALE TO 1 3/4
IN. EXTRM TURBC AND SEC WND GUSTS TO 65 KT. SCTD CBS WITH MAX
TOPS TO 550. MEAN WIND VECTOR 23035.

D...LN TSTMS 20 W CGI NR JBR 20 E PBF NR SHV MOVG FWD 20 KTS EXP CD TO REMAIN INTENSE NEXT 4 TO 5 HRS. ZCZC WWUS RWRD 270350 TMKC

ZZZZZ

MAR 28 9 55 PM "76

TORNADO VATCH BULLETIN NR 56 VIBIS
VALID 270430Z- 270930Z
AXIS 15 NV CGI - 70 NE LAF ... 70 E/S
REPLACES VV 54

SELS

0351DA

PORTIONS OF NORTHERN AND CENTRAL INDIANA AND EXTREME WESTERN KENTUCKY

FROM 1030 PM CST UNTIL 3 30 AM CST THIS FRIDAY NIGHT AND EARLY SATURDAY MORNING.

THE WATCH AREA IS ALONG AND 70 STATUTE MILES FITHER SIDE OF A LINE FROM 15 STATUTE MILES NORTHWEST OF CAPE GIRARDEAU MO TO 70 STATUTE MILES NORTHEAST OF LAFAYETTE INDIANA.

REMEMBER..A TORNADO WATCH MEANS CONDITIONS ARE FAVORABLE FOR TORNADOES AND SEVERE THUNDERSTORMS IN AND CLOSE TO THE WATCH AREA...PERSONS IN THESE AREAS SHOULD BE ON THE LOOK OUT FOR THREATENING WEATHER CONDITIONS AND LISTEN FOR LATER STATEMENTS AND POSSIBLE WARNINGS.

B...OTHER WATCH INFORMATION ..

THIS TORNADO WATCH REPLACES TORNADO WATCH NUMBER 54 ISSUED AT 6 13 PM CST. WATCH NUMBER 54 WILL NOT BE IN EFFECT AFTER 10 00 PM CST.

C...TORNADOES AND A FEW SVR TSTMS WITH HAIL SFC AND ALF TO 1 3/4
IN. EXTRM TURBC AND SFC WND GUSTS TO 65 KT. SCTD CBS WITH MAX
TOPS TO 450. MEAN WIND VECTOR 22040.

...LN TSTMS PIA SPI STL LN EXCPD TO CONT INTNS AND MOVE EWD ...

.. GALWAY ..

ZZZZZ

TORNADO WATCH BULLETIN NR 57 WIBIS

VALID 270430Z - 270930Z

MAR 28 9 55 PM '76

AXIS GWO - 40E OWB ... 70 E/S

REPLACES VV 55

SELS

0354DA

EXTREME NORTHWEST ALABAMA
PORTIONS OF WESTERN AND MIDDLE TENNESSEE
MOST OF WESTERN KENTUCKY
EXTREME SOUTHERN INDIANA

FROM 10 30 PM CST UNTIL 3 30 AM CST THIS FRIDAY NIGHT AND EARLY SATURDAY MORNING.

THE WATCH AREA IS ALONG AND 70 STATUTE MILES EITHER SIDE OF A LINE FROM GREENWOOD MISSISSIPPI TO 40 STATUTE MILES EAST OF OWENSBORO KENTUCKY.

REMEMBER. A TOR NADO WATCH MEANS CONDITIONS ARE FAVORABLE FOR TOR NADOES AND SEVERE THUNDERSTORMS IN AND CLOSE TO THE WATCH AREA. PERSONS IN THESE AREAS SHOULD BE ON THE LOOKOUT FOR THREATENING WEATHER CONDITIONS AND LISTEN FOR LATER STATEMENTS AND POSSIBLE WARNINGS.

B. . . OTHER WATCH INFORMATION . .

THIS TORNADO WATCH REPLACES TORNADO WATCH NUMBER 55 ISSUED AT 7 27 PM CST. WATCH NUMBER 55 WILL NOT BE IN EFFECT AFTER 10 30 PM.

C...TOR NADOES AND A FEW SUR TSTMS WITH HAIL SFC AND ALF TO 1 3/4 IN. EXTRM TURBC AND SFC WND GUSTS TO 65 KT. SCTD CBS WITH MAX TOPS TO 500. MEAN WIND VECTOR 24040.

D... N TSTMS FM DYR TO JUST E MEM TO 30 SE GLH CONT STG MOVG

NNNN ZCZC WWUS RWRB 270628 †MKC

TORNADO WATCH BULLETIN NR 58 WIBIS

VALID CURRENT-271030Z

AXIS 25 NE CHA-25 SW SEM...70 E/S

REPLACES WW 57

END SENT 0629Z IM

11A

A...THE NATIONAL SEVERE STORMS FORECAST CENTER SAYS THERE IS A POSSIBILITY OF TORNADOES AND SEVERE THUNDERSTORMS WITH LARGE HAIL AND DAMAGING WINDS FOR

A MAJOR PORTION OF CENTRAL AND NORTHEAST ALABAMA SOUTHERN PORTION OF MIDDLE TENNESSEE AND NORTHWEST GEORGIA

FROM NOW UNTIL 4 30 AM OST THIS SATURDAY MORNING.

THE WATCH AREA IS ALONG AND 70 STATUTE MILES EITHER SIDE OF A LINE FROM 25 STATUTE MILES NORTHEAST OF CHATTANOOGA TENNESSEE TO 25 STATUTE MILES SOUTHWEST OF SELMA ALABAMA.

REMEMBER. A TORNADO WATCH MEANS CONDITIONS ARE FAVORABLE FOR TORNADOES AND SEVERE THUNDERSTORMS IN AND CLOSE TO THE WATCH AREA. PERSONS IN THESE AREAS SHOULD BE ON THE LOOK OUT FOR THREATENING WEATHER CONDITIONS AND LISTEN FOR LATER STATEMENTS AND POSSIBLE WARNINGS.

B...OTHER WATCH INFORMATION ..

THIS TORNADO WATCH REPLACES TORNADO WATCH NUMBER 57 ISSUED AT 10 05 PM CST. WATCH NUMBER 57 IS NO LONGER IN EFFECT.

C...TORNADOES AND A FEW SVR TSTMS WITH HAIL SFC AND ALF TO 2 IN. EXTRM TURBC AND SFC WND GUSTS TO 65 KT. SCTD CBS WITH MAX TOPS TO 550. MEAN WIND VECTOR 23040.

D...ACTIVE LN TSTMS IN NW AL MOVG SE 25 KT. STG LOW LEVEL INFLOW CONTS INTO WATCH AREA.

EW HRS. ... MISS PTN OF SOLN EXPCD TO DORS WITHIN NEXT

ZCZC WWUS RWRA 271823 † MKC

MAR 27 12 24 PH "76

ZZZZZ

SVR TSTM WATCH BLTN NR 59 WIB IS VALID CURRENT-272300 Z AXIS 30 N RO 0-40 ESE MGW... 70 E/S

SELS 1824 Z RK

NNNN

WESTERN MARYLAND
PORTIONS OF WESTERN AND CENTRAL PENNSYLVANIA
PORTIONS OF WESTERN NEW YORK
A SMALL PORTION OF EASTERN LAKE ERIE
AND A PORTION OF WESTERN AND CENTRAL LAKE ONTARIO.

FROM NOW UNTIL 6 PM EST THIS SATRUDAY AFTERNOON.

THE WATCH AREA IS ALONG AND 70 STATUTE MILES FITHER SIDE OF A LINE FROM 30 STATUTE MILES NORTH OF ROCHESTER NEW YORK TO 40 STATUTE MILES EAST SOUTHEAST OF MORGANTOWN WEST VIRGINIA.

REMEMBER..A SEVERE THUNDERSTORM WATCH MEANS CONDITIONS ARE FAVORABLE FOR SEVERE THUNDERSTORMS IN AND CLOSE TO THE WATCH AREA...PERSONS IN THESE AREAS SHOULD BE ON THE LOOKOUT FOR THREATENING WEATHER CONDITIONS AND LISTEN FOR LATER STATEMENTS AND POSSIBLE WARNINGS.

C...A FEW SVR TSTMS WITH HAIL SFC AND ALF TO 1 IN. FXTRM TURP C AND SFC WND GUSTS TO 70 KT. A FEW CBS WITH MAX TOPS TO 350. MEAN WIND VECTOR 22045.

D...LN TSTMS DVLPG UPR OHIO VALLEY FXPCD TO INTNSFY AND MOVE EWD ABT 40 KTS.

E...OTR TSTMS WATCH MAY BE RORD SF OF WW NR 59 WITHIN NEXT TWO HRS.

MAR 27 1 52 841 . 76

ZCZC WWUS RWRA 271949 † MKC

AAA

ZZZZZ

SVR TSTM WATCH BLTN NR 60 WIBIS VALID 272100 2-280200 Z AXIS RIO-AVP...60 E/S

SELS 1950Z RK

A LARGE PORTION OF EASIERN PERSONS AND PORTIONS OF WESTERN NEW JERSEY.

FROM 4 PM EST UNTIL 9 PM EST THIS SATURDAY AFTERMOON AND EVENING.

THE WATCH AREA IS ALONG AND 60 STATUTE MILES EITHER SIDE OF A LINE FROM RICHMOND VIRGINIA TO WILKES BARRE PENNSYLVANIA.

REMEMBER..A SEVERE THUNDERSTORM WATCH MEANS CONDITIONS ARE FAVORABLE FOR SEVERE THUNDERSTORMS IN AND CLOSE TO THE WATCH AREA...PERSONS IN THESE AREAS SHOULD BE ON THE LOOK OUT FOR THREATENING WEATHER CONDITIONS AND LISTEN FOR LATER STATEMENTS AND POSSIBLE WARNINGS.

C...A FEW SVR TSTMS WITH HAIL SFC AND ALF TO 1 IN. EXTRM TURBO AND SFC WND GUSTS TO 60 KT. A FEW CBS WITH MAX TOPS TO 400. MEAN WIND VECTOR 22040.

D...TSTM ACTVY NOW OVR WV AND PA EXPCD TO CONT MOVE EWD UNDER AREA OF MAX UPR LVL DIFFLUENCE.

.. WILSON ..

ZCZC WWUS RWRC 291249

ZZZZZ

SVR TSTM WATCH BULLETIN NR 60 WIBIS

VALID 1330Z-1800Z

AXIS 60 NW FYV-25 E PBF ... 70 E/S

END SENT 1250Z IM

NNNN

LINE FROM 60 STATULE MILES NUMINWEST OF FAYETTEVILLE ARKANSAS TO 25 STATUTE MILES EAST OF PINE BLUFF ARKANSAS.

REMEMBER..A SEVERE THUNDERSTORM WATCH MEANS CONDITIONS ARE FAVORABLE FOR SEVERE THUNDERSTORMS IN AND CLOSE TO THE WATCH AREA...PERSONS IN THESE AREAS SHOULD BE ON THE LOOKOUT FOR THREATENING WEATHER CONDITIONS AND LISTEN FOR LATER STATEMENTS AND POSSIBLE WARNINGS.

C...A FEW SVR TSTMS WITH HAIL SFC AND ALF TO 2 IN. EXTRM TURBO AND SFC WND GUSTS TO 65 KT. A FEW CBS WITH MAX TOPS TO 500. MEAN WIND VECTOR 22065.

D...S/WV TRF MVG EWD INTO IX ALG WITH VERY MOIST UNSTABLE AIR CONVERGING ALG WM FNT THRU SRN AK SRN OK WILL RESULT IN INCR IN STG TSTMS ACTVTY NOW TO S AND W OF WW.

... HALES ...

T A Z CZ C WB 0424 WWU 59 KMKC 29 1657 MKC WW 29 1657

MAR 29 17 04°66

22222

MKC 29 1657

BULLETIN - IMMEDIATE BROADCAST REQUESTED TORNADO WATCH NUMBER 62 NATIONAL WEATHER SERVICE KANSAS CITY MO 10.57 AM CST MON MAR 29 1976

A... THE NATIONAL SEVERE STORMS FORECAST CENTER SAYS THERE IS A POSSIBILITY OF TORNADOES AND SEVERE THUNDERSTORMS WITH LARGE HAIL AND DAMAGING WINDS FOR

A LARGE PORTION OF ARKANSAS SOUTHEAST MISSOURI EXTREME WESTERN KENTUCKY AND EXTREME WESTERN TENNESSEE

FROM NOON CST UNTIL 6 PM CST THIS MONDAY AFTERNOON.

THE WATCH AREA IS ALONG AND 70 STATUTE MILES EITHER SIDE OF A LINE FROM 50 STATUTE MILES SOUTH OF HOT SPRINGS ARKANSAS TO CAPE GIRARDEAU MISSOURI.

REMEMBER.. A TORNADO WATCH MEANS CONDITIONS ARE FAVORABLE FOR TORNADOES AND SEVERE THUNDERSTORMS IN AND CLOSE TO THE WATCH AREA.. PERSONS IN THESE AREAS SHOULD BE ON THE LOOKOUT FOR THREATENING WEATHER CONDITIONS AND LISTEN FOR LATER STATEMENTS AND POSSIBLE WARNINGS.

B. . . OTHER WATCH INFORMATION . .

THIS TORNADO WATCH REPLACES SEVERE THUNDERSTORM WATCH NUMBER 61 ISSUED AT 6.51 AM CST. WATCH NUMBER 61 WILL NOT BE IN EFFECT AFTER NOON CST.

C... TORNADOES AND A FEW SVR TSTMS WITH HAIL SFC AND ALF TO 13/4
IN. EXTRM TURBC AND SFC WND GUSTS TO 70 KT. SCTD CBS WITH MAX
TOPS TO 550. MEAN WIND VECTOR 22050.

D... TSTMS NW AR SWD INTO SE OK EXPCD TO INTNSFY FM NCNTRL AR SWWD INTO EXTRM SW AR ARND 18-19 Z AND MOV EWD 20 KTS.

227221

7070 WWUS RWRC 292236 TMKC

TTA

The second secon TORNADO WATCH BULLETIN NR 63 WIBIS

VALID...CURRENT-300400Z AXIS ... 20 SE LFT-30 SSF MEI ... 70E/S

FROM NOW UNTIL 10 PM CST THIS MONDAY AFTERNOON AND EVENING.

THE WATCH AREA IS ALONG AND 70 STATUTE MILES EITHER SIDE OF A LINE FROM 20 MILES SOUTHEAST OF LAFAYETTE LOUISIANA TO 30 MILES SOUTH SOUTHEAST OF MERIDIAN MISSISSIPPI.

REMEMBER .. A TORNADO WATCH MEANS CONDITIONS ARE FAVORABLE FOR TORNADOES AND SEVERE THUNDERSTORMS IN AND CLOSE TO THE WATCH AREA... PERSONS IN THESE AREAS SHOULD BE ON THE LOOKOUT FOR THREATENING WEATHER CONDITIONS AND LISTEN FOR LATER STATEMENTS AND POSSIBLE WARNINGS.

C ... TORNADOES AND A FEW SVR TSTMS WITH HAIL SFC AND ALF TO TWO IN. EXTRM TURBC AND SFC WND GUSTS TO 70 KT. SCTD CBS WITH MAX TOPS TO 600. MEAN WIND VECTOR 23035.

D... SQLN EXTNOG FM CNTRL MS SWWD INTO SW LA IS EXPCD TO CONT MVG EWD ABT 30KT WITH CELL MOVMT ENEWD AT ABT 40 TO 50 KT

ZCZC WWUS RWRC 292243 1MKC

ALL

77777

TORNADO WATCH BULLETIN NR 64 WIBIS

VALID ... CURRENT - 300430Z

AXIS ... 30 SSE MEI-30 N CHA... 70E/S

FROM NOW UNTIL 10 30 PM CST THIS MONDAY AFTERNOON AND EVENING.

THE WATCH AREA IS ALONG AND 70 STATUTE MILES EITHER SIDE OF A LINE FROM 30 MILES SOUTH SOUTHEAST OF MERIDIAN MISSISSIPPI TO 30 MILES NORTH OF CHATANOOGA TENNESSEE.

REMEMBER..A TORNADO WATCH MEANS CONDITIONS ARE FAVORABLE FOR TORNADOES AND SEVERE THUNDERSTORMS IN AND CLOSE TO THE WATCH AREA...PERSONS IN THESE AREAS SHOULD BE ON THE LOOKOUT FOR THREATENING WEATHER CONDITIONS AND LISTEN FOR LATER STATEMENTS AND POSSIBLE WARNINGS.

C...TORNADOES AND A FEW SVR TSTMS WITH HAIL SFC AND ALF TO TWO IN. EXTRM TURBC AND SFC WND GUSTS TO 70 KT. SCTD CBS WITH MAX TOPS TO 600. MEAN WIND VECTOR 23035.

D... SOLN EXTNOG FM CNTRL MS SWWD INTO SW LA IS EXPOD TO CONT MVG EWD ABT 30KTWITH CELL MOVMT ENEWD AT ABT 40 TO 50 KT

ZCZC WWUS RWRC 292331

111

77777

TORNADO WATCH BULLETIN NR 65 WIBIS

VALID...300000-300600Z

AXIS ... 30 SW ARG-50 NW FTK-... 70E/S REPLACES WW 62

THE PROPERTY WAS DELIVED AS THE

THE WATERIAN DESIGNED TO SERVICE TO SERVICE OF THE NORTHEAST ARKANSAS
PORTIONS OF SOUTH CENTRAL AND SOUTHEAST MISSOURT
NORTHWEST AND A SMALL BORTLON OF MISSOURT NORTHWEST AND A SMALL PORTION OF MIDDLE TENNESSEE

... MAGOR ...

WATCH AREA LOOKOUT FOR THREATENING WEATHER CONDITIONS AND FOR LATER STATEMENTS AND POSSIBLE WARNINGS.

B...OTHER WATCH INFORMATION ..

THIS TORNADO WATCH REPLACES TORNADO WATCH NUMBER 62 ISSUED AT 10.57 AM CST. WATCH NUMBER WILL NOT BE IN EFFECT AFTER SIX PM.

C ... TORNADOES AND A FEW SVR TSTMS WITH HAIL SEC AND ALF TO TWO IN. EXTRM TURBC AND SFC WND GUSTS TO 70 KT. SCTD CBS WITH MAX TOPS TO 550. MEAN WIND VECTOR 23060.

D ... SOLN CRNTLY EXTNDG FM SE MO THRU NE AR INTO SW AR EXPCD TO

E...OTR TSTMS ...TSTM ACTVTY IN EXTRM NE TX AND SW TO SCNTRL AR IS EXPOD TO CONT ACTIVE NEXT THREE HRS WITH ISOLD CELLS RCHG SVR LIMITS. .. MAGOR ..

LLA

ZZZZZ

TORNADO WATCH BULLETIN NR 66 WIBIS

VALID. . . CURRENT-300700Z

AXIS .. 20 NW GL H- 10 NW BNA .. 60 E/S

NNNN

A... THE NATION.
POSSIBILITY OF TORNAULL
AND DAMAGING WINDS FOR



A PORTION OF SOUTHEAST AND EAST CENTRAL ARKAIN MOST OF NORTHERN AND A PORTION OF WEST MISSISSIPPI MOST OF WEST AND A LARGE PORTION OF MIDDLE TENNESSEE A SMALL PORTION OF NORTHWEST ALABAMA AND A SMALL PORTION OF SOUTH KENTUCKY

FROM NOW UNTIL 01.00 AM OST THIS MONDAY NIGHT AND EARLY TUESDAY

THE WATCH AREA IS ALONG AND 60 STATUTE WILES EITHER SIDE OF A LINE FROM 20 MILES NORTHWEST OF GREENVILLE MISSISSIPPI TO 10 MILES NORTHWEST OF NASHVILLE TENNESSEE.

REMEMBER.. A TORNADO WATCH MEANS CONDITIONS ARE FAVORABLE FOR TORNADOES AND SEVERE THUNDERSTORMS IN AND CLOSE TO THE WATCH AREA...PERSONS IN THESE AREAS SHOULD BE ON THE LOOKOUT FOR THREATENING WEATHER CONDITIONS AND LISTEN FOR LATER STATEMENTS AND POSSIBLE WARNINGS.

C...TORNADOES AND A FEW SYR TSTMS WITH HAIL SEC AND ALF TO TWO IN. EXTRM TURBO AND SEC WIND GUSTS TO 70 KT. SCTD CBS WITH MAX TOPS TO 550. MEAN WIND VECTOR 24060.

D... SOLN CRNTLY EXTNOG FM W IN INTO SE AR EXPCO TO CONT MOVE SE ABT 20K WITH CELLS MOVE NE AT LOK.

.. MAGOR ..

ZC ZC WWUS RWRC 300535 TMK C

ALL

ZZZZZ

TORNADO WATCH BULLETIN NR 67 WIBIS

WALID ... CURRENT-301000Z

AXIS...40 SE MCB-TCL...70E/S...

AND DAMAGING WINDS TOR

PORTIONS OF SOUTHERN AND EASTERN MISSISSIPPI AND A PORTION OF WESTERN ALALBAMA

FROM NOW UNTIL 4 AM CST THIS MONDAY NIGHT AND EARLY TUESDAY MORNING.

THE WATCH AREA IS ALONG AND 70 STATUTE MILES EITHER SIDE OF A LINE FROM 40 SOUTHEAST OF MCCOMB MISSISSIPPI TO TUSCALOOSA ALABAMA.

REMEMBER..A TORNADO WATCH MEANS CONDITIONS ARE FAVORABLE FOR TORNADOES AND SEVERE THUNDERSTORMS IN AND CLOSE TO THE WATCH AREA...PERSONS IN THESE AREAS SHOULD BE ON THE LOOKOUT FOR THREATENING WEATHER CONDITIONS AND LISTEN FOR LATER STATEMENTS AND POSSIBLE WARNINGS.

C...TORNADOES AND A FEW SVR TSTMS WITH HAIL SFC AND ALF TO TWO IN. EXTRM TURBC AND SFC WND GUSTS TO 70 KT. SCTD CBS WITH MAX TOPS TO 550. MEAN WIND VECTOR 23050.

D...ZONE OF TSTMS INTSFYG IN SW CORNER MS IS EXPCD TO MOV NEWD AT 40K.

E...OTR TSTMS ..JETSTRM STRUCTURE INDCTS PSBLTY NEW ISTM ACTIVTY MAY GENERATE BFR DAWN IN EXTRM SCNTRL AND SE TEX ...THIS AREA SHUD BE MONITORED FOR SIGNS OF DVLPMT.

11A ZCZC WBC552 WWUS9 K MK C 300852 MK C WW 300852 MAR 30 0 8 5 8 66

ZZZZZ

MK C 3 Ø Ø 852

BULLETIN - IMMEDIATE BROADCAST REQUESTED TORNADO WATCH NUMBER 68 NATIONAL WEATHER SERVICE KANSAS CITY MO 2 52 AM CST TUE MARCH 30 1976

A...THE NATIONAL SEVERE STORMS FORECAST CENTER SAYS THERE IS A POSSIBILITY OF TORNADOES AND SEVERE THUNDERSTORMS WITH LARGE HAIL AND DAMAGING WINDS FOR

.. PORTIONS OF SOUTH CENTRAL AND SOUTHEAST TEXAS ..

FROM NOW UNTIL 8 00 AM CST THIS TUESDAY MORNING ..

THE WATCH AREA IS ALONG AND 60 STATUTE MILES EITHER SIDE OF A LINE FROM HONDO TEXAS TO 20 STATUTE MILES SOUTHEAST OF LUFKIN

TEXAS ..

REMEMBER..A TORNADO WATCH MEANS CONDITIONS ARE FAVORABLE FOR TORNADOES AND SEVERE THUNDERSTORMS IN AND CLOSE TO THE WATCH AREA...PERSONS IN THESE AREAS SHOULD BE ON THE LOOK OUT FOR THREATENING WEATHER CONDITIONS AND LISTEN FOR LATER STATEMENTS AND POSSIBLE WARNING.

C...TORNADOES AND A FEW SVR TSTMS WITH HAIL SFC AND ALF TO 2 1/2 IN. EXTRM TURBC AND SFC WND GUSTS TO 65 KT. SCTD CBS WITH MAX TOPS TO 580. MEAN WIND VECTOR 25050.

D...RPD TSTM DVLPMNT IN VRY UNSTBL AMS VCNTY FNTL BNDRY IN RESPONSE TO SECONDARY VORT MAX..

..WILSON ..

ZCZC WWUS RWRA 301801

ZZZZZ

SVR TSTM WATCH BULLETIN NR 69 WIBIS VALID 301900-310000Z AXIS DAY-70 NE MBS...70 E/S SELS

THE NATIONAL SEVERE STORMS FORECAST CENTER HAS CANCELLED SEVERE THUNDERSTORM WATCH NUMBER 69 ISSUED AT 1.05 PM EST FOR...

PORTIONS OF EASTERN LOWER MICHIGAN PORTIONS OF NORTHERN AND WESTERN OHIO A PORTION OF NORTHEAST INDIANA THE SOUTHERN PORTION OF LAKE HURON AND WESTERN LAKE ERIE.

... GALWAY ...

NNNN ZCZC WWUS RWRB 302257 +MKC

4 4 A

ZZZZZ

TORNADO WATCH BULLETIN NR 70 WIB IS

VALID. . . CURRENT-310300 Z

AXIS .. 20 SSE HEZ-TOL .. . 45E/S

AND PORTIONS OF WEST CENTRAL ALABAMA

FROM NOW UNTIL 9 PM CST THIS TUESDAY AFTERNOON AND EVENING.

THE WATCH AREA IS ALONG AND 45 STATUTE MILES EITHER SIDE OF A LINE FROM 20 MILES SOUTH SOUTHEAST OF NATCHEZ MISSISSIPPI TO TUSCALOOSA ALABAMA.

REMEMBER..A TORNADO WATCH MEANS CONDITIONS ARE FAVORABLE FOR TORNADOES AND SEVERE THUNDERSTORMS IN AND CLOSE TO THE WATCH AREA...PERSONS IN THESE AREAS SHOULD BE ON THE LOOKOUT FOR THREATENING WEATHER CONDITIONS AND LISTEN FOR LATER STATEMENTS AND POSSIBLE WARNINGS.

C...TORNADOES AND A FEW SVR TSTMS WITH HAIL SFC AND ALF TO TWO IN. EXTRM TURBC AND SFC WND GUSTS TO 70 KT. SCTD CBS WITH MAX TOPS TO 550. MEAN WIND VECTOR 24045.

D...ISLOD TSTM CELLS IN WCNTRL MS EXPCD TO CONT MOVE EWD 45-60K WITH INCRSE CHUNGE FLOW FM GULF INTO BNDY EXTNOR W TO E THRU MS AND AL.

MAR 31 0 4 25 66

ZCZC WWUS RWRB 310423 + MKC

LLA

277.77

TORNADO WATCH BULLETIN NR 71 WIBIS

VALID. . . 3105 00-311000Z

AXIS ... 10 SW HBG-35 SSE ANB. .. 70 E/S

"SOUTHEASTERN AND A PORTION OF EAST CENTRAL MISSISSIPPI AND MOST OF SOUTHERN AND CENTRAL ALABAMA

WEDNESDAY MORNING.

THE WATCH AREA IS ALONG AND 70 STATUTE MILES EITHER SIDE OF A LINE FROM 10 MILES SOUTHWEST OF HATTIESBURG MISSISSIPPI TO 35 MILES SOUTH SOUTHEAST OF ANNISTON ALABAMA.

REMEMBER. A TORNADO WATCH MEANS CONDITIONS ARE FAVORABLE FOR TORNADOES AND SEVERE THUNDERSTORMS IN AND CLOSE TO THE WATCH AREA. PERSONS IN THESE AREAS SHOULD BE ON THE LOOKOUT FOR THREATENING WEATHER CONDITIONS AND LISTEN FOR LATER STATEMENTS AND POSSIBLE WARNINGS.

C...TORNADOES AND A FEW SVR TSTMS WITH HAIL SEC AND ALF TO TWO IN. EXTRM TURBC AND SEC WND GUSTS TO 70 KT. SCTD CBS WITH MAX TOPS TO 550. MEAN WIND VECTOR 23545.

D... WAVE FRMG IN NE CORNER OF SE LA IS EXPCD TO INTSFY AND MOV NEWD TO INCRS CNVGC OF GULF AIR INTO WARM FNTL BNDY EXTNDG EWD THRU SCNTRL AL.

.. MAGOR ..

WWUS RWRB 310912

MKC

11A

TORNADO WATCH BULLETIN NR 72 WIBIS

VALID 311000Z-311600Z

AXIS 40 SW SEM-20 N AHN....70 E/S

REPLACES WW 71 END SENT 0914Z IM

NNN

FOR LATER STATEMENTS AND POSSIBLE WARNINGS.

B... OTHER WATCH INFORMATION ..

THIS TORNADO WATCH REPLACES TORNADO WATCH NUMBER 71 ISSUED AT 10 31 PM CST. WATCH NUMBER 71 WILL NOT BE IN EFFECT AFTER 4 AM CST.

C...TORNADOES AND A FEW SVR TSTMS WITH HAIL SFC AND ALF TO 2 IN. EXTRM TURBC AND SFC WND GUSTS TO 70 KT. SCTD CBS WITH MAX TOPS TO 550. MEAN WIND VECTOR 23050.

D...STG TSTM ACTVY EXPCD TO CONT MOVG NEWD INTO GA WITH STGST ACTVY VCNTY PSEUDO WRM FNT.

.. WILSON ..

ZCZC WWUS RWRB 311442 MKC ZZZZZ

1070 MAR 31 14 44 °66

TORNADO WATCH BULLETIN NR 73 WIBIS VALID 311500-312100Z
AXIS 40 S VPS-70 NNE AMG...70 E/S
REPLACES WW 72
SELS

NNNN

.. EXTREME SOUTHEAST ALABAMA

.. PORTION OF SOUTHERN HALF GEORGIA

.. PORTIONS OF THE PANHANDLE AND NORTHERN
FLORIDA

FROM 10.00 AM EST UNTIL 4.00 PM EST THIS WEDNESDAY MORNING AND AFTERNOON.

THE WATCH AREA IS ALONG AND 70 STATUTE MILES EITHER SIDE OF A LINE FROM 40 MILES SOUTH OF VALPARISO FLORIDA TO 70 MILE NORTH NORTHEAST OF ALMA GEORGIA.

REMEMBER..A TORNADO WATCH MEANS CONDITIONS ARE FAVORABLE FOR TORNADOES AND SEVERE THUNDERSTORMS IN AND CLOSE TO THE WATCH AREA...PERSONS IN THESE AREAS SHOULD BE ON THE LOOKOUT FOR THREATENING WEATHER CONDITIONS AND LISTEN FOR LATER STATEMENTS AND POSSIBLE WARNINGS.

B...OTHER WATCH INFORMATION ..

THIS TORNADO WATCH REPLACES TORNADO NUMBER 72 ISSUED AT 4.20 AM EST. WATCH NUMBER 72 WILL NOT BE IN EFFECT AFTER 10.00 AM EST.

C...TORNADOES AND A FEW SVR TSTMS WITH HAIL SFC AND ALF TO 1 IN IN. EXTRM TURBC AND SFC WND GUSTS TO 65 KT. SCTD CBS WITH MAX TOPS TO 500. MEAN WIND VECTOR 24040.

D...TSTMS SRN AL WRN FL PNHDL EXPCD TO RMN INTS AND MOV INTO SRN GA AND ACRS NRN FL.

... GALWAY ...

WWUS RWRB 312020 TMKC 72777

MAR 31 20 20 66

TORNADO WATCH BULLETIN NR 74 WIBIS VALID 312100-010100Z AXIS AQQ-70 E MCN...60 E/S REPLACES WW 73 SELS

NNNN

LOOK OUT FOR THREATENING TO THE MARNINGS. FOR LATER STATEMENTS AND POSSIBLE WARNINGS.

B...OTHER WATCH INFORMATION ..

THIS TORNADO WATCH REPLACES TORNADO WATCH NUMBER 73 ISSUED AT 8.50 AM CST. WATCH NUMBER 73 WILL NOT BE IN EFFECT AFTER 4.00 PM EST.

C...TORNADOES AND A FEW SVR TSTMS WITH HAIL SFC AND ALF TO 1 IN. EXTRM TURBO AND SFC WND GUSTS TO 65 KT. SCTD CBS WITH MAX TOPS TO 500. MEAN WIND VECTOR 24040.

D. . . TSTMS EXPCD TO RMN INTS THRU SRN GA AND NRN FL NXT 3 TO 4 HRS CONTD TO MOV EWD ABT 20 KTS.

... GALWAY ...

NNNN ZCZC WWUS RWRB #620#3

ZZZZZ

TOR NADO WATCH BULLETIN NR 75 WIBIS

VAL ID. . . 0 62 100-070000 Z

AXIS ... 50 W TPA-20 NE DAB ... 50E/S

A. . . THE NATIONAL SEVERE STORMS WITH LANGE MALE AND DAMAGING WINDS FOR

PORTIONS OF CENTRAL AND NORTH CENTRAL FLORIDA

FROM 4 PM EST UNTIL 7 PM EST THIS TUESDAY AFTER NOON AND EVENING.

THE WATCH AREA IS ALONG AND 50 STATUTE MILES EITHER SIDE OF A LINE FROM 50 MILES WEST OF TAMPA FLORIDA TO 20 MILES NORTHEAST OF DAYTONA BEACH FLORIDA.

REMEMBER.. A TORNADO WATCH MEANS CONDITIONS ARE FAVORABLE FOR TORNADOES AND SEVERE THUNDERSTORMS IN AND CLOSE TO THE WATCH AREA...PERSONS IN THESE AREAS SHOULD BE ON THE LOOKOUT FOR THREATENING WEATHER CONDITIONS AND LISTEN FOR LATER STATEMENTS AND POSSIBLE WARNINGS.

C... TORNADOES AND A FEW SVR TSTMS WITH HAIL SFC AND ALF TO ONE IN. EXTRM TURBC AND SFC WND GUSTS TO 60 KT. SCTD CBS WITH MAX TOPS TO 48%. MEAN WIND VECTOR 24030.

D...TSTM CELLS INTSFYG IN ERN GLF MEX ABT 60 W TPA ARE EXPCD TO CONT MOVG ENEWD AT 35 TO 40K TO INCRS CNVGC ALG BNDY EXTNDG E TO W THRU ECNTRL FL.

E... OTR TSTMS .. ACTVTY WILL CONT TO BE MONITORED IN WRN OK AND SCNTRL KS FOR TSTM ACTVTY... SINCE THIS ZONE IS WITHIN AREA OF CSDBL LOW TO MID LVL WIND SHEAR IT REMAINS A THREAT.

NNNN ZC 7C WWUS RWRC 072113 TMK C

27277

SVR TSTM WATCH BULLETIN NR 76 WIBIS

VALID...072200-0803007

AXIS ... 60 WSW AUS- 70 N ABI ... 60E/S

A... THE NALLUNDE POSSIBILITY OF SEVERE THUNDERSION AND DAMAGING WINDS FOR

> A LARGE PORTION OF CENTRAL TEXAS... AND A SMALL PORTION OF NORTHWEST TEXAS.

FROM 4 FM CST UNTIL 9 PM CDT THIS WEDNESDAY AFTERNOON AND FUENTNG.

THE WATCH AREA IS ALONG AND 60 STATUTE MILES EITHER SIDE OF A LINE FROM 70 STATUTE MILES NORTH OF ABILENE TEXAS TO 60 STATUTE MILES WEST SOUTHWEST OF AUSTIN TEXAS.

REMEMBER. . A SEVERE THUNDERSTORM WATCH MEANS CONDITIONS ARE FAVORABLE FOR SEVERE THUNDERSTORMS IN AND CLOSE TO THE WATCH AREA...PERSONS IN THESE AREAS SHOULD BE ON THE LOOKOUT FOR THREATENING WEATHER CONDITIONS AND LISTEN FOR LATER STATEMENTS AND POSSIBLE WARNINGS.

C...A FEW SVR TSTMS WITH HAIL SFC AND ALF TO 2 IN. EXTRM TURBO AND SFC WND GUSTS TO 60 KT. A FEW CBS WITH MAX TOPS TO 500. MEAN WIND VECTOR 24030.

D...TSTM ACTVIY DVLPG RPDLY ALG DRY LN EXPCD TO INTNSFY AND MOV FWD ...OTHER ACTIVTY LKLY TO DVLP ALG OLD ACTIVTY BDRY THRU AXIS OF WATCH AREA.

SHV-HSV-ZUZL WHUS RWRC 872338 MKC

77777

TORNADO WATCH BULLETIN NR 77 WIBIS

VALID 080000Z-080500Z

AXIS 30 WSW LLO-PSX ... 70 E/S

REPLACES NW 76

END SENT 2340Z IM

FROM & MY UST UNTIL 11 PM CST THIS WEDENSDAY EVENING.

THE WATCH AREA IS ALONG AND 70 STATUTE MILES EITHER SIDE OF A WE FROM 30 STATUTE MILES WEST SOUTHWEST OF LL AND TEXAS TO PALACIOS TEXAS.

REMEMBER . . A TORNADO WATCH MEANS CONDITIONS ARE FAVORABLE FOR TORNADOES AND SEVERE THUNDERSTORMS IN AND CLOSE TO THE WATCH AREA ... PERSONS IN THESE AREAS SHOULD BE ON THE LOOKOUT FOR THREATENING WEATHER CONDITIONS AND LISTEN FOR LATER STATEMENTS AND POSSIBLE WARNINGS.

B... OTHER WATCH INFORMATION ..

THIS TORNADO WATCH REPLACES SEVERE THUNDERSTORM WATCH NUMBER 76 ISSUED AT 3 24 PM CST. WATCH NUMBER 76 WILL NOT BE IN EFFECT AFTER 6 PM CST.

C ... TORNADOES AND A FEW SVR TSTMS WITH HAIL SEC AND ALF TO 2 IN. EXTRM TURBO AND SEC WND GUSTS TO 65 KT. SCTD CBS WITH MAX TOPS TO 550. MEAN WIND VECTOR 28025.

D... TSTMS EXPOD TO INTNSFY ALG OLD SQLN BORY IN RESPONSE TO 500 MB VORT CHTR MOVE SEND 25 TO 30 KTS.

.. WILSON ..

NNNN

APRILL 1 9 5 1, 66 88

ZCZC WWUS RWRB 081949 +MKC

72222

TORNADO WATCH BULLETIN NR 78 WIBIS

VALID...CURRENT-090030Z

AXIS... 10 NW SRQ-VRB... 60E/S

TO VERO BEACH FLORIDA.

REMEMBER..A TORNADO WATCH MEANS CONDITIONS ARE FAVORABLE FOR TORNADOES AND SEVERE THUNDERSTORMS IN AND CLOSE TO THE WATCH AREA...PERSONS IN THESE AREAS SHOULD BE ON THE LOOKOUT FOR THREATENING WEATHER CONDITIONS AND LISTEN FOR LATER STATEMENTS AND POSSIBLE WARNINGS.9

C...TORNADOES AND A FEW SVR ISTMS WITH HAIL SFC AND ALF TO 2 IN. EXTRM TURBC AND SFC WND GUSTS TO 60 KT. SCTD CBS WITH MAX TOPS TO 550. MEAN WIND VECTOR 24035.

D... IMPULSE MVG EWD ACRS GULF WILL COMBINE WITH MOIST UNSTABLE AIR NR E-W FNT TO INTENSIFY TSTM ACTVTY.

. . HALES . .

APR 11 20 59'66

OT TAI

ZCZC WWUS RWRC 112056

*MKC. THE DESTRUCTIONS DEVENT STEWER RESERVED SERVED SERVE

ZZZZZ

SVR TSTM WATCH BULLETIN NR 79 WIBIS

VALID 112130-120100Z

AXIS 35 W LIT-50 E MKL....45 E/S

END 2057Z IM

NNNN

MEAN WIND VECTOR 28030.

D...LN TSTMS DVLPG ALG CLD FNT EXPCD TO INTENSIFY WITH APCH OF S/WV TRF FM NW. ALSO SML LOW ALG FNT INCRG CNVGC.

.. HALES ..

MMNR BMBC ISI8SS

+WKC

44444

TORNADO WATCH BULLETIN UR 80 WIBIS

VALID 121930-1301002

AXIS 60 S HCA-45 NE LAW ... 60 E/S

END SENT 1824Z IM

PORTIONS OF WEST CENTRAL AND NORTH CENTRAL TEXAS

FROM 1 30 PM CST UNTIL 7 00 PM CST THIS MONDRY AFTERNOON AND

THE WATCH AREA IS ALONG AND GO STATUTE MILES EITHER SIDE OF A STATUTE MILES SOUTH OF BIG SPRING TEXAS TO AS STATUTE MILES NORTHEAST OF LAWTON OKLAHOMA.

REMEMBER. A TORNADO WATCH MEANS CONDITIONS ARE FAVORABLE FOR WATCH AREA. PERSONS IN THESE AREAS SHOULD BE ON THE WATCH AREA. PERSONS IN THESE AREAS SHOULD BE ON THE FOR THREATENING WEATHER CONDITIONS AND LISTEN FOR LATER STATEMENTS AND POSSIBLE WARNINGS.

C...TORNADOES AND A FEW SVR TSTMS WITH HAIL SFC AND ALF TO S TOPS TO 500. MEAN WIND VECTOR SSSSS.

WK DIFFLUENCE AND SUBTROPICAL JET OVER WW.

... HALES...

ZCZ C WWUS RWRC 142110

APR 14 21 13'66

TMKC

ZZZZZ

TORNADO WATCH BULLETIN NR 81 WIBIS

VALID 142200Z-150400Z

AXIS 45 S MAF-60 N CDS 70 E/S

END SENT 2112Z IM

NNN

TOPS TO 550. MEMN ****

D...TSTMS DEVELOPING ALONG DRY LINE IN W TX EXPCTD TO MOVE NORTHEASTWARD AT 40 TO 50 KT.

E...OTR TSTMS ...TSTMS INCREASING IN N CNTRL KS AND S CNTRL NE MAY REQUIRE WATCH LATER THIS AFTERNOON.

.. WILSON ..

ZCZC WWUS RWRD 142235 +MKC

APR 14 9 3/194 376

ZZZZZ

TORNADO WATCH BULLETIN NR 82 WIBIS VALID CURRENT TIL 150500Z

AXIS 60 S RSL-25 NW OMA...70 E/S

POSSIBILITY OF TORNADOES AND SEVERE IMUNDERSTORIS WITH LAND AND DAMAGING WINDS FOR

PORTIONS OF CENTRAL AND EASTERN KANSAS SOUTHEAST NEBRASKA EXTREME SOUTHWEST IOWA

FROM CURRENT TIME UNTIL 11.00 PM CST THIS WEDNESDAY AFTERNOON AND EVENING.

THE WATCH AREA IS ALONG AND 70 STATUTE MILES EITHER SIDE OF A LINE FROM 60 MILES SOUTH OF RUSSELL KANSAS TO 25 MILES NORTHWEST OF OMAHA NEBRASKA.

REMEMBER..A TORNADO WATCH MEANS CONDITIONS ARE FAVORABLE FOR TORNADOES AND SEVERE THUNDERSTORMS IN AND CLOSE TO THE WATCH AREA...PERSONS IN THESE AREAS SHOULD BE ON THE LOOKOUT FOR THREATENING WEATHER CONDITIONS AND LISTEN FOR LATER STATEMENTS AND POSSIBLE WARNINGS.

C...TORNADOES AND A FEW SVR TSTMS WITH HAIL SFC AND ALF TO 11/2 IN. EXTRM TURBC AND SFC WND GUSTS TO 65 KT. SCTD CBS WITH MAX TOPS TO 550. MEAN WIND VECTOR 24035.

D...TSTMS VCNTY LBL DDC HSI NEWD INTO NE NE EXPCD TO MOV EWD 15-20 KT AND RMN INTS NXT 4 TO 5 HRS.

... GALWAY ...

NNNNV++A ZCZ C WWUS RWRC 150252 +MKC

APR 15 0 2 5 4 166

77777

TORNADO WATCH BULLETIN NR 83 WIBIS VALID 150300-150800Z AXIS 70 W CSM-60 E DDC...70 E/S SELS

seve in the new min in it is in

NNNN

A...THE NATIONAL SEVERE STORMS FORECAST CENTER SAYS THERE IS A POSSIBILITY OF TORNADOES AND SEVERE THUNDERSTORMS WITH LARGE HAIL AND DAMAGING WINDS FOR

... PORTIONS OF SOUTHWEST AND SOUTH CENTRAL KANSAS ...

... A LARGE PORTION OF NORTHWEST OKLAHOMA ...

... AND THE NORTHEAST PORTION OF THE TEXAS PANHANDLE ...

FROM 9 PM CST UNTIL 2 AM CST THIS WEDNESDAY EVENING AND EARLY THURSDAY MORNING.

THE WATCH AREA IS ALONG AND 70 STATUTE MILES EITHER SIDE OF A LINE FROM 70 STATUTE MILES WEST OF CLINTON OKLAHOMA TO 60 STATUTE MILES EAST OF DODGE CITY KANSAS.

REMEMBER..A TORNADO WATCH MEANS CONDITIONS ARE FAVORABLE FOR TORNADOES AND SEVERE THUNDERSTORMS IN AND CLOSE TO THE WATCH AREA...PERSONS IN THESE AREAS SHOULD BE ON THE LOOKOUT FOR THREATENING WEATHER CONDITIONS AND LISTEN FOR LATER STATEMENTS AND POSSIBLE WARNINGS.

C...TORNADOES AND A FEW SVR TSTMS WITH HAIL SFC AND ALF TO 3 IN. EXTRM TURBC AND SFC WND GUSTS TO 65 KT. SCTD CBS WITH MAX TOPS TO 550. MEAN WIND VECTOR 22035.

D...TSTMS FM JUST S GCK THRU TEX PNHDL INTO W TEX CONT STG AND MOVG EWD 15-20 KT.

MINNYTIA ZC ZC WWUS RWRD 150325

ZZZZZ

TORNADO WATCH BULLETIN NR 84 WIBIS AXIS HBR-60 W SJT...70 E/S REPLACES WW 81

APR 15 03 29 166

SELS

NNNN

... AND CALL

FROM 10 PM CST UNTIL 3 AM CST THIS WELL-EARLY THURSDAY MORNING .

THE WATCH AREA IS ALONG AND 70 STATUTE MILES EITHER SIDE OF A LINE FROM HOBART OK LAHOMA TO 60 STATUTE MILES WEST OF SAN ANGELO TEXAS.

REMEMBER . . A TORNADO WATCH MEANS CONDITIONS ARE FAVORABLE FOR TORNADOES AND SEVERE THUNDERSTORMS IN AND CLOSE TO THE WATCH AREA ... PERSONS IN THESE AREAS SHOULD BE ON THE LOOK OUT FOR THREATENING WEATHER CONDITIONS AND LISTEN FOR LATER STATEMENTS AND POSSIBLE WARNINGS.

B...OTHER WATCH INFORMATION ..

TH IS TORNADO WATCH REPLACES TORNADO WATCH NUMBER 81 ISSUED AT 3 15 PM CST. WATCH NUMBER 81 WILL NOT BE IN EFFECT AFTER 10 PM CST.

C ... TORNADOES AND A FEW SVR TSTMS WITH HAIL SFC AND ALF TO 3 IN. EXTRM TURBC AND SFC WND GUSTS TO 65 KT. SCTD CBS WITH MAX TOPS TO 560. MEAN WIND VECTOR 22035.

D...LN TSTMS IN W TX RMNS STG AND CONTS TO MOV EWD 15-20 KT.

.. GALWAY ..

ZCZC VVUS RVRC 151651 +MKC APR 15 18 54 66

HA

ZZZZZ

TORNADO WATCH BLTN NR 85 WIBIS VALID 1800-1600007 AXIS 605 MAF-40WNW GAG...70 E/S

SELS MKC 1652Z RK

NNNNA

A... THE NATIONAL SEVERE SIGNAL CENTER SAYS THERE IS A POSSIBILITY OF TORNADOES AND SEVERE THUNDERSTORMS WITH LARGE HAIL AND DAMAGING WINDS FOR

A LARGE PORTION OF WEST TEXAS AND A PORTION OF WESTERN OKLAHOMA

FROM NOON CST UNTIL 6 PM CST THIS THURSDAY AFTERNOON.

THE WATCH AREA IS ALONG AND 70 STATUTE MILES EITHER SIDE OF A LINE FROM 40 STATUTE MILES WEST NORTHWEST OF GAGE OKLAHOMA TO 60 STATUTE MILES SOUTH OF MIDLAND TEXAS.

REMEMBER..A TORNADO WATCH MEANS CONDITIONS ARE FAVORABLE FOR TORNADOES AND SEVERE THUNDERSTORMS IN AND CLOSE TO THE WATCH AREA...PERSONS IN THESE AREAS SHOULD BE ON THE LOOKOUT FOR THREATENING WEATHER CONDITIONS AND LISTEN FOR LATER STATEMENTS AND POSSIBLE WARNINGS.

C...TORNADOES AND A FEW SVR TSTMS WITH HAIL SFC AND ALF TO 2 IN. EXTRM TURBC AND SFC WND GUSTS TO 70 KT. SCTD CBS WITH MAX TOPS TO 500. MEAN WIND VECTOR 20030.

D...LN OF TSTMS ERN NM MOVG EWD AT 25 TO 30 KT AS CELLS MOV NEWD AT ABT 30 KT.

E...OTR TSTMS WATCH MAY BE REQUIRED DURG THE ERLY AFTN FOR PINS OF CNTRL OK AND PINS OF KANS.

.. WILSON ..

7.C7.C WWUS RWRC 151930 +MKC

WEE 1; 10 35.88

TIA

77777

TORNADO WATCH BLTN NR 86 WIBIS VALID 152100-160300Z AXIS GOESE SJT-30N END ... 70 E/S

SELS MKC 1930Z RK CHARLES AND TELEVISION THERESE STREET, WITCHES AND THE SAME STREET, WAS AND THE SAME STREET, WAS

. THE WATCH AREA IS ALONG AND TO STATUTE MILES EITHER SIDE OF A LINE FROM 60 STATUTE MILES EAST SOUTHEAST OF SAN ANGELO TEXAS TO 30 MILES NORTH OF ENID OKLAHOMA .. REMEMBER . . A TORNADO WATCH MEANS CONDITIONS ARE FAVORABLE FOR TORNADOES AND SEVERE THUNDERSTORMS IN AND CLOSE TO THE WATCH AREA... PERSONS IN THESE AREAS SHOULD BE ON THE LOOKOUT FOR THREATENING WEATHER CONDITIONS AND LISTEN FOR LATER STATEMENTS AND POSSIBLE WARNINGS.

C... TORNADOES AND A FEW SVR TSTMS WITH HAIL SFC AND ALF TO 2 1/2 IN. EXTRM TURBC AND SEC WND GUSTS TO 70 KT. SCTD CBS WITH MAX TOPS TO 590. MEAN WIND VECTOR 21545.

D...STG TSTMS EXPCD IN UNSTBL AMS IN FVBL AREA OF UPR LVL DIFFLUENCE. TSTMS EXPCD TO DVLP AND SQLN IN OK VCNTY PSEUDO WRM FNT.

E...OTR TSTMS .. WATCH MAY BE RORD SOON INTO PINS KS AND SRN NE. .. WILSON ...

ZCZC WUS RVRC 152103 TMKC

IA

APR 15 11 05 66

ZZZZZ

TORNADO WATCH BLTN NR 87 WIBIS VALID 152200-160300Z AXIS 70SE DDC-30NW LNX ... 70 E/S

SELS MKC 2103Z RK

3 13 PM CST THU APR 15 1976

A...THE NATIONAL SEVERE STORMS FORECAST CENTER SAYS THERE IS A POSSIBILITY OF TORNADOES AND SEVERE THUNDERSTORMS WITH LARGE HAIL AND DAMAGING WINDS FOR

... MUCH OF CENTRAL KANSAS ..

... PORTIONS OF SOUTH CENTRAL AND SOUTHEAST NEBRASKA...

FROM 4 00 PM CST UNTIL 9 00 PM CST THIS THURSDAY AFTERNOON AND

THE WATCH AREA IS ALONG AND 70 STATUTE MILES EITHER SIDE OF A LINE FROM 70 STATUTE MILES SOUTHEAST OF DODGE CITY KANSAS TO

REMEMBER . . A TORNADO WATCH MEANS CONDITIONS ARE FAVORABLE FOR TORNADOES AND SEVERE THUNDERSTORMS IN AND CLOSE TO THE WATCH AREA... PERSONS IN THESE AREAS SHOULD BE ON THE LOOKOUT FOR THREATENING WEATHER CONDITIONS AND LISTEN FOR LATER STATEMENTS AND POSSIBLE WARNINGS.

C...TORNADOES AND A FEW SVR TSTMS WITH HAIL SFC AND ALF TO 2
IN. EXTRM TURBC AND SFC WND GUSTS TO 65 KT. SCTD CBS WITH MAX TOPS TO 540. MEAN WIND VECTOR 21545.

D... INCRSG TSTM ACTVY EXPCD UNDER UPR LVL DIFFLUENCE AS SHWN .. WILSON...

45.88 DPR 13

ZCZC VVUS RVRD 152141 +MKC

IA

22222

TORNADO WATCH BLTN NR 88 WIBIS VALID 152200-160300Z AXIS SOSW MSN-FNT ... 70 E/S

SELS MKC 2143Z RK

BULLETIN - IMMEDIATE BROADCAST REQUESTED TOR NADO WATCH NUMBER 88 NATIONAL WEATHER SERVICE KANSAS CITY MO 3 50 PM CST THU APR 15 1976

A ... THE NATIONAL SEVERE STORMS FORECAST CENTER SAYS THERE IS A POSSIBILITY OF TORNADOES AND SEVERE THUNDERSTORMS WITH LARGE HAIL AND DAMAGING WINDS FOR

.. PORTIONS OF SOUTHERN WISCONSIN PORTIONS OF NORTHERN ILLINOIS

.. MUCH OF SOUTHERN MICHIGAN ...

.. SOUTHERN LAKE MICHIGAN ...

FROM 4 OG PM CST UNTIL 9 00 PM CST THIS THURSDAY AFTERNOON AND

THE WATCH AREA IS ALONG AND 70 STATUTE MILES EITHER SIDE OF A LINE FROM 50 STATUTE MILES SOUTHWEST OF MADISON WISCONSIN TO

REMEMBER .. A TORNADO WATCH MEANS CONDITIONS ARE FAVORABLE FOR TORNADOES AND SEVERE THUNDERSTORMS IN AND CLOSE TO THE WATCH AREA...PERSONS IN THESE AREAS SHOULD BE ON THE LOOKOUT FOR THREATENING WEATHER CONDITIONS AND LISTEN FOR LATER STATEMENTS AND POSSIBLE VARNINGS.

C ... TORNADOES AND A FEW SVR TSTMS WITH HAIL SFC AND ALF TO 2 IN. EXTRM TURBC AND SFC WND GUSTS TO 65 KT. SCTD CBS WITH MAX TOPS TO 550. MEAN WIND VECTOR 26040.

D...TSTM ACTVY RMNG STG VCNTY OLD SQLN BNDRY WITH TNDCY FOR

MILCON

NN NN LL A ZCZC WW US RWRD 152345 TMKC

77.777

APR 17 10 00 166

MXXXMMXXXX

TOR NADO WATCH BULLETIN NR 89 WIBIS VALID CURRENT TIME TIL 160600Z AXIS 45 W COT-50 NE . CT ... 70 E/S SEL S

FUNTIONS OF SOUTH CENTRAL TEXAS

FROM CURRENT TIME UNTIL MIDNIGHT THIS THURSDAY EVENING.

THE WATCH AREA IS ALONG AND 70 STATUTE WILES EITHER SIDE OF A LINE FROM 45 STATUTE MILES WEST OF COTULLA TEXAS TO 50 STATUTE

MEMBER . A TORNADO WATCH ME ANS CONDITIONS ARE FAVORABLE FOR TORNADOES AND SEVERE THUNDERSTORMS IN AND CLOSE TO THE WATCH AREA. PERSONS IN THESE AREAS SHOULD BE ON THE LOOKOUT FOR THREATENING WEATHER CONDITIONS AND LISTEN FOR LATER STATEMENTS AND POSSIBLE WARNINGS.

C. . TORNADOES AND A FEW SVR TSTMS WITH HAIL SEC AND ALF TO IN. EXTRM TURBE AND SEC WND GUSTS TO 65 KT. SCID CBS WITH MAX TOPS TO 550. MEAN WIND VECTOR 22040.

PINS PAST HR AND EXPCD TO CONT STG NXT 5 HRS. HAS INTSFYD SRN

NNNNTIA ZC ZC WWUS RWRC 160200 TMK C

APR 16 0 2 0 2 66

ZZZZZ TORNADO WATCH BULLETIN NR 90 WIBIS VALID 160300Z-160800Z

AXIS 25 ENE PNC-25 S TPL...70 E/S REPLACES WW 86 SELS

NNNN

AND SECURE OF THE PROPERTY OF THE PARTY OF THE PROPERTY OF THE PARTY O LOOKOUT FOR THREATENING WEATHER CONDITIONS AND LISTEN FOR LATER STATEMENTS AND POSSIBLE VARNINGS.

Character was an analysis and the second sec

B... OTHER WATCH INFORMATION ..

THIS TORNADO WATCH REPLACES TORNADO WATCH NUMBER 86 ISSUED AT 1 45 PM CST. VATCH NUMBER 86 VILL NOT BE IN EFFECT AFTER 9 PM CST.

C...TORNADOES AND A FEW SVR TSTMS WITH HAIL SFC AND ALF TO 3
IN. EXTRM TURBC AND SFC WND GUSTS TO 70 KT. SCTD CBS WITH MAX TOPS TO 520. MEAN WIND VECTOR 22040.

D... LN INTS TSTMS THRU OK AND TX EXPCD TO RMN STG NXT 4 TO 5

... GALWAY

ZCZC WWUS RWRC 160216 †MKC

77777

SVR TSTM WATCH BULLETIN NR 91 WIBIS. VALID 160230Z-160730Z AXIS TOP-25 N FOD...60 E/S REPLACES WW 87 SELS

NNNN

BULLEIN SEVERE THUNDERSTORM WATCH CANCELLATION 10.25 PM CST DAY APR 16 1976

THE NATIONAL SEVERE STORMS FORECAST CENTER HAS CANCELLED SEVERE THUNDERSTORM WATCH NUMBER 91 ISSUED AT 8.25 PM CST FOR...

PORTIONS OF WESTERN IOWA
PORTIONS OF NORTHEAST KANSAS
EXTREME SOUTHEAST NEBRASKA
PORTIONS OF NORTHWEST MISSOURI

... G AL WAY ...

NNNN

NUMBER 87 ISSUED AT 3.13 PM CST. WATCH NUMBER 87 WILL NOT BE IN EFFECT AFTER 8.30 PM CST.

C...A FEW SVR TSTMS WITH HAIL SFC AND ALF TO 1 IN. EXTRM TURBC AND SFC WND GUSTS TO 65 KT. A FEW CBS WITH MAX TOPS TO 450. TEAN WIND VECTOR 25045.

D...LN RPDLY MOVG TSTMS EXTRM ERN NE INTO NE KS EXPCD TO CONT MOVG EWD 40 TO 45 KT.

... GALWAY ...

APR 18 11 32 8M . 76

ZCZC WWUS RWRD 161727 INKO SERVICIONE CTORRE PORTURANT CENTER HAS CAVERLING

ZZZZZ

OF CENTRAL AND MINIMARK BYMEROUSALS TORNADO VATCH BLTN NR 92 VIBIS VALID 161830-2200Z AXIS 40N FAR-GOENE EAU... 70 E/S

SELS MKC 1727Z RK

PORT LOW DE PERSONAL AND MORTHERN PLANTE TA AND NUMINWEST WISCONSIN

Sat annual management FROM 12 30 PM CST UNTIL 4 00 PM CST THIS FRIDAY AFTERNOON.

THE WATCH AREA IS ALONG AND 70 STATUTE MILES EITHER SIDE OF A LINE FROM 40 MILES NORTH OF FARGO NORTH DAKOTA TO 60 MILES

REMEMBER . . A TORNADO WATCH MEANS CONDITIONS ARE FAVORABLE FOR TORNADOES AND SEVERE THUNDERSTORMS IN AND CLOSE TO THE WATCH AREA... PERSONS IN THESE AREAS SHOULD BE ON THE LOOKOUT FOR THREATENING WEATHER CONDITIONS AND LISTEN FOR LATER STATEMENTS AND POSSIBLE WARNINGS.

C...TORNADOES AND A FEW SVR TSTMS WITH HAIL SFC AND ALF TO 1
IN. EXTRM TURBC AND SFC WND GUSTS TO 75 KT. SCTD CBS WITH MAX TOPS TO 450. MEAN WIND VECTOR 21050.

D...TSTMS EXPCD TO INTENSIFY ALG CDFNT AND MOVE RPDLY NEWD.

E...AREA ACRS SRN WI AND NRN IL MAY REQUIRE WW.

.. WILSON ..

APR 17 03 43 66

NNNNTA ZCZC WWUS RWRC 170340

ZZZZZ

TORNADO WATCH BULLETIN NR 93 WIBIS VALID 170400-171000Z AXIS SJT- 70 E GAG...70 E/S SELS

NNNN

FUR LATER STATEMENTS AND POSSIBLE WARNINGS.

C... TORNADOES AND A FEW SVR TSTMS WITH HAIL SEC AND ALF TO 3 IN. EXTRM TURBE AND SEC WND GUSTS TO 70 KT. SCTD CBS WITH MAX TOPS TO 520. MEAN WIND VECTOR 22050.

D... LN TSTMS DVLPG ALG W EDGE OF LO LVL MOIST AXIS THRU WATCH AREA AS SEC LO CNTR MOVS NEWD FM WRN TEX.

.. DAVID ..



ZCZC WWUS RWRC 170646 1MKC

ZZZZZ

TORNADO WATCH BULLETIN NR 94 WIBIS VALID 170730Z-171300Z AXIS 50 WNW END-TOP....45 E/S

END SENT 06472 IM

NNNN

THE WATCH AREA IS ALONG AND 45 STATUTE MILES EITHER SIDE OF A LINE FROM 50 STATUTE MILES WEST NORTHWEST OF ENID OKLAHOMA TO TOPEKA KANSAS.

REMEMBER..A TORNADO WATCH MEANS CONDITIONS ARE FAVORABLE FOR TORNADOES AND SEVERE THUNDERSTORMS IN AND CLOSE TO THE WATCH AREA...PERSONS IN THESE AREAS SHOULD BE ON THE LOOKOUT FOR THREATENING WEATHER CONDITIONS AND LISTEN FOR LATER STATEMENTS AND POSSIBLE WARNINGS.

. ---- ---- -- ---- MUNUMI MUNITING .

C...TORNADOES AND A FEW SVR TSTMS WITH HAIL SFC AND ALF TO 2 IN. EXTRM TURBC AND SFC WND GUSTS TO 80 KT. SCTD CBS WITH MAX TOPS TO 450. MEAN WIND VECTOR 22060.

D...MESO LO MOVG RPDLY NEWD ALG NRLY STNRY FNT WITH INCRSG INFLOW OF MOIST UNSTBL AIR EXPCD TO INTSFY TSTM ACTIVTY THRU WATCH AREA.

WWUS RWRC 170901

APR 17 3 04 AM '76

ZZZZZ

SVR TSTM WATCH BULLETIN NR 95 WIBIS

VALID 1000Z-1600Z

AXIS 45 SSW SEP-45 NE SWO...60 E/S

REPLACES WW 93

END SENT 0903Z IM

SEVERE THUNDERSTORM WATCH NUMBER 95 ISSUED AT 3 18 AM CST FOR...

PORTIONS OF NORTH CENTRAL TEXAS
PORTIONS OF CENTRAL AND EASTERN OKLAHOMA

... HALES ...

MEAN WIND VECTOR 22050.

D...LN OF VERY STG TSTMS TO CONT MVG EWD WITH CONTD CNVRGNC OF MOIST UNSTABLE AIR AGAINST LN IN STG SLY FLOW.

.. HALES ..

ZCZC WWUS RWRC 191854 +MKC APR 19 18 56 66

ALL

77777

TORNADO WATCH BLTN NR 96 WIBIS VALID 192100-200200Z AXIS 60WNW GAG-60S ABI...70 E/S

SELS MKC 18547 RK

NNNN

FROM 3 00 PM CST UNTIL 8 00 PM CST THIS MONDAY AFTERNOON AND EVENING.

THE WATCH AREA IS ALONG AND 70 STATUTE MILES EITHER SIDE OF A LINE FROM 60 STATUTE MILES WEST NORTHWEST OF GAGE OXLAHOMA TO 60 STATUTE MILES SOUTH OF ABILENE TEXAS.

REMEMBER..A TORNADO WATCH MEANS CONDITIONS ARE FAVORABLE FOR TORNADOES AND SEVERE THUNDERSTORMS IN AND CLOSE TO THE WATCH AREA...PERSONS IN THESE AREAS SHOULD BE ON THE LOOKOUT FOR THREATENING WEATHER CONDITIONS AND LISTEN FOR LATER STATEMENTS AND POSSIBLE WARNINGS.

C...TORNADOES AND A FEW SVR TSTMS WITH HAIL SFC AND ALF TO 2 IN. EXTRM TURBO AND SFC WND GUSTS TO 65 KT. SCTD CBS WITH MAX TOPS TO 500. MEAN WIND VECTOR 21030.

D...LINE TSTMS EXPCD TO DVLP ALG DRY LN AND MOVE EWD 20KT.

.. DAVID ..

ZCZC WWUS RWRC 191941 MKC 191941

3°66 u 3 °66

JA

ZZZZZ

TORNADO WATCH BLTN NR 97 WIBIS VALID 191940-200200Z AXIS ACT-20W OKC...70 E/S

SELS MKC 1942Z RK

NNNN

1 45 PM CST MON APR 19 1976

A.. THE NATIONAL SEVERE STORMS FORECAST CENTER SAYS THERE IS A POSSIBILITY OF TORNADOES AND SEVERE THUNDERSTORMS WITH LARGE HAIL AND DAMAGING WINDS FOR

PORTIONS OF NORTH CENTRAL AND NORTHEAST TEXAS AND SOUTHWEST AND SOUTH CENTRAL OKLAHOMA

FROM NOW UNTIL 8 00 PM CST THIS MONDAY AFTER NOON AND EVENING.

THE WATCH AREA IS ALONG AND 70 STATUTE MILES EITHER SIDE OF A LINE FROM WACO TEXAS TO 20 STATUTE MILES WEST OF OKLAHOMA CITY OKLAHOMA.

REMEMBER. . A TOR NADO WATCH MEANS CONDITIONS ARE FAVORABLE FOR TOR NADOES AND SEVERE THUNDERSTORMS IN AND CLOSE TO THE WATCH AREA. . . PERSONS IN THESE AREAS SHOULD BE ON THE LOOKOUT FOR THREATENING WEATHER CONDITIONS AND LISTEN FOR LATER STATEMENTS AND POSSIBLE WARNINGS.

C...TOR NADOES AND A FEW SVR TSTMS WITH HAIL SFC AND ALF TO 2
IN EXTRM TURBC AND SFC WND GUSTS TO 65 KT. SCTD CBS WITH MAX
TOPS TO 550. MEAN WIND VECTOR 21030.

D. . . ACTVTY IN N CNTRL TX AND OKLA EXPCD TO INTENSIFY THRU AFIN IN UNSTEL AMS.

. . DAVID ..

2222

TORNADO WATCH BULLETIN NR 98 WIBIS

VAL ID ... 2002 00 - 2008 00Z

AXIS ... 70 NNW GAG -50 SSW ADM ... 70E/S

REPLACES WW 96 ...

THE PORTION OF TORNADO WATCH NUMBER 98 WHICH PERTAINS TO KANSAS 1205 AM CST TUE APR 20 1710 IS NO LONGER IN EFFECT.

FUSSIBILITY OF TORNADOES AND SEVERE THUNDERSTORMS WITH LARGE HAIL AND DAMAGING WINDS FOR

A LARGE PORTION OF SOUTHERN AND WESTERN OKLAHOMA PORTIONS OF NORTH CENTRAL AND NORTHWEST TEXAS A PORTION OF SOUTHWEST KANSAS.

FROM 8 PM CST UNTIL 2 AM CST THIS MONDAY NIGHT AND EARLY TUESDAY MORNING.

THE WATCH AREA IS ALONG AND 70 STATUTE MILES EITHER SIDE OF A LINE FROM 70 STATUTE MILES NORTH NORTHWEST OF GAGE OKLAHOMA TO 50 STATUTE MILES SOUTH SOUTHWEST OF ARDMORE OKLAHOMA.

REMEMBER .. A TORNADO WATCH MEANS CONDITIONS ARE FAVORABLE FOR TORNADOES AND SEVERE THUNDERSTORMS IN AND CLOSE TO THE WATCH AREA... PERSONS IN THESE AREAS SHOULD BE ON THE LOOKOUT FOR THREATENING WEATHER CONDITIONS AND LISTEN FOR LATER STATEMENTS AND POSSIBLE WARNINGS.

B...OTHER WATCH INFORMATION ...

THIS TORNADO WATCH REPLACES TORNADO WATCH NUMBER 96 ISSUED AT 1.08 PM CST. WATCH NUMBER 96 WILL NOT BE IN EFFECT AFTER

C...TORNADOES AND A FEW SVR TSTMS WITH HAIL SFC AND ALF TO 2 IN. EXTRM TURBC AND SEC WND GUSTS TO 70 KT. SCTD CBS WITH MAX TOPS TO 500. MEAN WIND VECTOR 23525.

D...STG TSTM ACTVTY EXPCD TO CONT ALG LOW LVL MOIST AXIS FM SPS TO GAG AS DRY LN PUSHES NEWD TWD SW OK.

TORNADO WATCH BULLETIN NR 99 WIRIS

WLID ... 200200-2008007

AXIS...50 S SEP-SØ ESE MLC...70E/S

EPLACES WW 97 ...

NNNN

TORNADO WALL NATIONAL WEATHER SERVICE AMITON 7 20 PM CST MON APR 19 1976

A . . . THE NATIONAL SEVERE STORMS FORECAST CENTER SAYS THERE IS H POSSIBILITY OF TORNADOES AND SEVERE THUNDERSTORMS WITH LARGE HAIL AND DAMAGING WINDS FOR

A MAJOR PORTION OF NORTH CENTRAL AND NORTHEAST TEXAS SOUTH CENTRAL AND SOUTHEAST OKLAHOMA AND A SMALL PORTION OF SOUTHWEST ARKANSAS.

FROM EIGHT PM CST UNTIL TWO AM CST THIS MONDAY NIGHT AND EARLY TUESDAY.

THE WATCH AREA IS ALONG AND 70 STATUTE MILES EITHER SIDE OF A LINE FROM FIFTY MILES SOUTH OF STEPHENSVILLE TEXAS TO SIXTY MILES EAST SOUTHEAST OF MACALESTER OKLAHOMA.

REMEMBER. . A TORNADO WATCH MEANS CONDITIONS ARE FAVORABLE FOR TORNADOES AND SEVERE THUNDERSTORMS IN AND CLOSE TO THE WATCH AREA... PERSONS IN THESE AREAS SHOULD BE ON THE LOOKOUT FOR THREATENING WEATHER CONDITIONS AND LISTEN FOR LATER STATEMENTS AND POSSIBLE WARNINGS.

B...OTHER WATCH INFORMATION ..

THIS TORNADO WATCH REPLACES TORNADO WATCH NUMBER 97 ISSUED AT 1.45 PM CST. WATCH NUMBER 97 WILL NOT BE IN EFFECT AFTER 8 PM CST.

C...TORNADOES AND A FFW SVR TSTMS WITH HAIL SFC AND ALF TO 2 IN. EXTRM TURBO AND SEC WND GUSTS TO 70 KT. SCTD CBS WITH MAX TOPS TO 500. MEAN WIND VECTOR 25045.

D...LN TSTMS CRNTLY EXTNDG FM ADM TO BWD EXPCD TO CONT STG AND MOV EWD ABT 30 K WI INDONS CELL MOVMNT NNE AT 40 K.

ZC ZC WWUS RWRB 200520 TMK C

77777

SVR TSTM WATCH BULLETIN NR 100 WIBIS

WLID ... 200600-201100Z

AXIS ... DRT-TPL ... 70E/S THE COLUMN THE PROPERTY OF THE PROPERTY OF THE PARTY AS

RE NNNN FA

WATCH ARE, LOOKOUT FOR .. TO THE LUNDITIONS AND LISTEN R LATER STATEMENTS AND POSSIBLE WARNINGS.

C ... A FEW SVR TSTMS WITH HAIL SFC AND ALF TO 2 IN. EXTRM TURBO AND SEC WND GUSTS TO 65 KT. A FEW CBS WITH MAX TOPS TO 500. MEAN WIND VECTOR 25030.

D... SOLN CRNTLY MWL BWD JCT 50 NW DRT MOVG SEWD 25 KT WITH CELL

.. MAGOR ..

ZCZC WW US RWRC 200700 TMKC

22222

TOR NADO WATCH BULLETIN NR 101 WIBIS

VALID 200730-2012002

AXIS 60 NNE TUL- 60 E PRX ... 70 E/S

REPLACES WW 99

END SENT 0702 Z IM

NNNN

NORTHNORTHEAST TULSA OKLAHOMA.

REMEMBER. A TORNADO WATCH MEANS CONDITIONS ARE FAVORABLE FOR TORNADOES AND SEVERE THUNDERSTORMS IN AND CLOSE TO THE WATCH AREA. . PERSONS IN THESE AREAS SHOULD BE ON THE LOCKOUT FOR THREATENING WEATHER CONDITIONS AND LISTEN FOR LATER STATEMENTS AND POSSIBLE WARNINGS.

B. . . OTHER WATCH INFORMATION . .

THIS TORNADO WATCH REPLACES TORNADO WATCH NUMBER 99 ISSUED AT 7.20 PM CST. WATCH NUMBER 99 WILL NOT BE IN EFFECT AFTER 1 30 AM CST.

C...TOR NADOES AND A FEW SVR TSTMS WITH HAIL SFC AND ALF TO 2
IN. EXTRM TURBC AND SFC WND GUSTS TO 70 KT. SCTD CBS WITH MAX
TOPS TO 500. MEAN WIND VECTOR 23045.

D. .. INCRG CNVRGNC OF MOIST UNSTABLE AIRMASS ALG WM FNT FM N PRX TO NR LIT ALG WITH APCH OF PVA WITH UPR TRF AND SQLN CURRENTLY E OF PNC TO E OF ADM.



... HALES ...

APR 20 1 46 MM . 76

WWUS RWRC 200744

77777

TORNADO WATCH BULLETIN NR 102 WIBIS

VALID 200800-2013007

AXIS 30 SSW CLL-35 NNE TXX....60 E/S

FND SENT 07467 IM

NNNN

TOR NADOES AND SEVERE THUNDERSTORMS IN AND CLOSE TO THE WATCH AREA... PERSONS IN THESE AREAS SHOULD BE ON THE LOOKOUT FOR THREATENING WEATHER CONDITIONS AND LISTEN FOR LATER STATEMENTS AND POSSIBLE WARNINGS.

C... TOR NADOES AND A FEW SVR TSTMS WITH HAIL SFC AND ALF TO 2
IN EXTRM TURBC AND SFC WND GUSTS TO 80 KT. SCTD CBS WITH MAX
TOPS TO 500. MEAN WIND VECTOR 23 04 0.

TENNET OF THE PARTY OF THE STATE OF THE STAT

D... SQLN IN MVG EWD INTO MOIST UNSTABLE AIRMASS WITH UPR TRF DPNG SLGTLY SE. ALSO SM INDCTS SFC LOW BGNG TO DPN TWD WRN ARK WHICH WILL FURTHER INCR CNVRGNC. VWUS RWRC 7C7C WWUS RWRC 201150

77777

TORNADO WATCH BULLETIN NR 103 WIBIS

MATTERNAL MERINDS DERVICE REBARS CLAY OF

VALID 201230-201630Z

AXIS 40 NW MLU-30 SW LCH.... 70 EAST AND WEST OF THE LINE

196 / 1 1 9 11 8 98 B

END SENT 11153Z IM

A SHALL PURITOR OF EXTREME SOUTHEAST TEXAS

FROM 6 30 AM CST UNTIL 10 30 AM CST THIS TUESDAY MORNING.

THE WATCH AREA IS ALONG AND 70 STATUTE MILES EAST AND WEST OF A LINE FROM 40 STATUTE MILES NORTH WEST OF MONROE LOUISIANA TO 30 STATUTE MILES SOUTHWEST OF LAKE CHARLES LOUISIANA.

ACCUTAGE BUTTOWNS INVESTED BIORNS FOR CLAST CONTRA DAYS THEM TO A

PROBLEM LINE OF TEMPORED AND SUPPORT THEMPORED STORES SEED AND

REMEMBER..A TORNADO WATCH MEANS CONDITIONS ARE FAVORABLE FOR TORNADOES AND SEVERE THUNDERSTORMS IN AND CLOSE TO THE WATCH AREA...PERSONS IN THESE AREAS SHOULD BE ON THE LOOKOUT FOR THREATENING WEATHER CONDITIONS AND LISTEN FOR LATER STATEMENTS AND POSSIBLE WARNINGS.

C...TORNADOES AND A FEW SVR TSTMS WITH HAIL SFC AND ALF TO 2 IN. EXTRM TURBO AND SFC WND GUSTS TO 70 KT. SCTD CBS WITH MAX TOPS TO 500. MEAN WIND VECTOR 23040.

D... SOLN LN MVG EWD INTO VERY MOIST UNSTABLE AIRMASS WITH UPR TRF DPNG SLGTLY SE.

... HALES ...

APR 20 17 50 °66

ZCZC WWUS RWRC 201247 †MKC

22222

TORNADO WATCH BULLETIN NR 104 WIBIS

INTRAL AND EASTERN ADVIAGAD

VALID CURRENT-201630Z

AXIS 25 SE ELD-15 NW ARG...60 EAST AND WEST OF THE LINE

CHOICE CHRISTIAN CONTINUES THE TAX AND CONTINUES OF THE WORLD

MATCH AFEAL. PERSONS IN THESE AREAS SUGGED TO THE THE

END SENT 1248Z IM

NNNN

C...TORNADOES AND A FEW SVR TSTMS WITH HAIL SFC AND ALF TO 2 IN. EXTRM TURBC AND SFC WND GUSTS TO 70 KT. SCTD CBS WITH MAX TOPS TO 500. MEAN WIND VECTOR 23040.

MODELLA TORRACO MAICH AFORE TORROTTORS AND FOUND ASSESSMENT

D... RPDLY DVLPG SQLN MVG 27043 LCTD AT 1230Z ON A N-S LN THRU HOT MVG INTO VERY MOIST UNSTABLE AIRMASS.

... HALES ...

APR 21 1921:66

↓↓A ZCZC WWUS RWRD 201920 ↑MKC

ZZZZZ

1.

TORNADO WATCH BULLETIN NR 105 WIBIS
VALID 202000-210100Z
AXIS 45 WSW FSM-45 E COU...70 EITHER SIDE
RL

(ND

NNN

AND MS. ISIMS ADDITIONAL WW MAY BE ROD OVR IL IN WRN KY WRN TN OSTBY.

NNNNIIA 5C7C VBC358 IIA 7C7C WWUS RWRC 202010 TMKC

77777

APR 20 20 14 66

TORNADO WATCH BULLETIN NR 106 WIBIS VALID 202100-210200Z AXIS 45 WNW STL-50 N LAF...70 E/S SELS

TORNADO WATCH CANCELLATION
7 00 PM CST TUE APR 20 1976

THE NATIONAL SEVERE STORMS FORECAST CENTER HAS CANCELLED TORNADO WATCH NUMBER 106 ISSUED AT 2 12 PM CST FOR...

SMALL PORTIONS OF NORTHEAST AND EAST CENTRAL MISSOURI A LARGE PORTION OF ILLINOIS PORTIONS OF NORTHWEST AND WEST CENTRAL INDIANA

A SQUALL LINE IN NORTHEAST MISSOURI IS BEING MONITORED FOR POSSIBLE INTENSIFICATION LATER THIS EVENING.

... GOR ...

C...TORNADOES AND A FEW SVR TSTMS WITH HAIL SFC AND ALF TO 2 IN. EXTRM TURBC AND SFC WND GUSTS TO 65 KT. SCTD CBS WITH MAX TOPS TO 450. MEAN WIND VECTOR 21030,

D...DVLPMT EXPCD ALG WRM FRNTL BNDRY IN AREA OF GOOD SFC CONVERGENCE AND HIGH LOW LVL MOISTURE.

CALCU AREAL OFFICIAL IN THERE AREAS SUBJECT BY ON YOUR

E ... ACTV TSTMS IN TN AND MS MAY ROR WW WITHIN NEXT FEW HRS.

..OSTBY ..

NNNN ZCZC WUS RWRC 210256 TMK C

ZZZZZ

NAMED

TORNADO WATCH BULLETIN NR 107 WIBIS

WALID ... CURRENT-210900Z

750 (1 1) 11 11 11 11 AXIS ... 10 E ESF-PAH ... 70E/S

NNN

THE NATIONAL SEVERE STORMS FORECAST CENTER HAS VANUELLED TORNADO WATCH NUMBER 107 ISSUED AT 9 05 PM CST FOR...

- .. PORTIONS OF SOUTHEAST MISSOURI..
- .. EXTREME EASTERN ARKANSAS ..
- .. NORTHEAST LOUISIANA ..
- .. WESTERN AND NORTHERN MISSISSIPPI ..
- .. WESTERN TENNESSEE..
- .. EXTREME SOUTHERN ILLINOIS ..
- .. EXTREME WESTERN KENTUCKY ..

... WILSON..

C. . TORNADOES AND A FEW SVR TSTMS WITH HAIL SEC AND ALF TO 23/4 IN. EXTRM TURBE AND SEC WND GUSTS TO 70 KT. SCTD CBS WITH MAX TOPS TO 520. MEAN WIND VECTOR 24045.

D...SIG LN TSTMS CRNTLY SE MO THRU NE AR INTO NCNTRL LA CONT TO MOV EWD ABT 25 KT WITH CELL MOVMNT NEWD ABT 40 KT.

JA ZCZC WWUS RWRA 221815 COR †MKC ZZZZZ

CORRECTION NR SHOULD BE 108 INSTEAD OF 107

TORNADO WATCH BULLETIN NR 108 WIBIS VALID 211830Z-220000Z AXIS 25 NNE CMH-35 SW TYS...70 EE/S SELS

NATIONAL WEATHER SERVICE KANSAS CITY MO 1 18 PM EST WED APR 21 1976

A...THE NATIONAL SEVERE STORMS FORECAST CENTER SAYS THERE IS A POSSIBILITY OF TORNADOES AND SEVERE THUNDERSTORMS WITH LARGE HAIL AND DAMAGING WINDS FOR

APR (1

46 '66

PORTIONS OF CENTRAL AND SOUTHERN OHIO A PORTION OF WESTERN WEST VIRGINIA A LARGE PORTION OF EASTERN KENTUCKY A PORTION OF EASTERN TENNESSEE A SMALL PORTION OF EXTREME WESTERN VIRGINIA AND EXTREME SOUTHWESTERN NORTH CAROLINA

FROM 1 30 PM UNTIL 7 PM EST THIS WEDNESDAY AFTERNOON AND EARLY EVENING.

THE WATCH AREA IS ALONG AND 70 STATUTE MILES EITHER SIDE OF A LINE FROM 25 MILES NORTH NORTHEAST OF COLUMBUS OHIO TO 35 MILES SOUTHWEST OF KNOXVILLE TENNESSEE.

REMEMBER..A TORNADO WATCH MEANS CONDITIONS ARE FAVORABLE FOR TORNADOES AND SEVERE THUNDERSTORMS IN AND CLOSE TO THE WATCH AREA...PERSONS IN THESE AREAS SHOULD BE ON THE LOOKOUT FOR THREATENING WEATHER CONDITIONS AND LISTEN FOR LATER STATEMENTS AND POSSIBLE WARNINGS.

C...TORNADOES AND A FEW SVR TSTMS WITH HAIL SFC AND ALF TO 2 IN. EXTRM TURBC AND SFC WND GUSTS TO 65 KT. SCTD CBS WITH MAX TOPS TO 480. MEAN WIND VECTOR 21030.

D...PRES FALLS AND RADAR RPTS INDC IMPL MOVG NNEWD FM TENN. ACTVTY DVLPG RPDLY NWD AS MESO LO INTERSECTS OLD ACTVTY BDRY ALG OHIO RIVER.

E...OTR TSTMS ... WW MAY BE RORD OVR N OH S LWR MI N IN WITHIN NEXT TWO HRS. TSTMS OVR W NY W PA MAY APCH SVR LMTS THIS AFTN AND WL BE MONITORED FOR PSBL WW ISSUANCE.

.. OSTBY..

NNNN

ZCZC SMXX9 RWRA 211800 PHL SM COR 72408 01204 61021 13928 00900 17712 63129 20030 48465 TIDE PLUS 0090 T

LLA ZC ZC WWUS RWRA 211912 TMK C

APR 21 19 16 *66

ZZZZZ

SVR TSTM WATCH BULLETIN NR 109 WIBIS VALID CURRENT-220000Z AXIS 30 WNW SYR-35 ESE EKN...70 E/S

NNNN

A...THE NATIONAL SEVERE STORMS FORECAST CENTER SAYS THERE IS A POSSIBILITY OF SEVERE THUNDERSTORMS WITH LARGE HAIL AND DAMAGING WINDS FOR

A LARGE PORTION OF PENNSYLVANIA

GEVELLA THURSDAY TOWN WITCH WORLDAY FOR METAGER WEATHER SERVICE KANNAN STON NO

A PORTION OF WESTERN NEW YORK

A PORTION OF LAKE ONTARIO

A 15 COT WEST OFF 21 1976

A PORTION OF WESTERN MARYLAND

A PORTION OF EASTERN WEST VIRGINIA

A SMALL PORTION OF NORTHERN VIRGINIA.

FROM NOW UNTIL 7 00 PM EST THIS WEDNESDAY AFTERNOON AND EARLY EVENING.

THE WATCH AREA IS ALONG AND 70 STATUTE MILES EITHER SIDE OF A LINE FROM 30 MILES WEST NORTHWEST OF SYRACUSE NEW YORK TO 35 MILES EAST SOUTHEAST OF ELKINS WEST VIRGINIA.

REMEMBER. . A SEVERE THUNDERSTORM WATCH MEANS CONDITIONS ARE FAVORABLE FOR SEVERE THUNDERSTORMS IN AND CLOSE TO THE WATCH AREA ... PERSONS IN THESE AREAS SHOULD BE ON THE LOOKOUT FOR THREATENING WEATHER CONDITIONS AND LISTEN FOR LATER STATEMENTS AND POSSIBLE WARNINGS.

... A FEW SVR TSTMS WITH HAIL SFC AND ALF TO 2 IN. EXTRM TURBC AND SEC WND GUSTS TO 65 KT. A FEW CBS WITH MAX TOPS TO 480. MEAN WIND VECTOR 22035.

D... SQLN FRMG OVR W NY W PA AHD OF BUBBLE HI MVG EWD.

OSTBY .. END

ZCZC WWUS RWRA 212100

APR 21 21 02 166

ZZZZZ

TMKC

TORNADO WATCH BULLETIN NR 110 WIBIS VALID CURRENT-220200Z AXIS 35 N MBS-35 S CAK...70 E/S SELS

NNNNN

A PORTION OF SOUTHERN LAKE HURON

FROM NOW UNTIL 9 PM EST THIS WEDNESDAY AFTER NOON AND EVENING.

THE WATCH AREA IS ALONG AND XX STATUTE MILES EITHER SIDE OF A LINE FROM 35 MILES WORTH OF SAGINAW MICHIGAN TO 35 MILES SOUTH OF AKRON OHIO.

REMEMBER.. A TORNADO WATCH MEANS CONDITIONS ARE FAVORABLE FOR TORNADOES AND SEVERE THUNDERSIORMS IN AND CLOSE TO THE WATCH AREA...PERSONS IN THESE AREAS SHOULD BE ON THE LOOKOUT FOR THREATENING WEATHER CONDITIONS AND LISTEN FOR LATER STATEMENTS AND POSSIBLE WARNINGS.

C.. TORNADOES AND A FEW SVR TSTMS WITH HAIL SFC AND ALF TO TWO IN EXTRM TURBO AND SFC WND GUSTS TO 65 KT. SCTD CBS WITH MAX TOPS TO 500. MEAN WIND VECTOR 21040.

D. . . TSTM ACT VTY INCRSG UNDER FVRBL PVA AREA IN MOIST UNSTBL AMS.

ZCZ U WWUS RWRC 222257 TMKC

ZZZZZ

TORNADO WATCH BULLETIN NR 111 WIBIS

VALID... 222300-230500Z

AXIS ... 40 SE PEQ TO 35 NW LTS ... 70E/S

NNNN

... A SMALL PORTION OF NORTH CENTRAL TEXAS ...

... EXTREME SOUTHEASTERN NEW MEXICO...
... AND A PORTION OF SOUTHWEST OKLAHOMA...

FROM NOW UNTIL 11 PM CST THIS THURSDAY EVENING.

THE WATCH AREA IS ALONG AND 70 STATUTE MILES EITHER SIDE OF A LINE FROM 40 STATUTE MILES SOUTHEAST OF PECOS TEXAS TO 35 STATUTE MILES NORTHWEST OF ALTUS OKLAHOMA.

REMEMBER.. A TORNADO WATCH MEANS CONDITIONS ARE FAVORABLE FOR TORNADOES AND SEVERE THUNDERSTORMS IN AND CLOSE TO THE WATCH AREA... PERSONS IN THESE AREAS SHOULD BE ON THE LOOKOUT FOR THREATENING WEATHER CONDITIONS AND LISTEN FOR LATER STATEMENTS AND POSSIBLE WARNINGS.

C... TORNADOES AND A FEW SVR TSIMS WITH HAIL SEC AND ALF TO 3 IN. EXTRM TURBO AND SEC WND GUSTS TO 65 KT. SCID CBS WITH MAX TOPS TO 550. MEAN WIND VECTOR 24025.

D...LN TSTMS EXPCD TO DVLP RAPIDLY ALG MOIST TO DRY INTERSECTN INVOF LN FM INK TO CDS AND INTSFY UNDER THE INFLUENCE OF SHRT WV IN JETSTRM CRNTLY MOVG EWD INTO SWRN NM.

.. MAGOR ..

NNNN 7070 WWIIS RWRC 222349

77777

TORNADO WATCH BULLETIN NR 112 WIBIS

VALID...230000-2306007

AXIS...30 9 GUY-10 N ICT...70E/S

NANS PROCEED THE REAL OF THE

THE NATIONAL SEVERE STORMS.

TORNADO WATCH NUMBER 112 ISSUED AT

5 55 PM CST FOR...

.. NORTHEAST PORTION OF TEXAS PANHANDLE ..

.. PORTIONS OF NORTHWEST AND NORTH CENTRAL OKLAHOMA ..

.. AND PORTIONS OF SOUTHWEST AND MOST OF SOUTH CENTRAL KANSAS..

... MAGOR ..

LOOKOUT FOR THREATENING WEATHER CONDITIONS AND LISTEN FOR LATER STATEMENTS AND POSSIBLE WARNINGS.

C...TORNADOES AND A FEW SVR TSTMS WITH HAIL SFC AND ALF TO 3 IN. EXTRM TURBC AND SFC WND GUSTS TO 65 KT. SCTD CBS WITH MAX TOPS TO 550. MEAN WIND VECTOR 24025.

D...TSTMS DVLPG RAPIDLY NERN TX PNHDL EXPCD TO MOV NEWD 35 KT TO CONVG WITH FNTL BDRY XTNDG ENEWD FM S CNTRL KS.

. . MAGOR . .

ZCZC WWUS RWRC 230112 +MKC

22727

SVR TSTM WATCH BULLETIN NR 113 WIBIS

VALID ... CURRENT-230700Z

WALKERSON WAR

AXIS...10 N ICT-35 SE IRK...60E/S

REWEMBER..A SEVERE THUNDERSTORM WATCH MEANS CONDITIONS ARE FAVORABLE FOR SEVERE THUNDERSTORMS IN AND CLOSE TO THE WATCH AREA...PERSONS IN THESE AREAS SHOULD BE ON THE LOOKOUT FOR THREATENING WEATHER CONDITIONS AND LISTEN FOR LATER STATEMENTS AND POSSIBLE WARNINGS.

C...A FEW SVR TSTMS WITH HAIL SFC AND ALF TO TWO IN. EXTRM TURBC AND SFC WND GUSTS TO 60 KT. A FEW CBS WITH MAX TOPS TO 550. MEAN WIND VECTOR 24030.

D...CNVGC ZONE IN FRONTAL AREA EXTNDG FM CNTRL KS INTO NE MO IS BCMG ACTV WITH TSTMS DVLPD AND EXPCD TO MOV ENEWD AT 30 K AND INTSFY.

E...OTR TSTMS ..MDT TO STG CNVG INDCTD IN HI SLPS FM TX PNHDL INTO NE CO .. ISOLD TSTM CELLS ALG THIS ZONE LIKELY TO APCH SVR LIMITS DURG NEXT 6 HRS AND THIS AREA SHUD BE MONITORED FOR SAME.

ALA ZCZC WWUS RWRD 231655 + MKC

APR 23 17 02 66

ZZZZZ

SVR TSTM WATCH BULLETIN NR 114 WIBIS VALID 23 18 00 Z-24 00 00 Z AXIS 35 NE IND-35 W BRL ... 70 E/S SELS

NNNNLLA

... A LARGE PORTION OF ILLINOIS...

A LARGE PORTION OF INDIANA...

SMALL PORTION OF EASTERN IOVA...

... AND A SMALL PORTION OF NORTHEAST MISSOURI ...

FROM NOON CST UNTIL 6 PM CST THIS FRIDAY AFTERNOON.

THE WATCH AREA IS ALONG AND 70 STATUTE MILES EITHER SIDE OF A LINE FROM 35 STATUTE MILES NORTHEAST OF INDIANAPOLIS INDIANA TO 35 STATUTE MILES WEST OF BURLINGTON IOWA.

REMEMBER .. A SEVERE THUNDERSTORM WATCH MEANS CONDITIONS ARE FAVORABLE FOR SEVERE THUNDERSTORMS IN AND CLOSE TO THE WATCH AREA...PERSONS IN THESE AREAS SHOULD BE ON THE LOOKOUT FOR THREATENING WEATHER CONDITIONS AND LISTEN FOR LATER STATEMENTS AND POSSIBLE WARNINGS.

C ... A FEW SVR TSTMS WITH HAIL SFC AND ALF TO 1 1/2 IN. EXTRM TURBC AND SFC WND GUSTS TO 65 KT. A FEW CBS WITH MAX TOPS TO 550. MEAN WIND VECTOR 27030.

D... LN OF TSTMS ERN IA INTO NERN MO EXPCD TO INTSFY AS IT MOVS EVB ALG WARM FRONT.

E...OTR TSTMS TORNADO WATCH WILL BE ISSUED BY ERLY AFTN FOR PTNS OF ERN NEB WRN IA ERN (KANS) AND WRN MO.

. . DAVID . .

APR 23 18 20 %66

ZCZC WWUS RWRD 231800 TMKC

ZZZZZ

TORNADO WATCH BULLETIN NR 115 WIBIS VALID 232100Z-240300Z AXIS 35 SE ICT-70 ENE OMA...70 E/S SELS

NNNNN

60

MEAN WIND VECTOR 23 035. "HIL SEC AND ALF TO 3

D. . . LN TSTMS EXPCD TO DVLP WRN PTN WATCH AREA AND ALG WRM FNT ACRS SRN IA AND NRN MO.

E...OTR TSTMS WATCH MAY BE RORD DRG AFTN FOR PINS OF S CNTRL KS WRN AND CNTRL OK AND PINS OF WRN TX.

. . DAVID. .



APR 23 20 56 66

ZCZC WWUS RWRC 232055 TMKC

ZZZZZ

TORNADO WATCH BULLETIN NR 116 WIBIS VALID 232200-240400Z AXIS 60 ENE DDC-45 E CDS...70 E/S SELS

NNNN

AND MOV SLOLY EWD.

.. DAVID ..



APR 23 23 36 66

ZCZC WWUS RWRC 232334 †MKC

ZZZZZ

TORNADO WATCH BULLETIN NR 117 WIBIS

VALID...240000-240400Z

AXIS...40 SSW DSM-30 S PIA...60E/S

REPLACES VV 114

... PORTIONS OF SOUTHEAST IOWA...

... AND PORTIONS OF WEST CENTRAL ILLINOIS...

FROM 6 PM CST UNTIL 10 PM CST THIS FRIDAY EVENING.

THE WATCH AREA IS ALONG AND 60 STATUTE MILES EITHER SIDE OF A LINE FROM 40 MILES SOUTH SOUTHWEST OF DES MOINES IOWA TO 30 MILES SOUTH OF PEORIA ILLINOIS.

REMEMBER..A TORNADO WATCH MEANS CONDITIONS ARE FAVORABLE FOR TORNADOES AND SEVERE THUNDERSTORMS IN AND CLOSE TO THE WATCH AREA...PERSONS IN THESE AREAS SHOULD BE ON THE LOOKOUT FOR THREATENING WEATHER CONDITIONS AND LISTEN FOR LATER STATEMENTS AND POSSIBLE WARNINGS.

B...OTHER WATCH INFORMATION ..

THIS TORNADO WATCH REPLACES SEVERE THUNDERSTORM WATCH NUMBER 114 ISSUED AT 11 04 AM CST. WATCH NUMBER 114 WILL NOT BE IN EFFECT AFTER 6 PM CST.

C...TORNADOES AND A FEW SVR TSTMS WITH HAIL SFC AND ALF TO 2 IN. EXTRM TURBC AND SFC WND GUSTS TO 65 KT. SCTD CBS WITH MAX TOPS TO 550. MEAN WIND VECTOR 26030.

D...TSTM ACTVTY EXPCD TO INTNSFY ALG ACTVTY BDRY XTNDG FM SWRN

ZCZ C WWUS RWRC 240103

77777

TORNADO WATCH BULLETIN NR 118 WIBIS VALID ... QURRENT - 240600Z AXIS ... 20 SE DDC-55 E OMA ... 70E/S REPLACES WW 115

ZZZZL

MKC 240105

BULLETIN - IMMEDI ZCZC WBC 731 WWUS9 KMKC 240105 MKC WW 240105

ZZZZZ

MKC 240105

BULLETIN - IMMEDIATE BROADCAST REQUESTED TORNADO WATCH NUMBER 118 NATIONAL WEATHER SERVICE KANSAS CITY MO 7 05 PM CST FRI APR 23 1976

A... THE NATIONAL SEVERE STORMS FORECAST CENTER SAYS THERE IS A POSSIBILITY OF TORNADOES AND SEVERE THUNDERSTORMS WITH LARGE HAIL AND DAMAGING WINDS FOR

... A LARGE PORTION OF KANSAS ...

... SOUTHEAST NEBRASKA...

... SOUTHWEST IOWA ...

... AND A SMALL PORTION OF NORTHWEST MISSOURI ...

FROM NOW UNTIL MIDNIGHT CST THIS FRIDAY EVENING.

THE WATCH AREA IS ALONG AND 70 STATUTE MILES EITHER SIDE OF A LINE FROM 20 MILES SOUTHEAST OF DODGE CITY KANSAS TO 55 MILES EAST OF OMAHA NEBRASKA.

REMEMBER .. A TORNADO WATCH MEANS CONDITIONS ARE FAVORABLE FOR TORNADOES AND SEVERE THUNDERSTORMS IN AND CLOSE TO THE WATCH AREA... PERSONS IN THESE AREAS SHOULD BE ON THE LOOKOUT FOR THREATENING WEATHER CONDITIONS AND LISTEN FOR LATER STATEMENTS AND POSSIBLE WARNINGS.

B...OTHER WATCH INFORMATION ..

THIS TORNADO WATCH REPLACES TORNADO WATCH NUMBER 115 ISSUED AT 12 10 PM CST. WATCH NUMBER 115 IS NO LONGER IN EFFECT.

C...TORNADOES AND A FEW SVR TSTMS WITH HAIL SFC AND ALF TO 2 IN. EXTRM TURBC AND SFC WND GUSTS TO 65 KT. SCTD CBS WITH MAX TOPS TO 580. MEAN WIND VECTOR 24030.

D...STG TSTM ACTVTY AHD OF RPDLY MOVG IMPL WRN KS EXPCD TO CONT WITH OTHER STG ACTIVTY CONTG TO DULP ALG FNT ACR CHTRL KANS.

NNNNO 7170 S RWRD 240329 MKC

ZZZZZ

SVR TSTM WATCH BULLETIN NR 119 WIBIS

VAL ID ... 240400-240800Z

AXIS ... 301-PIA ... 70E/S

REPLACES WW 117

. THE NATIONAL SEVERE STURMS FUREUAST CLIVE POSSIBILITY OF SEVERE THUNDERSTORMS WITH LARGE HAIL

... A LARGE PORTION OF SOUTHERN IOWA ...

... A PORTION OF WESTERN ILLINOIS.

... AND A LARGE PORTION OF NORTHERN MISSOURI ...

M 10 PM CST UNTIL 2 AW CST THIS FRIDAY NIGHT.

THE WATCH AREA IS ALONG AND 70 STATUTE MILES EITHER SIDE OF A LINE FROM PEORIA ILLINOIS TO LAMONI IDWA.

REMEMBER .. A SEVERE THUNDERSTORM WAT OH MEANS CONDITIONS ARE FAVORABLE FOR SEVERE THUNDERSTORMS IN AND CLOSE TO THE WATCH AREA. . PERSONS IN THESE AREAS SHOULD BE ON THE LOOKOUT FOR THREATENING WEATHER CONDITIONS AND LISTEN FOR LATER STATEMENTS AND POSSIBLE WARNINGS.

B ... OTHER WATCH INFORMATION ..

THIS SEVERE THUNDERSTORM WATCH REPLACES SEVERE THUNDERSTORM WATCH NUMBER 117 ISSUED AT 5 40 PM CST. WATCH NUMBER 117 WILL NOT BE IN EFFECT AFTER 10 PM CST.

C .. A FEW SVR TSTMS WITH HAIL SEC AND ALF TO 21/2 IN EXTRM TURBO AND SEC WND GUSTS TO 65 KT. A FEW CBS WITH MAX TOPS TO 550. MEAN WIND VECTOR 23530.

D... LN TSMTS EXPCTD TO CONT ACRS AREA WITH CELLS MVG FM SW

HALES ..

NNNW

A. William

ZCZC WWUS RWRC 240454 † MKC

2.2.2.2.2

SVR TSTM WATCH BULLETIN NR 120 WIBIS

VALID. . . 24 0600-241100Z

AXIS...50 WNW END- 60 SE SPS...70 E/S

S 23 DE CONTRACT BOX PA STAR

.. A SMALL PORTION OF NORTH CENTRAL TEXAS..

THE NATIONAL COURSE STORES TORECAST CRESSES ING CANCELLED

... WILSON ..

LINE FROM 50 STATUTE MILES WEST NORTHWEST OF ENID OKLAHOMA TO 60 STATUTE MILES SOUTHEAST OF WICHITA FALLS TEXAS.

REMEMBER. A SEVERE THUNDERSTORM WATCH MEANS CONDITIONS ARE FAVORABLE FOR SEVERE THUNDERSTORMS IN AND CLOSE TO THE WATCH AREA. . PERSONS IN THESE AREAS SHOULD BE ON THE LOOKOUT FOR THREATENING WEATHER CONDITIONS AND LISTEN FOR LATER STATEMENTS AND POSSIBLE WARNINGS.

C... A FEW SUR TSTMS WITH HAIL SFC AND ALF TO 21/2 IN EXTRM TURBO AND SFC WND GUSTS TO 65 KT. A FEW CBS WITH MAX TOPS TO 550. MEAN WIND VECTOR 23530.

D... TSMTS EXPCTD TO DVLP ALNG CDFNT ACRS NW PTN OF AREA AND MOV RPDLY SEWD.

E. . OTR TSTMS . . . TSTMS EXPCID TO CONT SVR ACRS CNTRL AND E KS AND INTO WRN MO . PRIND WW NR 118 WILL BE EXTNOD NXT HR. ZCZ C WWUS RWRD 240521 TMKC

Bill was a straight

ZZZZZ

SVR TSTM WATCH BULLETIN NR 121 WIBIS

VALID ... 240600Z-241200Z

AXIS ... 40 ENE STJ-30 SSW PNC ... 70E/S

REPLACES WW 118

..WILDUN..

A PORTION OF NURTHWEST AND WEST CENTRAL MISSOURT
OM MIDNIGHT UNTIL 6 AM CST THIS EARLY SATURDAY MORNING.

RE INTR

THE WATCH AREA IS ALONG AND 70 STATUTE MILES EITHER SIDE OF A LINE FROM 40 STATUTE MILES EAST NORTHEAST OF ST JOSEPH MISSOURI TO 30 STATUTE MILES SOUTH SOUTHWEST OF PONCA CITY OKLAHOMA.

CARRELINES OF MONTHUEST AND WEST CERTICAL MASSOCIAL

REMEMBER.. A SEVERE THUNDERSTORM WATCH MEANS CONDITIONS ARE FAVORABLE FOR SEVERE THUNDERSTORMS IN AND CLOSE TO THE WATCH AREA... PERSONS IN THESE AREAS SHOULD BE ON THE LOOKOUT FOR THREATENING WEATHER CONDITIONS AND LISTEN FOR LATER STATEMENTS AND POSSIBLE WARNINGS.

B...OTHER WATCH INFORMATION ..

THIS SEVERE THUNDERSTORM WATCH REPLACES TORNADO NUMBER 118 ISSUED AT 7 05 PM CST. WATCH NUMBER 118 WILL NOT BE IN EFFECT AFTER MIDNIGHT.

C...A FEW SVR ISTMS WITH HAIL SFC AND ALF TO 2 IN. EXTRM TURBO AND SFC WND GUSTS TO 70 KT. A FEW CBS WITH MAX TOPS TO 550. MEAN WIND VECTOR 23535.

D...STG LN TSTMS EXPCTO TO CONT EWD WITH CELLS MVG FM SW 35 KT ACRS AREA.

.. HALES ..

NNNN+A ZCZC WWUS RWRD 241720 +MKC

SPR 24 17 \$ 11 8 PR

ZZZZZ

TORNADO WATCH BULLETIN NR 122 WIBIS VALID 242000-250200Z AXIS SPI-FWA...70 E/S SELS

NNNN

... HALED ...

LINE FROM SPRINGFIELD ILLINOIS TO FORT WAYNE INDIANA.

REMEMBER.. A TORNADO WATCH MEANS CONDITIONS ARE FAVORABLE FOR TORNADOES AND SEVERE THUNDERSTORMS IN AND CLOSE TO THE WATCH AREA...PERSONS IN THESE AREAS SHOULD BE ON THE LOOKOUT FOR THREATENING WEATHER CONDITIONS AND LISTEN FOR LATER STATEMENTS AND POSSIBLE WARNINGS.

C.. TORNADOES AND A FEW SVR TSTMS WITH HAIL SFC AND ALF TO 11/2 IN EXTRM TURBC AND SFC WND GUSTS TO 65 KT. SCTD CBS WITH MAX TOPS TO 500. MEAN WIND VECTOR 23035.

D. .. LN TSTMS EXPCD TO REDVLP ERY AFTN THRU WRN IL SWD INTO S CNTRL MO AND MOV EWD ABT 20 KTS. AR

E .. OTR TSTMS. PRIND ADDL WATCH MAY BE RORD SRN MO NE AK DURG

... GAL WAY. ..

APR 24 19 34 66

ZC ZC WWUS RWRC 241932 TMK C

C Marian Marian

72.7.7.7

TORNADO WATCH BULLETIN NR 123 WIBIS VALID 242000-2502007 AXIS HOT-CGI...70 E/S

NNNN

C... TOR NADOES AND A FEW SVR TSTMS WITH HAIL SFC AND ALF TO 1 3/4
IN. EXTRM TURBC AND SFC WND GUSTS TO 65 KT. SCTD CBS WITH MAX
TOPS TO 550. MEAN WIND VECTOR 24035.

D... N TSTMS S OF SGF TO FSM TO SERN OK EXPCD TO INTNSFY AND MOV EWD ABT 20 KT. LN EXPCD TO BUILD NWD INTO S CNTRL AND SERN MO.

.. GALWAY ..

NNNN

ZCZC WWUS RWRC 242237 +MKC

77777

TORNADO WATCH BULLETIN NR 124 WIBIS VALID CURRENT-250500Z AXIS 10 S MLU-50 NE UOX 70 E/S END SENT 2239Z IM

MKC 242243

BULLETIN - IMMEDIATE BROAD CAST REQUESTED TORNADO WATCH NUMBER 124 NATIONAL WEATHER SERVICE KANSAS CITY MO 4 43 PM CST SAT APR 24 1976

A .. THE NATIONAL SEVERE STORMS FORECAST CENTER SAYS THERE IS A POSSIBILITY OF TORNADOES AND SEVERE THUNDERSTORMS WITH LARGE HAIL AND DAMAGING WINDS FOR

... A FORTION OF SOUTHEAST ARKANSAS ...

... A PORTION OF NORTHEAST LOUISIANA ...

... A SMALL PORTION OF SOUTHWEST TENNESSEE ...

... AND A LARGE PORTION OF MISSISSIPPI...

FROM NOW UNTIL II PM CST THIS SATURDAY AFTER NOON AND EVENING.

THE WATCH AREA IS ALONG AND 70 STATUTE MILES EITHER SIDE OF A LINE FROM 50 STATUTE MILES NORTHEAST OF OXFORD MISSISSIPPI TO IM MILES SOUTH OF MONROE LOUISIANA.

REMEMBER. . A TOR NADO WATCH MEANS CONDITIONS ARE FAVORABLE FOR TORNADOES AND SEVERE THUNDERSTORMS IN AND CLOSE TO THE WATCH AREA .. PERSONS IN THESE AREAS SHOULD BE ON THE LOOKOUT FOR THREATENING WEATHER CONDITIONS AND LISTEN FOR LATER STATEMENTS AND POSSIBLE WARNINGS.

C .. TOR NADOES AND A FEW SVR TSTMS WITH HAIL SFC AND ALF TO 2 1/2 IN. EXTRM TURBO AND SFC WND GUSTS TO 65 KT. SCTD CBS WITH MAX TOPS TO 550. MEAN WIND VECTOR 24 84 0.

D. .. STG LN TSTMS MOVE SEWD FM CNTRL ARK ABT 30 KT WITH OTHER ACTIVITY DU PG IN CONVG ZONE ACRS MISS.

E

NPR 25 00 42 66

7C7C WWUS RWRC 250038 †MKC

77777

SVR TSTM WATCH BULLETIN NR 125 WIBIS

VALID CURRENT-250500Z

AXIS 20 SSE MLU-20 SE HOU....60 E/S

END SENT 0040Z IM

C...A FEW SVR TSTMS WITH HAIL SFC AND ALF TO 2 1/2 IN. EXTRM TURBC AND SFC WND GUSTS TO 65 KT. A FEW CBS WITH MAX TOPS TO 550. MEAN WIND VECTOR 23030.

D...STG LN TSTMS MOVG SEWD ABT 20 KT THRU WATCH AREA.

.. HALES ..

NNNN ZCZC WWUS RWRC 250240 TMK C

APR 25 1 7 5 1 186

77.777

TORNADO WATCH BULLETIN NR 126 WIBIS

WALID 250300-250800Z

AXIS 40 NW CSV-35 SW TCL....70 E/S

END SENT 0241Z IM

NNNN

459 10 15 10 10 10 10 10

WATCH AREA...PERSONS IN THESE AREAS SHOULD BE UN IME LOOKOUT FOR THREATENING WEATHER CONDITIONS AND LISTEN FOR LATER STATEMENTS AND POSSIBLE WARNINGS.

C... TORNADOES AND A FEW SVR TSTMS WITH HAIL SFC AND ALF TO 2 IN. EXTRM TURBC AND SFC WND GUSTS TO 70 KT. SCTD CBS WITH MAX TOPS TO 520. MEAN WIND VECTOR 25040.

D... STG TSTMS EXPCD TO MOV INTO WATCH AREA IN ZONE OF FAVOR ABLE LOW LEVEL MOISTURE UNDER UPPER DIFFLUENT ZONE.

. HALES. .

NO PRELININARY ISSUED FOR WATCH 127

APR 26 05 07 *66

RL Section 1

JATUTE MILES NORTHEAST OF MERIDIAN MISSISSIPPI.

REMEMBER..A SEVERE THUNDERSTORM WATCH MEANS CONDITIONS ARE FAVORABLE FOR SEVERE THUNDERSTORMS IN AND CLOSE TO THE WATCH AREA...PERSONS IN THESE AREAS SHOULD BE ON THE LOOKOUT FOR THREATENING WEATHER CONDITIONS AND LISTEN FOR LATER STATEMENTS AND POSSIBLE WARNINGS.

C...A FEW SVR TSTMS WITH HAIL SFC AND ALF TO 11/2 IN. EXTRM TURBO AND SFC WND GUSTS TO 65 KT. A FEW CBS WITH MAX TOPS TO 520. MEAN WIND VECTOR 26040.

D...STG LN TSTMS FM CNTRL MS INTO CNTRL LA EXPCD TO MOV SEWD INTO MOIST UNSTBL AMS.

ZCZ C WWUS RWRB 250805 APR 25 07 07 68

ALL

ZZZZZ

TORNADO WATCH BLTN NR 128 WIBIS VALID CURRENT-1300Z AXIS MOB-10SE DHN...70 E/S REPLACES WW 127

SELS MKC 0806Z RK

NNN SERVE BANTON A REGULAR CONTRACT NAME OF THE PROPERTY OF TH

LINE FROM MOBILE ALABAMA TO 10 STATUTE MILES SOUTHEAST OF DOTHAN ALABAMA...

REMEMBER.. A TORNADO WATCH MEANS CONDITIONS ARE FAVORABLE FOR TORNADOES AND SEVERE THUNDERSTORMS IN AND CLOSE TO THE WATCH AREA...PERSONS IN THESE AREAS SHOULD BE ON THE LOOKOUT FOR THREATENING WEATHER CONDITIONS AND LISTEN FOR LATER STATEMENTS AND POSSIBLE WARNINGS.

B... OTHER WATCH INFORMATION ..

THIS TORNADO WATCH REPLACES SEVERE THUNDERSTORM WATCH NUMBER 127 ISSUED AT 9 55 PM CST.. WATCH NUMBER 127 IS NO LONGER IN EFFECT..

C...TORNADOES AND A FEW SVR TSTMS WITH HAIL SFC AND ALF TO 1 1/2 IN. EXTRM TURBC AND SFC WND GUSTS TO 65 KT. SCTD CBS WITH MAX TOPS TO 550. MEAN WIND VECTOR 24035.

D... SFC PRES FALLS INDCT INCRSG LOW LVL CNVRG OVR WATCH AREA AHD EWD MOVG SQLN NOW ENTERING AL.

.. WILSON ..

NNNNN ZCZC WWUS RWRA 25 1721 † MKC

ZZZZZ

TOR NADO WATCH BULLETIN NR 129 WIBIS

VALID. . . 25 1745 -2 52200Z

AX IS. . . 3 Ø E YNG- 35 SW EKN. . . 60 E/S

4747 10T = 1600 C

NNN

10 00 0000

REMEMBER.. A TORNADO WATCH MEANS CONDITIONS ARE FAVORABLE FOR TORNADOES AND SEVERE THUNDERSTORMS IN AND CLOSE TO THE WATCH AREA.. PERSONS IN THESE AREAS SHOULD BE ON THE LOOKOUT FOR THREATENING WEATHER CONDITIONS AND LISTEN FOR LATER STATEMENTS AND POSSIBLE WARNINGS.

C.. TORNADOES AND A FEW SVR ISTMS WITH HAIL SFC AND ALF TO 1 IN. EXTRM TURBC AND SFC WND GUSTS TO 60 KT. SCTD CBS WITH MAX TOPS TO 350. MEAN WIND VECTOR 23535.

D... STG TSTMS EXPCD TO DVLP DRG MAX HEATING NR LO CNTR WITH STG PVA.

NNNN ZCZC WWUS RWRC 262039

77777

SVR TSTM WATCH BULLETIN NR 130 WIBIS

VAL ID. . . 2 @ 200-270300 Z

AXIS .. 10 E LIC-10 W PVW. .. 50E/S

NNNN

PORTIONS OF SOUTHEAST AND BASI CENTINE ---

FROM FIVE PM CDT UNTIL TEN PM CDT THIS MONDAY EVENING.

THE WATCH AREA IS ALONG AND 50 STATUTE MILES EITHER SIDE OF A LINE FROM 10 MILES EAST OF LIMON COLO SE TO 10 MILES WEST OF PLAINVIEW TEXAS.

REMEMBER..A SEVERE THUNDERSTORM WATCH MEANS CONDITIONS ARE FAVORABLE FOR SEVERE THUNDERSTORMS IN AND CLOSE TO THE WATCH AREA...PERSONS IN THESE AREAS SHOULD BE ON THE LOOKOUT FOR THREATENING WEATHER CONDITIONS AND LISTEN FOR LATER STATEMENTS AND POSSIBLE WARNINGS.

C...A FEW SVR TSTMS WITH HAIL SFC AND ALF TO TWO IN. EXTRM TURBC AND SFC WND GUSTS TO 55 KT. A FEW CBS WITH MAX TOPS TO 400. MEAN WIND VECTOR 25035.

D...TSTM ACTVTY FRMG ALG ERN RLPS NRN COLO IS EXPCD TO DVLP SSEWD INTO EXTRM NE NM AND W TEX AND INTSFY...CELL MOVMT EXPCD EWD AT ABT 15K.

. . M AGOR . .

APR

7070 WWIIS RWRC 262342

77777

TORNADO WATCH BULLETIN NR 131 WIBJ
VALID CURRENT-2704007

AXIS 50 SSW MAF-40 NNW LTS....60
REPLACES WW 130

NANN BERNESE B

LINE FROM 50 STATUTE MILES SOUTH SOUTHWEST OF MIDLAND TEXAS TO 40 STATUTE MILES NORTH NORTHWEST OF ALTUS OKLAHOMA.

REMEMBER..A TORNADO WATCH MEANS CONDITIONS ARE FAVORABLE FOR TORNADOES AND SEVERE THUNDERSTORMS IN AND CLOSE TO THE WATCH AREA...PERSONS IN THESE AREAS SHOULD BE ON THE LOOKOUT FOR THREATENING WEATHER CONDITIONS AND LISTEN FOR LATER STATEMENTS AND POSSIBLE WARNINGS.

B...OTHER WATCH INFORMATION ..

THIS TORNADO WATCH REPLACES SEVERE THUNDERSTORM WATCH NUMBER 130 ISSUED AT 3.50 PM CDT. WATCH NUMBER 130 IS NO LONGER IN EFFECT.

C...TORNADOES AND A FEW SVR TSTMS WITH HAIL SFC AND ALF TO 21/2 IN. EXTRM TURBC AND SFC WND GUSTS TO 65 KT. SCTD CBS WITH MAX TOPS TO 520. MEAN WIND VECTOR 23030.

D...STG TSTMS DVLPG F OF DRY LN MVG NNE ACRS WM FNT FM NR PVW FSE TO N OF ABI. INDCTS WK S/WV TRF MVG INTO W TX.

. HALFS ...

NNNN ZOZC WWUS RWRC 272044 ZZZZZ

TORNADO WATCH BULLETIN NR 132 WIBIS VALID...272100-280300Z

AXIS...60 N GUY-30 SE LBB...70E/S

MKC 272050

BULLETIN - IMMEDWATE BROADCAST REQUESTED TORNADO WATCH NUMBER 132 NATIONAL WEATHER SERVICE KANSAS CITY MO 3 53 PM CDT TUE APR 27 1976

A...THE NATIONAL SEVERE STORMS FORECAST CENTER SAYS THERE IS A POSSIBILITY OF TORNADOES AND SEVERE THUNDERSTORMS WITH LARGE HAIL AND DAMAGING WINDS FOR

PORTIONS OF THE PANHANDLE AND NORTHWEST TEXAS THE PANHANDLE OF OKLAHOMA A PORTION OF SOUTHWEST KANSAS A SMALL PORTION OF EXTREME SOUTHEAST COLORADO

FROM 4 00 PM CDT UNTIL 10 00 PM CDT THIS TUESDAY AFTERNOON AND EVENING.

THE WATCH AREA IS ALONG AND 70 STATUTE MILES EITHER SIDE OF A LINE FROM 60 MILES NORTH OF GUYMON OKLAHOMA TO 30 MILES

REMEMBER. . A TORNADO WATCH MEANS CONDITIONS ARE FAVORABLE FOR TORNADOES AND SEVERE THUNDERSTORMS IN AND CLOSE TO THE WATCH AREA...PERSONS IN HESE AREAS SHOULD BE ON THE LOOKOUT FOR THREATENING WEATHER CONDITIONS AND LISTEN FOR LATER STATEMENTS AND POSSIBLE WARNINGS.

C ... TORNADOES AND A FEW SVR TSTMS WITH HAIL SFC AND ALF TO 2 IN. EXTRM TURBC AND SEC WND GUSTS TO 65 KT. SCTD CBS WITH MAX TOPS TO 550. MEAN WIND VECTOR 23030.

D... SFC HTG AND MSTR CONVG EXPCD TO ENHANCE DVLPG TSTMS.

..OSTBY ..

ZZZZZ

APR 28 12 13 PM . 76

MKC 281708

BULLETIN SEVERE THUNDERSTORM WATCH NUMBER 133 NATIONAL WEATHER SERVICE KANSAS CITY MO 12 08 PM CDT WED APR 28 1976

A... THE NATIONAL SEVERE STORMS FOREC

ST CENTER SAYS THERE IS A
POSSIBILITY OF SEVERE THUNDERSTORMS WITH LARGE HAIL
AND DAMAGING WINDS FOR

PORTIONS OF NORTH CENTRAL AND NORTHWEST TEXAS
PORTIONS OF EXTREME SOUTHWEST AND SOUTH CENTRAL OKLAHOMA

FROM NOW UNTIL 6 00PM COT THIS WEDNESDAY AFTERNOON AND EVENING.

WATCH AREA IS ALONG AND 70 STATUTE MILES EITHER SIDE OF A NORTH NORTHEAST OF FORT WORTH TEXAS.

REMEMBER.. A SEVERE THUNDERSTORM WAT OH MEANS CONDITIONS ARE FAVORABLE FOR SEVERE THUNDERSTORMS IN AND CLOSE TO THE WATCH AREA... PERSONS IN THESE AREAS SHOULD BE ON THE LOOKOUT FOR THREATENING WEATHER CONDITIONS AND LISTEN FOR LATER STATEMENTS AND POSSIBLE WARNINGS.

C... A FEW SVR TSTMS WITH HAIL SFC AND ALF TO 2 IN. EXTRM TURBO AND SFC WND GUSTS TO 60 KT. A FEW CBS WITH MAX TOPS TO 500. MEAN WIND VECTOR 29020.

D...E-W BNDRY PUSHING SWD INTO MOIST UNSTBL AMS NR NRN EDGE OF WW EXPCD TO INCRS TSTM ACTVTY.

E... OTR TSTMS... ACTVTY WL BE MONITORED FOR PSBL UPGRADING OF WW TO TORNADO AS LN CONTS SWD LTR THIS AFTN.

.. OSTBY..

ZCZC WW US RWRC 281944 † MKC

ZZZZZ

TOR NADO WATCH BULLETIN NR 134 WIBIS

VALID. . . 282000-290200Z

AXIS ... 70 N HCA-45 SE P07 ... 70E/S

REPLACES WW 133

LINE FROM TO MILES NUMIN OF DIG SERVED IN THE SOUTHEAST OF SANDERSON TEXAS.

REMEMBER.. A TORNADO WATCH MEANS CONDITIONS ARE FAVORABLE FOR TORNADOES AND SEVERE THUNDERSTORMS IN AND CLOSE TO THE WATCH AREA.. PERSONS IN THESE AREAS SHOULD BE ON THE LOOKOUT FOR THREATENING WEATHER CONDITIONS AND LISTEN FOR LATER STATEMENTS AND POSSIBLE WARNINGS.

B. . . OTHER WATCH INFORMATION . .

THIS TORNADO WATCH REPLACES SEVERE THUNDERSTORM WATCH NUMBER 133 ISSUED AT 12 08 PM CDT. WATCH NUMBER 133 WILL NOT BE IN EFFECT AFTER 3 00 PM CDT.

C...TORNADOES AND A FEW SVR TSTMS WITH HAIL SFC AND ALF TO 2
IN. EXTRM TURBC AND SFC WND GUSTS TO 65 KT. SCTD CBS WITH MAX
TOPS TO 500. MEAN WIND VECTOR 25020.

D. . . LO LVL FLO CONVG IN MOIST UNSTBL AMS WILL ENHANCE DVLPMNT AND GROWTH OF CONVCT ACTIVTY IN WW AREA.

NNNN111Q11A
7C7C
WWUS RWRB 290108

77777

SVR TSTM WATCH BULLETIN NR 135 WIBIS VALID 290130-290600Z
AXIS 20 S PO7-30 NE AUS...70 E/S
REPLACES WW 134
SELS
RL

APR 29 01 09 66

NNN

LINE FROM 20 STATUTE MILES SOUTH OF SANDERSON TEXAS TO 30 STATUTE MILES NORTHEAST OF AUSTIN TEXAS.

REMEMBER.. A SEVERE THUNDERSTORM WATCH MEANS CONDITIONS ARE FAVORABLE FOR SEVERE THUNDERSTORMS IN AND CLOSE TO THE WATCH AREA.. PERSONS IN THESE AREAS SHOULD BE ON THE LOOKOUT FOR THREATENING WEATHER CONDITIONS AND LISTEN FOR LATER STATEMENTS AND POSSIBLE WARNINGS.

B... OTHER WATCH INFORMATION ..

THIS SEVERE THUNDERSTORM WATCH REPLACES TORNADO WATCH NUMBER 134 ISSUED AT 2 53 PM CDT. WATCH NUMBER 134 WILL NOT BE IN EFFECT AFTER 8 30 PM CDT.

C... A FEW SVR TSTMS WITH HAIL SFC AND ALF TO 13/4 IN. EXTRM TURBO AND SFC WND GUSTS TO 65 KT. A FEW CBS WITH MAX TOPS TO 550. MEAN WIND VECTOR 24030.

D... SQLN SAGGING SLOLY SEWD INTO UNSTBL AMS.

.. WILSON ..

ZCZ C WWUS RWRB 291825 +MKC APR 29 18 27°66

77777

SVR TSTM WATCH BULLETIN NR 136 WIBIS

VALID CURRENT -3000007

AXIS 70 SSE LOI -70 SE CRP ... 70 E/S

NNNN

WATCH AREA...PERSONS IN THESE AREAS SHOULD BE ON THE LOOKOUT FOR THREATENING WEATHER CONDITIONS AND LISTEN FOR LATER STATEMENTS AND POSSIBLE WARNINGS.

C... A FEW SVR TSTMS WITH HAIL SFC AND ALF TO THREE IN. EXTRM TURBC
AND SFC WND GUSTS TO 60 KT. A FEW CBS WITH MAX TOPS TO 600.
MEAN WIND VECTOR 23515.

D. .. TSTM CELLS MOVE EWD FM MEX ARE EXPCD TO INCRS CHUCK ALE SFC FRONT WHICH EXTNDS FM ABT 30 S LOI TO VCNTY CRP.

.. MAGOR. .

ZCZC WWUS RWRA 021855 MKC

ZZZZZ

SVR TSTM WATCH BULLETIN NR 137 WIBIS VALID 021910-030000Z

AXIS 15 SW TOL-30 NE FKL.... 70 E/S
END SENT 1856Z IM

A SMALL PORTION OF EXIMENE WALL AND LAKE ERIE

FROM 3 10 PM EDT UNTIL 8 00 PM EDT THIS SUNDAY AFTERNOON AND EVENING.

THE WATCH AREA IS ALONG AND 70 STATUTE MILES EITHER SIDE OF A LINE FROM 15 MILES SOUTHWEST OF TOLEDO OHIO TO 30 MILES NORTHEAST OF FRANKLIN PENNSYLVANIA.

REMEMBER..A SEVERE THUNDERSTORM WATCH MEANS CONDITIONS ARE FAVORABLE FOR SEVERE THUNDERSTORMS IN AND CLOSE TO THE WATCH AREA...PERSONS IN THESE AREAS SHOULD BE ON THE LOOKOUT FOR THREATENING WEATHER CONDITIONS AND LISTEN FOR LATER STATEMENTS AND POSSIBLE WARNINGS.

C...A FEW SVR TSTMS WITH HAIL SFC AND ALF TO 1 IN. EXTRM TURBOUND SFC WND GUSTS TO 70 KT. A FEW CBS WITH MAX TOPS TO 400. MEAN WIND VECTOR 26035.

D...STG DEEPENING LOW SRN MICH MOVE EWD WITH DVLPG LN TSTMS EXTNDG SWD FM LOW.

.. HALES ..

ZCZC WWUS RWRA @31655 † MKC ZZZZZ

SVR TSTM WATCH BULLETIN NR 138 WIBIS VALID CURRENT-032000Z
AXIS 40 WNW PWM-20 SE PVD..40 E/S
SELS
RL

May 3 18 55 66

C.A.3

NNNNTTA

A...THE NATIONAL SEVERE STORMS FORECAST CENTER SAYS THERE IS A POSSIBILITY OF SEVERE THUNDERSTORMS WITH LARGE HALL AND DAMAGING WINDS FOR

PORTIONS OF SOUTHERN NEW HAMPSHIRE PORTIONS OF EASTERN MASSACHUSETTS RHODE ISLAND PORTIONS OF EXTREME SOUTHERN MAINE

FROM NOW UNTIL 4 PM EDT THIS MONDAY AFTERNOON.

THE WATCH AREA IS ALONG AND 40 STATUTE MILES EITHER SIDE OF A LINE FROM 40 STATUTE MILES WEST NORTHWEST OF PORTLAND MAINE TO 20 STATUTE MILES SOUTHEAST OF PROVIDENCE RHODE ISLAND.

REMEMBER..A SEVERE THUNDERSTORM WATCH MEANS CONDITIONS ARE FAVORABLE FOR SEVERE THUNDERSTORMS IN AND CLOSE TO THE WATCH AREA...PERSONS IN THESE AREAS SHOULD BE ON THE LOOK OUT FOR THREATENING WEATHER CONDITIONS AND LISTEN FOR LATER STATEMENTS AND POSSIBLE WARNINGS.

C...A FEW SVR TSTMS WITH HAIL SFC AND ALF TO 11/2 IN. EXTRM TURBOR SFC WND GUSTS TO 65 KT. A FEW CBS WITH MAX TOPS TO 380. MEAN WIND VECTOR 22045.

D...WV DVLPG ON FNT WRN MA MVG INTO WRM MDTLY MOIST AND UNSTABLE AIRMASS.

.. HALES ...

NNNN

ZCZC WWUS RWRC 051933 May 5 19 34:66

ALL

77777

TORNADO WATCH BLTN NR 139 WIBIS VALID 052000-060200Z AXIS 35ENE DHT-HCA...70 E/S

SELS MKC 1934Z RK

NNNN

NAT IO NAL WENT DEN 2 40 PM CDT WED MAY 5 1976

A.. THE NATIONAL SEVERE STORMS FORECAST CENTER SAYS THERE IS A POSSIBILITY OF TOR NADOES AND SEVERE THUNDERSTORMS WITH LARGE HAIL AND DAMAGING WINDS FOR

... A LARGE PORTION OF NORTHWEST TEXAS...

FROM 3 PM CDT UNTIL 9 PM CDT THIS WEDNESDAY AFTER NOON AND EVENING.

THE WATCH AREA IS ALONG AND 70 STATUTE MILES EITHER SIDE OF A LINE FROM 35 MILES EAST NORTHEAST OF DALHART TEXAS.

REMEMBER. A TORNADO WATCH MEANS CONDITIONS ARE FAVORABLE FOR TORNADOES AND SEVERE THUNDERSTORMS IN AND CLOSE TO THE WATCH AREA. PERSONS IN THESE AREAS SHOULD BE ON THE LOOKOUT FOR THREATENING WEATHER CONDITIONS AND LISTEN FOR LATER STATEMENTS AND POSSIBLE WARNINGS.

C... TOR NADOES AND A FEW SVR TSTMS WITH HAIL SFC AND ALF TO TWO IN EXTRM TURBC AND SFC WND GUSTS TO 60 KT. SCID CBS WITH MAX TOPS TO 400. MEAN WIND VECTOR 22030.

D. . . VORT MAX MOVG NEWD FM NM EXPCD TO DVLP SVR TSTM ACTIVTY IN AREA OF HIER LO L VL MSTR IN NWRN TX.

.. O STBY..

ZCZC WWUS RWRB Ø60020 KCYM7

MAY

Thy

TORNADO WATCH BULLETIN NR 140 WIBIS 30 PM 76

VALID 060100Z-060600Z

AXIS 30 SE TYR - 30 SW SAT ... 70 E/S

SELS

0021DA

TORNADU WATCH NUMBER 140
NATIONAL WEATHER SERVICE KANSAS CITY MO
7 30 PM CDT WED MAY 5 1976

A... THE NATIONAL SEVERE STORMS FORECAST CENTER SAYS THERE IS A POSSIBILITY OF TORNADOES AND SEVERE THUNDERSTORMS WITH LARGE HAIL AND DAMAGING WINDS FOR

PORTIONS OF CENTRAL AND EASTERN TEXAS.

FROM 8 PM CDT UNTIL 1 AM CDT THIS WEDNESDAY NIGHT AND EARLY THURSDAY MORNING.

THE WATCH AREA IS ALONG AND 70 STATUTE MILES EITHER SIDE OF A LINE FROM 30 STATUTE MILES SOUTHWEST OF SAN ANTONIO TEXAS TO 30 STATUTE MILES SOUTHEAST OF TYLER TEXAS.

REMEMBER.. A TORNADO WATCH MEANS CONDITIONS ARE FAVORABLE FOR TORNADOES AND SEVERE THUNDERSTORMS IN AND CLOSE TO THE WATCH AREA...PERSONS IN THESE AREAS SHOULD BE ON THE LOCKOUT FOR THREATENING WEATHER CONDITIONS AND LISTEN FOR LATER STATEMENTS AND POSSIBLE WARNINGS.

C...TORNADOES AND A FEW SVR TSTMS WITH HAIL SEC AND ALF TO 2 IN. EXTRM TURBC AND SEC WND GUSTS TO 65 KT. SCTD CBS WITH MAX TOPS TO 500. MEAN WIND VECTOR 24030.

D... TSTMS EXPD TO CONT STG ALG SFC BNDRY FM NR TYR TO NW OF SAT AS BNDRY MOVS SLOLY SEWD.

.. DAVID ..

May 7 5 04 AM . 78

ZCZ C WWUS RWRB 071001 1MKC

22222

SVR TSTM WATCH BULLETIN NR 141 WIBIS

VALID 071100-071600Z

AXIS 60 WNW COT-70 E SAT...40 E/S END SENT 1003Z IM

NNNN

MEAN WIND VECTOR 23030. " A FEW CBS WITH MAX TOPS TO 520.

D...S/WV TRF APCHG FM W INDUCING INCRG CNVRNC OF VERY MOIST UNSTABLE AIRMASS OVR SRN TX AGAINST SWD MVG CD FNT.

.. HALES ...

1

ZZZZZ

MAY 7 15 46 66

TORNADO WATCH BLTN NR 142 WIBIS VALID 071600-072100Z AXIS 20SW CRP-45NW BPT...60 E/S

SELS MKC 1544Z RK

NNNN

TOR NADO WATCH NUMBER 143
NATIONAL WEATHER SERVICE KANSAS CITY MO
12 53 PM CDT FRI MAY 7 1976

A...THE NATIONAL SEVERE STORMS FORECAST CENTER SAYS THERE IS A DOSSIBILITY OF TORNADOES AND SEVERE THUNDERSTORMS WITH LARGE HAIL AND DAMAGING WINDS FOR

... A SMALL PORTION OF SOUTHEAST TEXAS ...

... A LARGE PORTION OF LOUISIANA...

... AND THE EXTREME SOUTHWEST PORTION OF MISSISSIPPI...

FROM 1 30 PM CDT UNTIL 7 PM CDT THIS FRIDAY AFTERNOON AND EARLY EVENING.

THE WATCH AREA IS ALONG AND 70 STATUTE MILES EITHER SIDE OF A LINE FROM 50 MILES WEST NORTHWEST OF LAKE CHARLES LOUISIANA TO 35 MILES NORTH OF BATON ROUGE LOUISIANA.

REMEMBER. A TORNADO WATCH MEANS CONDITIONS ARE FAVORABLE FOR TORNADOES AND SEVERE THUNDERSTORMS IN AND CLOSE TO THE WATCH AREA. . PERSONS IN THESE AREAS SHOULD BE ON THE LOOKOUT FOR THREATENING WEATHER CONDITIONS AND LISTEN FOR LATER STATEMENTS AND POSSIBLE WARNINGS.

C... TOR NADOES AND A FEW SVR ISTMS WITH HAIL SFC AND ALF TO 2 1/2
IN EXTRM TURBC AND SFC WND GUSTS TO 65 KT. SCID CBS WITH MAX
TOPS TO 580. MEAN WIND VECTOR 23030.

D... SFC IMPL MOVG ENEWD FM SERN TX EXPCD TO INCR INTSTY OF TSTM ACTIVITY ALG EN BDRY ACRS LA AND SRN MS. N/S SQLN EXPCD TO MOV EWD INTO WRN PTN WW ABT 25 KT.

May 7 17 49 66

ZC ZC WWUS RWRB Ø71747 †MK C

ALL

ZZZZZ

TORNADO WATCH BLTN NR 143 WIBIS VALID Ø71830-Ø80000Z
AXIS 50WNW LCH-35N BTR...70 E/S

SELS MKC 1747Z RK

NNNN

---- WILLIAM WAT ON THE OULHATTON.

THIS TOR NADO WATCH REPLACES SEVERE THUNDERSTORM WATCH NUMBER 141 ISSUED AT 5 05 AM CDT. WATCH NUMBER 141 WILL NOT BE IN EFFECT AFTER 11 00 AM CDT.

C... TOR NADOES AND A FEW SVR TSTMS WITH HAIL SFC AND ALF TO 21/2 IN. EXTRM TURBC AND SFC WND GUSTS TO 65 KT. SCTD CBS WITH MAX TOPS TO 58%. MEAN WIND VECTOR 22025.

D... INCRSG TSTM DVLPMNT EXPCD IN VRY UNSTBL AMS WITH STGST ACTVY BGNG VCNTY OLD SQLN BNDRY NR BACK EDGE OF WATCH.

.. WILSON ...



ZZZZZ

SVR TSTM WATCH BULLETIN NR 144 WIBIS

VALID 101900 - 102300

AXIS 40 SE LFT - 10 SW IAH ... 40 E/S

SELS

1 84 4DA

BULLETIN SEVERE THUNDERSTORM WATCH NUMBER 144 NATIONAL WEATHER SERVICE KANSAS CITY MO 1 50 PM CDT MON MAY 10 1976

A...THE NATIONAL SEVERE STORMS FORECAST CENTER SAYS THERE IS A POSSIBILITY OF SEVERE THUNDERSTORMS WITH LARGE HAIL AND DAMAGING WINDS FOR

MAR 11 18 47 186

PORTIONS OF SOUTHEAST TEXAS AND A PORTION OF SOUTHERN LOUISIANA.

FROM 2 PM CDT UNTIL 6 PM CDT THIS MONDAY AFTERNOON.

THE WATCH AREA IS ALONG AND 40 STATUTE MILES EITHER SIDE OF A LINE FROM 10 STATUTE MILES SOUTHWEST OF HOUSTON TEXAS TO 40 STATUTE MILES SOUTHEAST OF LAFAYETTE LOUISIANA.

REMEMBER..A SEVERE THUNDERSTORM WATCH MEANS CONDITIONS ARE FAVORABLE FOR SEVERE THUNDERSTORMS IN AND CLOSE TO THE WATCH AREA...PERSONS IN THESE AREAS SHOULD BE ON THE LOOKOUT FOR THREATENING WEATHER CONDITIONS AND LISTEN FOR LATER STATEMENTS AND POSSIBLE WARNINGS.

C...A FEW SVR TSTMS WITH HAIL SFC AND ALF TO 2 IN. EXTRM TURBO AND SFC WND GUSTS TO 65 KT. A FEW CBS WITH MAX TOPS TO 550. MEAN WIND VECTOR 26030.

D...STG TSTMS EXPCD TO CONT DVLPG IN UNSTBL AMS ALG SFC BNDRY FM
SE
TX INTO SRN LA.

NNNN ZCZC WWUS RWRC 112318 † MKC

7.7.7.7.7

SVR TSTM WATCH BULLETIN NR 145 WIBIS

VALID. .. CURRENT TIL 12 04 90 Z

AXIS .. DD O- ONL .. . 50 E/S

NNNN

HIVU DAMAGAMA WARDA . ..

PORTIONS OF CENTRAL NEBRASKA PORTIONS OF WESTERN AND CENTRAL KANSAS

FROM THE PRESENT TIME UNTIL 11.00 PM CDT THIS TUESDAY EVENING.

THE WATCH AREA IS ALONG AND 50 STATUTE MILES EITHER SIDE OF A INE FROM DODGE CITY KANSAS TO O NEILL NEBRASKA.

REMEMBER.. A SEVERE THUNDERSTORM WATCH MEANS CONDITIONS ARE FAVORABLE FOR SEVERE THUNDERSTORMS IN AND CLOSE TO THE WATCH AREA... PERSONS IN THESE AREAS SHOULD BE ON THE LOOKOUT FOR THREATENING WEATHER CONDITIONS AND LISTEN FOR LATER STATEMENTS AND POSSIBLE WARNINGS.

C... A FEW SVR TSTMS WITH HAIL SFC AND ALF TO 1 3/4 IN. EXTRM TURBC
AND SFC WND GUSTS TO 65 KT. A FEW CBS WITH MAX TOPS TO 500.
MEAN WIND VECTOR 25020.

D...LN TSTMS THRU W CNRTRL NEB SWD INTO WRN KANS MOVE EWD ABT 20 KTS EXPCD TO RMN STG NXT 4 HRS.

NNNN11A ZC ZC WWUS RWRB 121747 †K CYM7

ZZZZZ

MAY 12 12 53 PH . 76

SVR TSTM WATCH BULLETIN NR 146 WIBIS VALID 121800Z-130000Z
AXIS 40 NW TXK-50 SE ESF...70 E/S

TORNADO WATCH BULLETIN NR 147 WIBIS VALID 122000Z-130200Z
AXIS SJT-30 ENE FSM...70 E/S
SELS

FROM 1 PM CDT UNTIL 7 PM CDT THIS WEDNESDAY AFTERNOON AND EVENING.

THE WATCH AREA IS ALONG AND 70 STATUTE MILES EITHER SIDE OF A LINE FROM 40 STATUTE MILES NORTHWEST OF TEXARKANA ARKANSAS TO 50 STATUTE MILES SOUTHEAST OF ALEXANDRIA LOUISIANA.

REMEMBER.. A SEVERE THUNDERSTORM WAT THE MEANS CONDITIONS ARE FAVORABLE FOR SEVERE THUNDERSTORMS IN AND CLOSE TO THE WAT THE AREA...PERSONS IN THESE AREAS SHOULD BE ON THE LOOKOUT FOR THREATENING WEATHER CONDITIONS AND LISTEN FOR LATER STATEMENTS AND POSSIBLE WARNINGS.

C... A FEW SVR TSTMS WITH HAIL SFC AND ALF TO 21/2 IN. EXTRM TURBO AND SFC WND GUSTS TO 65 KT. A FEW CBS WITH MAX TOPS TO 550. MEAN WIND VECTOR 28020.

D... TSTMS EXPCD TO CONT TO DVLP AND INCRS IN INTNSTY IN MOIST UNSTBL AMS ALG LO LVL BNDRY FM SE LA INTO SW AR.

.. DAVID ..

NNNN

NNNNIIA ZC ZC WWUS RWRB 121747 TK CYM7

2ZZZ

SVR TSTM WATCH BULLETIN NR 146 WIBIS VALID 121800Z-130000Z
AXIS 40 NW TXK-50 SE ESF...70 E/S

TORNADO WATCH BULLETIN NR 147 WIBIS VALID 122000Z-130200Z
AXIS SJT-30 ENE FSM...70 E/S

AND DAM AN AND

PORTIONS OF NORTHERN AND WESTERN TEXAS PORTIONS OF SOUTHERN AND EASTERN OKLAHOMA AND A PORTION OF WESTERN ARKANSAS.

FROM 3 PM CDT UNTIL 9 PM CDT THIS WEDNESDAY AFTERNOON AND EVENING.

THE WATCH AREA IS ALONG AND 70 STATUTE MILES EITHER SIDE OF A LINE FROM SAN ANGELO TEXAS TO 30 STATUTE MILES EAST NORTHEAST OF FORT SMITH ARKANSAS.

REMEMBER.. A TORNADO WATCH MEANS CONDITIONS ARE FAVORABLE FOR TORNADOES AND SEVERE THUNDERSTORMS IN AND CLOSE TO THE WATCH AREA...PERSONS IN THESE AREAS SHOULD BE ON THE LOOKOUT FOR THREATENING WEATHER CONDITIONS AND LISTEN FOR LATER STATEMENTS AND POSSIBLE WARNINGS.

C.. TORNADOES AND A FEW SVR TSTMS WITH HAIL SFC AND ALF TO 2 IN. EXTRM TURBC AND SFC WND GUSTS TO 70 KT. SCTD CBS WITH MAX TO PS TO 580. MEAN WIND VECTOR 27025.

D... ISIMS EXPCD TO DVLP AND INTNSFY IN LO LVL CNVRGC ZONE OF VRY UNSTBL AMS ALG SFC BNDRY FM NE OK INTO W CNTRL TX. BNDRY EXPCD TO MOV SEWD 15 TO 20 KT.

. . DAVID ..

NNNN ZCZC WWUS RWRC 122242 +MKC

ZZZZZ

SVR TSTM WATCH BULLETIN NR 148 WIBIS

VALID ... CURRENT TIME TIL 04Z

AXIS...GWO-HRO...60E/S

REPLACES WW 146

EXTREME SOUTH CENTRAL MISSOURI

... GALWAY ... RESERVOIDS AND SERVING THE PROPERTY OF THE PARTY OF THE PROPERTY OF THE PARTY OF TH

FUR LAIER STATEMENTS HOU .. COULDE WHITELES.

B ... OTHER WATCH INFORMATION ..

THIS SEVERE THUNDERSTORM WATCH REPLACES SEVERE THUNDERSTORM WATCH NUMBER 146 ISSUED AT 1247 PM CDT. WATCH NUMBER 146 IS NO LONGER IN EFFECT.

C...A FEW SVR TSTMS WITH HAIL SFC AND ALF TO 13/4 IN. EXTRM TURBC AND SFC WND GUSTS TO 60 KT. A FEW CBS WITH MAX TOPS TO 550. MEAN WIND VECTOR 27020.

D...TSTMS THRU CHTRL AR RMN STG MOVG SLOLY EWB AND NEWD ABT 20 KT.

.. GALWAY ..

ZCZC WWUS RWRB 13 0024 TMKC

ZZZZZ

SVR TSTM WATCH BULLETIN NR 149 WIBIS

VAL ID... 13 # 100- 13 #6 00 Z

AXIS .. AUS- ELD. .. 70 E/S

REPLACES WW 147

POSSIBILITY OF SEVERE THUNDERSTORMS WITH LARGE HAIL AND DAMAGING WINDS FOR

PORTIONS OF CENTRAL AND EASTERN TEXAS SOUTHWEST ARKANSAS NORTHWEST LOUISIAFA

FROM 8.00 PM CDT UNTIL 1 AM CDT THIS WEDNEDAY EVENING.

THE WATCH AREA IS ALONG AND 70 STATUTE MILES EITHER SIDE OF A LINE FROM AUSTIN TEXAS TO ELDORADO ARKASAS.

REMEMBER. A SEVERE THUNDERSTORM WATCH MEANS CONDITIONS ARE FAVORABLE FOR SEVERE THUNDERSTORMS IN AND CLOSE TO THE WATCH AREA. . PERSONS IN THESE AREAS SHOULD BE ON THE LOOKOUT FOR THREATENING WEATHER CONDITIONS AND LISTEN FOR LATER STATEMENTS AND POSSIBLE WARNINGS.

B... OTHER WATCH INFORMATION ..

THIS SEVERE THUNDERSTORM WATCH REPLACES TORNADO WATCH NUMBER 147 ISJUED AT 12.54 PM CDT. WATCH NUMBER 147 WILL NOT BE IN EFFECT AFTER 8.00 PM CDT.

C...A FEW SVR TSTMS WITH HAIL SFC AND ALF TO 1 3/4 IN. EXTRM TURBC
AND SFC WND GUSTS TO 60 KT. A FEW CBS WITH MAX TOPS TO 550.
MEAN WIND VECTOR 27025.

D...TSTMS THRU TX INTO SW AR EXPCD TO MOV EWD AND SEWD RM NG STG NXT 4 TO 5 HRS.

ZCZC WW US RWRB 13 1705 T K CY M7

MAY 13 12 00 191 076

ZZZZZ

TOR NADO WATCH BULLETIN NR 150 WIB IS VALID 13 19 00-140 100Z AXIS OR X- GPT ... 70 E/S SELS

NNNN

LINE the weller.

REMEMBER. . A TORNADO WATCH MEANS CONDITIONS ARE FAVORABLE FOR TORNADOES AND SEVERE THUNDERSTORMS IN AND CLOSE TO THE WATCH AREA. . . PERSONS IN THESE AREAS SHOULD BE ON THE LOOKOUT FOR THREATENING WEATHER CONDITIONS AND LISTEN FOR LATER STATEMENTS AND POSSIBLE WARNINGS.

C...TORNADOES AND A FEW SUR TSTMS WITH HAIL SEC AND ALF TO 2
IN. EXTRM TURBC AND SEC WND GUSTS TO 70 KT. SCID CBS WITH MAX TOPS TO 560. MEAN WIND VECTOR 22030.

D...LN TSTMS CRNTLY FM E OF MLU TO TO W OF BTR EXPCD TO MOV FWD AND INTNSFY IN VRY UNSTBL AMS UNDER UPPER DIFFLUENT ZONE.

E...OTR TSTMS...WW MAY BE NEEDED LTR THIS AFTN FM WRN TN INTO

.. DAVID ..

ZCZC WWUS RWRA 13 19 04 † KCYM7

May 13 19 09 66

77777

TOR NADO WATCH BULLETIN NR 151 WIBIS VALID 132000-140200Z
AXIS 40 SSE MKL-30 N IND...70 E/S
SELS

NNNN

STATUTE MILES SOUTH SOUTHEAST OF JACKSON TENNESSEE.

REMEMBER..A TORNADO WATCH MEANS CONDITIONS ARE FAVORABLE FOR TORNADOES AND SEVERE THUNDERSTORMS IN AND CLOSE TO THE WATCH AREA...PERSONS IN THESE AREAS SHOULD BE ON THE LOOKOUT FOR THREATENING WEATHER CONDITIONS AND LISTEN FOR LATER STATEMENTS AND POSSIBLE WARNINGS.

C...TORNADOES AND A FEW SVR TSTMS WITH HAIL SFC AND ALF TO 2 IN. EXTRM TURBC AND SFC WND GUSTS TO 70 KT. SCTD CBS WITH MAX TOPS TO 500. MEAN WIND VECTOR 21030.

D...TSTMS EXPCD TO INTNSFY IN WRM MOIST AMS ALG AND AHD OF SFC FNT IN ZONE OF FVRBL SFC PRESS FALLS.

768 RMRB 14 12031

77777

SVR TSTM WATCH BULLETIN NO 152 WIBYRY IN 00 34 66

VAL 10 140100-140400Z

AXIS 60 E TCL -25 N PNS ... 60 E/S

REPLACES WW 150

NNN

REMEMBER. . A SEVENE FAVOR ABLE FOR SEVERE THUNDERSTORMS AND AND WATCH AREA. . PERSONS IN THESE AREAS SHOULD BE ON THE LOOKOUT FOR THREATENING WEATHER CONDITIONS AND LISTEN FOR LATER STATEMENTS AND POSSIBLE WARNINGS.

B. . . OTHER WATCH INFORMATION . .

THIS SEVERE THUNDERSTORM WATCH REPLACES TORNADO WATCH NUMBER 150 ISSUED AT 12 09 PM CDT. WATCH NUMBER 150 WILL NOT BE IN EFFECT AFTER 8 PM CDT.

G .. A FEW SUR TSTMS WITH HAIL SFC AND ALF TO 1 1/2 IN. EXTRM AND SFC WND GUSTS TO 65 KT. A FEW CBS WITH MAX TOPS TO 480.

D. . . LN TSTMS FM NR TCL TO MOB MOVG EWD 15-20 KTS EXPCD TO RMN STG NXT 2-3 HRS AND BGN DCRG IN INTSTY THRFTR.

.. GALWAY ..

NNNN ZCZC WWUS RWRB 142038 1KCYM7

MAY 14 20 47 66

ZZZZZ

TORNADO WATCH BULLETIN NR 154 WIBIS

VALID 142100Z-150100Z

AXIS 10 W ELD - LFT ... 70 E/S

SELS

ON THE COT UNTIL 8 PM OUT THIS EPIDAL ATTERNOON AND EVEN NO.

LINE FROM 10 MILES WEST OF EL DORADO ARKANSAS TO LAFAYETTE

REMEMBER.. A TORNADO WATCH MEANS CONDITIONS ARE FAVORABLE FOR TORNADOES AND SEVERE THUNDERSTORMS IN AND CLOSE TO THE WATCH AREA...PERSONS IN THESE AREAS SHOULD BE ON THE LOOKOUT FOR THREATENING WEATHER CONDITIONS AND LISTEN FOR LATER STATEMENTS AND POSSIBLE WARNINGS.

C...TORNADOES AND A FEW SVR TSTMS WITH HAIL SFC AND ALF TO 2 IN. EXTRM TURBC AND SFC WND GUSTS TO 65 KT. SCTD CBS WITH MAX TOPS TO 400. MEAN WIND VECTOR 23035.

D... TSTMS DVLPG ALG CD FNT EXPCD TO INSTFY.

.. DAVID ..

ZCZC
WWUS RWRB 142346
†MK C
ZZZZZ

TORNADO WATCH BULLETIN NR 155 WIBIS

WAL ID 150000Z-150400Z

AXIS 35 E BTR-25 E GWO 70 E/S

END SENT 2348Z IM

NNNN

IN EFFECT AFTER 7.00 PM.

C...TORNADOES AND A FEW SVR TSTMS WITH HAIL SFC AND ALF TO 11/2 IN. EXTRM TURBC AND SFC WND GUSTS TO 65 KT. SCTD CBS WITH MAX TOPS TO 450. MEAN WIND VECTOR 21040.

D...TSTMS ALG MS RVR EXPCTD TO RMND STG NXT TWO TO THREE HRS WITH ACTIVTY MOVG EWD 20 KT.

NNNN 7C7C WWIIS RWRA 151612 1MKC

77777

TORNADO WATCH BULLETIN NR 156 WIBIS

VALID ... 151800Z - 160000Z

AXIS ... MKL-30 NE EVV ... 70E/S

AND DAMAGING WINDS FOR

PORTIONS OF WESTERN AND MIDDLE TENNESSEE PORTIONS OF WESTERN KENTUCKY PORTIONS OF SOUTHERN INDIANA AND A PORTION OF SOUTHEAST ILLINOIS.

FROM 1 PM CDT UNTIL 7 PM CDT THIS SATURDAY AFTERNOON AND FUFNING.

THE WATCH AREA IS ALONG AND 70 STATUTE MILES EITHER SIDE OF A LINE FROM JACKSON TENNESSEE TO 30 STATUTE MILES NORTHEAST OF EVANSVILLE INDIANA.

REMEMBER..A TORNADO WATCH MEANS CONDITIONS ARE FAVORABLE FOR TORNADORS AND SEVERE THUNDERSTORMS IN AND CLOSE TO THE WATCH AREA...PERSONS IN THESE AREAS SHOULD BE ON THE LOOKOUT FOR THREATENING WEATHER CONDITIONS AND LISTEN FOR LATER STATEMENTS AND POSSIBLE WARNINGS.

C...TORNADOES AND A FEW SUR TSTMS WITH HAIL SFC AND ALF TO 21/2 IN. EXTRM TURBO AND SFC WND GUSIS TO 60 KT. SCTD CBS WITH MAX TOPS TO 420. MEAN WIND VECTOR 18040.

D... TSTMS EXPCD TO CONT DVLPG AND INTNSFY AS COLD UPPR LO MOVS SLOLY NNEWD OVR WW AREA.

F...OTR TSTMS...WW MAY BE REORD E GA INTO ERN NO NXT FEW HRS.

NINN ZOZC WWUS RWRA 151658 † MKC

ZZZZZ

.... ORRECTION ...

TOR NADO WATCH BULLETIN NR 157 WIBIS

VALID. .. CURRENT- 1523 00 Z

AXIS ... 50 ENE DAN-60 S CAE. .. 70 E/S

AND UAITHO LINE WATER

CENTRAL AND EASTERN SOUTH CAROLINA PORTIONS OF CENTRAL AND EASTERN NORTH CAROLINA AND PORTIONS OF SOUTH CENTRAL VIRGINIA.

FROM NOW UNTIL 7 PM EDT THIS SATURDAY AFTERNOON AND EVENING.

THE WATCH AREA IS ALONG AND 70 STATUTE MILES EITHER SIDE OF A LINE FROM 60 STATUTE MILES SOUTH OF COLUMBIA SOUTH CAROLINA TO 50 STATUTE MILES EAST NORTHEAST OF DANVILLE VIRGINIA.

REMEMBER. . A TORNADO WATCH MEANS CONDITIONS ARE FAVORABLE FOR TORNADOES AND SEVERE THUNDERSTORMS IN AND CLOSE TO THE WATCH AREA. . PERSONS IN THESE AREAS SHOULD BE ON THE LOOKOUT FOR THREATENING WEATHER CONDITIONS AND LISTEN FOR LATER STATEMENTS AND POSSIBLE WARNINGS.

C... TOR NADO ES AND A FEW SVR TSTMS WITH HAIL SFC AND ALF TO 11/2 IN. EXTRM TURBC AND SFC WND GUSTS TO 65 KT. SCTD CBS WITH MAX TO PS TO 55 0. MEAN WIND VECTOR 20030.

D... TSTMS EXPCD TO INTNSFY IN UNSTBL AMS AND MOV NWD ABT 30 KT

NNNN ZCZC WWUS RWRA 15 19 54 + MKC

22222

TORNADO WATCH BULLETIN NR 158 WIBIS

VALID. .. 152030 Z- 160300 Z

AXIS .. 20 E IND-60 SW CSV. . . 70E/S

REPLACES WW 156

NNN A CONTRACTOR OF THE PROPERTY OF THE PROPER

THE NATIONAL SEVERE STORMS FURELAST CENTER HAD CARRELE TORNADO WATCH NUMBER 158 ISSUED AT 2017 PM EDT FOR...

PORTIONS OF CENTRAL AND SOUTHERN INDIANA PORTIONS OF WESTERN AND CENTRAL KENTUCKY MIDDLE AND PORTIONS OF EASTERN TENNESSEE AND A SMALL PORTION OF SOUTHWEST OHIO

LI ... HALES ...

REI TOR WAT LOO FOR

E

TI

-- WARNINGS. ... LISTEN

B. . . OINER WAICH INFORMATION . .

THIS TOR NADO WATCH REPLACES TORNADO WATCH NUMBER 15 6 ISSUED AT 11.18 AM CDT. WATCH NUMBER 156 WILL NOT BE IN EFFECT AFTER 3.30 PM CDT.

C.. TOR NADOES AND A FEW SVR TSTMS WITH HAIL SFC AND ALF TO 21/2
IN. EXTRM TURBC AND SFC WND GUSTS TO 60 KT. SCTD CBS WITH MAX

AREA OF SFC PRESS FALLS UNDER UPPER DIFFLUENT ZONE.

WWUS RWRA 152201 TOZC +MKC

18 May 13 0 00 84 876

77777

TORNADO WATCH BULLETIN NR 159 WIBIS

VALID 152230-1603007.

AXIS 40 S TYS-70 NE LEX....50 E/S

Lunad read 955 PM FDT]

MKC 160255

BULLETIN TORNADO WATCH CANCELLATION NATIONAL WEATHER SERVICE KANSAS CITY MO 6 05 PM EDT SAT MAY 15 19 76

THE NATIONAL SEVERE STORMS FORECAST CENTER HAS CANCELLED TORNADO WATCH NUMBER 159 ISSUED AT 6 05 PM EDT FOR. ..

MOST OF EASTERN TENNESSEE MOST OF EASTERN KENTUCKY A SMALL PORTION OF SOUTHWEST VIRGINIA A SMALL PORTION OF SOUTHERN OHIO AND A SMALL PORTION OF WESTERN NORTH CAROLINA

... HALES ...

IN INIA IA ZCZC WW US RWRD PMXC-

ZZZZZ

TORNADO WATCH BULLETIN NR 160 WIBIS

VALID CURRENT-160400Z

AXIS 60 WNW PIA-20 E MIE.... 60 E/S

May 15 23 31 166

NNN

TORNADULU AND . WATCH AREA ... PERSONO IN THE LOOKOUT FOR THREATENING WEATHER CONDITION - ALL FOR LATER STATEMENTS AND POSSIBLE WARNINGS.

C ... TORNADOES AND A FEW SVR TSTMS WITH HAIL SFC AND ALF TO 1 1/2 IN. EXTRM TURBC AND SFC WND GUSTS TO 65 KT. SCTD CBS WITH MAX TOPS TO 380. MEAN WIND VECTOR 19035.

D... LN TSTMS ASSOCIATED WITH UPR LO MOVG NWD THRU WATCH AREA.

.. HALES ..

NNNN ZCZC WWUS RWRA 162007

ZZZZZ

SUR TSTM WATCH BULLETIN NR 162 WIBIS

VA 10 . . . 1 62 93 9- 17 81 89 Z

AXIS ... 55 NE JHW-40 SE CHO. .. 70 E/ S

NNNN

A LARGE PORTION OF CENTRAL AND WESTERN PENNSYLVANIA A SMALL PORTION OF WESTERN NEW YORK STATE PORTIONS OF WESTERN AND CENTRAL MARYLAND A PORTION OF EASTERN WEST VIRGINIA A PORTION OF NORTHERN VIRGINIA THE DISTRICT OF COLUMBIA

FROM 4 30 PM EDT UNTIL 9 PM EDT THIS SUNDAY AFTERNOON AND EVENING.

THE WATCH AREA IS ALONG AND 70 STATUTE MILES EITHER SIDE OF A LINE FROM 55 MILES NORTHEAST OF JAMESTOWN NEW YORK TO 40 MILES SOUTHEAST OF CHARLOTTESVILLE VIRGINIA.

REMEMBER.. A SEVERE THUNDERSTORM WATCH MEANS CONDITIONS ARE FAVORABLE FOR SEVERE THUNDERSTORMS IN AND CLOSE TO THE WATCH AREA.. PERSONS IN THESE AREAS SHOULD BE ON THE LOOKOUT FOR THREATENING WEATHER CONDITIONS AND LISTEN FOR LATER STATEMENTS AND POSSIBLE WARNINGS.

C... A FEW SVR TSTMS WITH HAIL SFC AND ALF TO ONE IN. EXTRM TURBC AND SFC WND GUSTS TO 60 KT. A FEW CBS WITH MAX TOPS TO 450. MEAN WIND VECTOR 21030.

D. . . ISTMS DVLPG ALNG LO LVL CNVG LN NR W EDGE OF WW EXPCD TO INTSFY.

NNNN ZCZ C WWUS RWRB 180325

ZZZZZ

TORNADO WATCH BULLETIN NR 163 WIBIS MAN 18 13 27 68 VALID CURRENT -180800Z

AXIS 40 W AMG -FLO....50 E/S

NNNN

FROM NOW UNTIL 4 AM EU.
EARLY TUESDAY MORNING.

THE WATCH AREA IS ALONG AND 50 STATUTE MILES EITHER SIDE OF A LINE FROM 40 MILES WEST OF ALMA GEORGIA TO FLORENCE SOUTH CAROLINA.

REMEMBER.. A TORNADO WATCH MEANS CONDITIONS ARE FAVORABLE FOR TORNADOES AND SEVERE THUNDERSTORMS IN AND CLOSE TO THE WATCH AREA.. PERSONS IN THESE AREAS SHOULD BE ON THE LOCKOUT FOR THREATENING WEATHER CONDITIONS AND LISTEN FOR LATER STATEMENTS AND POSSIBLE WARNINGS.

C.. TORNADOES AND A FEW SVR TSTMS WITH HAIL SFC AND ALF TO 2
IN. EXTRM TURBC AND SFC WND GUSTS TO 65 KT. SCTD CBS WITH MAX
TOPS TO 500. MEAN WIND VECTOR 23050.

D... STG LN TSTMS DVPG OVR AND OF SHRTWV UNDER DIFFLUENCE ALF EXPCD TO CONT STG AND DVLP ENEWD DRG NEXT FEW HRS.

. . HALES ..

ZCZC

WWUS RWRA 181811

† MKC

ZZZZZ

TORNADO WATCH BULLETIN NR 164 WIBIS

VAL ID. . . 181900- 19 0000 Z

AXIS ... 10 NE CRE- 10 NW SBY. .. 70 E/S

POSSIBILITY OF TORNADUES HAVE AND DAMAGING WINDS FOR

EASTERN NORTH CAROLINA
EASTERN VIRGINIA
THE SOUTHEASTERN PORTION OF MARYLAND
AND A SMALL PORTION OF NORTHEAST SOUTH CAROLINA

FROM 3 00 PM EDT UNTIL 8 00 PM EDT THIS TUESDAY AFTER NOON.

THE WATCH AREA IS ALONG AND 70 STATUTE MILES EITHER SIDE OF A LINE FROM 10 MILES NORTH EAST OF MYRTLE BEACH SOUTH CAROLINA TO 10 MILES MORTHWEST OF SALISBURY MARYLAND.

REMEMBER.. A TORNADO WATCH MEANS CONDITIONS ARE FAVORABLE FOR TORNADOES AND SEVERE THUNDERSTORMS IN AND CLOSE TO THE WATCH AREA...PERSONS IN THESE AREAS SHOULD BE ON THE LOOKOUT FOR THREATENING WEATHER CONDITIONS AND LISTEN FOR LATER STATEMENTS AND POSSIBLE WARNINGS.

C... TORNADOES AND A FEW SVR TSTMS WITH HAIL SFC AND ALF TO 2 IN. EXTRM TURBC AND SFC WND GUSTS TO 65 KT. SCTD CBS WITH MAX TOPS TO 480. MEAN WIND VECTOR 23040.

D... TSTMS EXPCD TO INTSFY IN UNSTBL AMS ALG COASTAL SXNS OF VA AND NG.

.. MAGOR. .

GNNN 7CZC WWUS RWRC 222048 +MKC

77777

TORNADO WATCH BULLETIN NR 165 WIBIS

VALID GWWTQPPZ-230300Z

AXIS 20 ESE BGS-40 ESE GAG...70 E/S

NNN

C...TORNADOES AND A FEW SVR TSTMS WITH HAIL SFC AND ALF TO 2 1/2 IN. EXTRM TURBC AND SFC WND GUSTS TO 65 KT. SCTD CBS WITH MAX TOPS TO 550. HEAN WIND VECTOR 27030.

May 21 1 10 175

B...TSTM ACTIVITY EXPCD TO CONT INCRG RPDLY ALG WK FNTL BDRY FM WRN OK SWWD INTO WRN TX.

.. WILSON ..

NNNN LA Z GZ NM A OT

May 23 13 10 '75

NNNN ZCZC. WWUS RWRB 231307 +MKC

ZZZZZ

TORNADO WATCH BULLETIN NR 166 WIBIS VALID CURRENT-281800Z AXIS 60 ESE TPA-60 NNW VLD 70 E/S

THE WATCH AREA IS ALONG AND 70 STATUTE MILES CI...... LINE FROM 60 STATUTE MILES EAST SOUTHEAST OF TAMPA FLORIDA TO 60 STATUTE MILES NORTH NORTHWEST OF VALDOSTA GEORGIA.

REMEMBER. A TORNADO WATCH MEANS CONDITIONS ARE FAVORABLE FOR TORNADOES AND SEVERE THUNDERSTORMS IN AND CLOSE TO THE WATCH AREA. . PERSONS IN THESE AREAS SHOULD BE ON THE LOCKOUT FOR THREATENING WEATHER CONDITIONS AND LISTEN FOR LATER STATEMENTS AND POSSIBLE WARNINGS.

C.. TORNADOES AND A FEW SVR TSTMS WITH HAIL SFC AND ALF TO I IN. EXTRM TURBC AND SFC WND GUSTS TO 65 KT. SCTD CBS WITH MAX TOPS TO 580. MEAN WIND VECTOR 22035.

D... TSTMS DULPG RPDLY IN ERN GULF APCHG CNTRL FL COAST EXPCD TO MOV NNEWD ABT 3 0-35 KT.

WUS RWEB 231714

77777

TORNADO WATCH BULLETIN NR 167 WIBIS MAY 23 17 17 75

VALID 231800-232200Z

AXIS 60 ESE TPA-60 NNW VLD ... 70 E/S

REPLACES WW 166

NNNN

Of all particle of the algebra and the area of the are

WATCH AREA.. PERSONS IN THESE AREAS SHOULD BE ON THE LOOKOUT FOR THREATENING WEATHER CONDITIONS AND LISTEN FOR LATER STATEMENTS AND POSSIBLE WARNINGS.

B...THIS TORNADO WATCH REPLACES TORNADO WATCH NUMBER 166
ISSUED AT 9 12 AM EDT. WATCH NUMBER 166 WILL NOT BE IN EFFECT
AFTER 2 PM EDT.

C.. TORNADOES AND A FEW SVR TSTMS WITH HAIL SFC AND ALF TO I IN. EXTRM TURBC AND SFC WND GUSTS TO 65 KT. SCTD CBS WITH MAX TOPS TO 550. MEAN WIND VECTOR 22035.

D..., N OF STG TSTMS IN ERN GULF APCHG W COAST OF FL IN RESPONSE TO S/W TROF MOVG NEWD ABT 30 KT.

May 23 1 9 5 6 '75

ZCZC WWUS RWRC 231955 COR 1MKC

77777

TORNADO WATCH BULLETIN NR 168 WIBIS
VALID 232030Z-240200Z
AXIS 15 SW ABI-25 SE CLL...70 E/S

NNNN

C...TOR NADOES AND A FEW SVR TSTMS WITH HAIL SFC AND ALF TO 2
IN. EXTRM TURBC AND SFC WND GUSTS TO 70 KT. SCTD CBS WITH MAX
TOPS TO 550. MEAN WIND VECTOR 28025.

D... ISIMS EXPCD TO DULP AND INTNSFY IN LOW LVL CNVRGC ZONE ALG OLD INSTBY LN FM NE OF CLL TO NR AUS TO NR ABI. HOT DRY AIR IN SW TX PUSHG SLOLY EWD INTO AREA FVRBL PRESS FALLS UNDER DIFFLUENT ZONE AT JET LVL. May 24 01 25.125

ZCZC WWUS RWRB 240121 TMKC

IA

ZZZZZ

SVR TSTM WATCH BLTN NR 169 WIBIS VALID 240200-240600Z AXIS 40SE SAT-60ENE ACT...70 E/S

REPLACES WW 168

SELS MKC 0122Z RK

THE WATCH AREA IS ALONG AND 70 STATUTE MILES EITHER SIDE OF A LINE FROM 40 MILES SOUTHEAST OF SAN ANTONIO TO 60 MILES EAST NORTHEAST OF WACO TEXAS.

REMEMBER.. A SEVERE THUNDERSTORM WATCH MEANS CONDITIONS ARE FAVORABLE FOR SEVERE THUNDERSTORMS IN AND CLOSE TO THE WATCH AREA... PERSONS IN THESE AREAS SHOULD BE ON THE LOOKOUT FOR THREATENING WEATHER CONDITIONS AND LISTEN FOR LATER STATEMENTS AND POSSIBLE WARNINGS.

B... OTHER WATCH INFORMATION ..

THIS SEVERE THUNDERSTORM WATCH REPLACES TORNADO WATCH NUMBER 168 ISSUED AT 2 52 PM CDT. WATCH NUMBER 168 WILL NOT BE IN EFFECT AFTER 9 00 PM.

C... A FEW SVR TSTMS WITH HAIL SFC AND ALF TO 2 IN. EXTRM TURBO AND SFC WND GUSTS TO 65 KT. A FEW CBS WITH MAX TOPS TO 500.

MEAN WIND VECTOR 32020.

D...ZONE OF TSTMS EXPCD TO CONT MOVE SEWD WITH LTL CHE IN

... WIL SO N ...

TTOTT

ZCZC WWUS RWRB 241950 * MKC

ZZZZZ

SVR TSTM WATCH BULLETIN NR 170 WIBIS

VALID 242888 Z-25 01 88 Z

AXIS 25 W NEW-15 NE 39 J... 60 E/S

END SENT 1953 Z IM

NNNN

PORTION OF SOUTHWEST ALABAMA SMALL PORTION OF EXTREME WEST FLORIDA

FROM NOW UNTIL 8 PM CDT THIS MONDAY AFTERNOON AND EVENING.

THE WATCH AREA IS ALONG AND 60 STATUTE MILES EITHER SIDE OF A LINE FROM 25 STATUTE MILES WEST OF NEW ORLEANS LOUISIANA TO 15 STATUTE MILES NORTHEAST OF EVERGREEN ALABAMA.

REMEMBER..A SEVERE THUNDERSTORM WATCH MEANS CONDITIONS ARE FAVORABLE FOR SEVERE THUNDERSTORMS IN AND CLOSE TO THE WATCH AREA...PERSONS IN THESE AREAS SHOULD BE ON THE LOOKOUT FOR THREATENING WEATHER CONDITIONS AND LISTEN FOR LATER STATEMENTS AND POSSIBLE WARNINGS.

C...A FEW SVR TSTMS WITH HAIL SFC AND ALF TO 2 IN. EXTRM TURBC AND SFC WND GUSTS TO 65 KT. A FEW CBS WITH MAX TOPS TO 530. MEAN WIND VECTOR 30030.

D...STG TSTMS DVLPG IN MOIST UNSTABLE AIRMASS WITH JET STREAM FM SHV TO NR MSY AND CD ADVECTION WITH S/WV TRF.

Z CZ C † K CYM7

ZZZZZ

MAY 24 22 14.75

TOR NADO WATCH BULLETIN NR 171 WIBIS VALID 2422387-2584887 AXIS 68 W LBB-28 S BWD. .. 78 E/S

NN NN

REMEMBER..A TURNADO WHICH TORNADOES AND SEVERE THUNDERSTORMS IN AND CLOSE TO THE WATCH AREA...PERSONS IN THESE AREAS SHOULD BE ON THE LOOK OUT FOR THREATENING WEATHER CONDITIONS AND LISTEN FOR LATER STATEMENTS AND POSSIBLE WARNINGS.

C...TORNADOES AND A FEW SVR TSTMS WITH HAIL SFC AND ALF TO 3 IN. EXTRM TURBC AND SFC WND GUSTS TO 65 KT. SCTD CBS WITH MAX TOP S TO 550. MEAN WIND VECTOR 26025.

D...TSTMS DVLPG RPDLY ALG ERN BDRY LO LVL THERMAL RIDGE EXPCD TO CONT VRY STG WITH CELLS MOVG EWD 25 TO 30 KTS UNDER FAVORABLE UPR JET PATTERN.

..WILSON..

MAY 25 15 40 75

ZC ZC WWUS RWRC 251546 †MK C

ALL

ZZZZZ

SVR TSTM WATCH BLTN NR 172 WIBIS
VALID CURRENT-252000Z
AXIS 30NW MWL-80E ACT...40 EITHER SIDE

SELS 1546Z RK

MNN

FAVORABLE FUR SEVERE INCOMPENDATION OF THE WATCH AREA... PERSONS IN THESE AREAS SHOULD BE ON THE LOOKOUT FOR THREATENING WEATHER CONDITIONS AND LISTEN FOR LATER STATEMENTS AND POSSIBLE WARNINGS.

C...A FEW SVR TSTMS WITH HAIL SFC AND ALF TO 23/4 IN. EXTRM TURBC AND SFC WND GUSTS TO 75 KT. A FEW CBS WITH MAX TOPS TO 520.

D...VRY STG CLUSTER OF TSTMS OVR N CNTRL TX EXPCD TO CONT STG AND MOV SEWD ALG SFC BNDRY UNDER FVRBL UPPER JET PATTERN.

-

May 25 17 51 75 ALL REPORT OF THE EXPLANABLE OF THE PROPERTY.

CATACONEL SEATING COLUNICE ESSESSE CLEVE SO ZCZC WWUS RVRC 251747 WWUS RVRC 251747

77777

TORNADO WATCH BLTN NR 173 WIBIS VALID 252000-260200Z AXIS 20W DRT-70NW ABI...70 EITHER SIDE

SELS 1747Z RK

TOTEN FOR LAIER STATEMENTS AND POSSIBLE VARNINGS.

C...TORNADOES AND A FEW SVR TSTMS WITH HAIL SFC AND ALF TO 21/2 IN. EXTRM TURBC AND SEC WND GUSTS TO 70 KT. SCTD CBS WITH MAX TOPS TO 560. MEAN WIND VECTOR 26035.

D...TSTMS EXPCD TO DVLP AND INTNSFY IN VRY UNSTBL AMS AS DRY LN IN SW TX PUSHES EWD IN RESPONSE TO UPPER SYS IN SW U. S.

.. HALES ..

NNNN

May 55 18 35.42

ZCZC WWUS RWRB 251830 †MKC

Commenced to

LLAND NOW THE THE PROPERTY OF THE PROPERTY OF THE PROPERTY AND MUNICIPAL TO A CONTRACT OF THE PROPERTY OF THE

TORNADO WATCH BLTN NR 174 WIBIS
VALID CURRENT-260000Z
AXIS SONW ACT-GLS...SO EITHER SIDE
REPLACES WW 172

SELS 1831Z RK

NUMBER 172 ISSUED AT TO 49 AM COT. WATCH NUMBER 172 IS NO LONGER IN EFFECT.

C...TORNADOES AND A FEW SVR TSTMS WITH HAIL SFC AND ALF TO 21/2 IN. EXTRM TURBC AND SFC WND GUSTS TO 70 KT. SCTD CBS WITH MAX TOPS TO 550. MEAN WIND VECTOR 30030.

D...STG TSTMS ASSOC WITH MESO LO NW OF ACT EXPCD TO CONT MOVE SEWD AND INCRS IN INTNSTY AS AFTN HEATG AND LO LVL CNVRGC ALG SFC BNDRY INCRS.

.. HALES ..

11A WWUS RWRD 252205 THOUSAND THE PROPERTY OF THE P

77777

TORNADO WATCH BULLETIN NR 175 WIBIS VALID 252230-0603307

AXIS CVS-CDS... 70 EITHER SIDE

THIS ARES

COR

THIS AREA DOES NOT INCLUDE PORTIONS OF MISSOURIO KANSASO NEBRASKAD SLE COR SIG

SELS

C...TORNADOES AND A FEW SVR TSTMS WITH HAIL SFC AND ALF TO 21/2 IN. EXTRM TURBC AND SFC WND GUSTS TO 65 KT. SCTD CBS WITH MAX TOPS TO 550. MEAN WIND VECTOR 26030.

D...TSTMS DVLPG E NM EXPCTD TO MOV EWD ALNG CDFNT THRU WW.

E...OTR TSTMS... ADDITIONL WW WILL BE REQUIRED ACRS N CHTRL TX.

..OSTBY..

NNNN

NNNNQ IA IA ZCZ C WWUS RWRD 252217 T KCYM 7

MAY 25 5 22 PM "76

TORNADO WATCH BULLETIN NR 176 WIBIS VALID 252230-260330Z AXIS 45 NW BWB- 50 SSW TYR...70 EITHER SIDE REPLACES WW 174

THIS AREA DOES NOT INCLUDE PORTIONS OF MISSOURIO KANSASO NEBRASKAO SELS

TORNADO WATCH NUMBER 110
NATIONAL WEATHER SERVICE KANSAS CITY MO
5 25 PM CDT TUE MAY 25 1976

A...THE NATIONAL SEVERE STORMS FORECAST CENTER SAYS THERE IS A POSSIBILITY OF TORNADOES AND SEVERE THUNDERSTORMS WITH LARGE HAIL AND DAMAGING WINDS FOR

A LARGE PORTION OF NORTH CENTRAL TEXAS

FROM 5 30 PM CDT UNTIL 10 30 PM CDT THIS TUESDAY EVENING

THE WATCH AREA IS ALONG AND 70 STATUTE MILES EITHER SIDE OF A LINE FROM 45 MILES NORTHWEST OF BROWNWOOD TEXAS TO 60 MILES SOUTH SOUTHWEST OF TYLER TEXAS.

REMEMBER..A TORNADO WATCH MEANS CONDITIONS ARE FAVORABLE FOR TORNADOES AND SEVERE THUNDERSTORMS IN AND CLOSE TO THE WATCH AREA...PERSONS IN THESE AREAS SHOULD BE ON THE LOOK OUT FOR THREATENING WEATHER CONDITIONS AND LISTEN FOR LATER STATEMENTS AND POSSIBLE WARNINGS.

B...OTHER WATCH INFORMATION ...

THIS TORNADO WATCH REPLACES TORNADO WATCH NUMBER 174 ISSUED AT 1 34 PM CDT. WATCH NUMBER 174 WILL NOT BE IN EFFECT AFTER 5 30 PM CDT.

C...TORNADOES AND A FEW SVR TSTMS WITH HAIL SFC AND ALF TO 2 IN. EXTRM TURBC AND SFC WND GUSTS TO 65 KT. SCTD CBS WITH MAX TOPS TO 550. MEAN WIND VECTOR 29030.

D... MESO LO VCNTY ABI MVG EWD ALNG THERMAL BNDRY.

NNNNLLLLLA ZCZC WWUS RWRB 2 60 13 0 + KCYM7

ZZZZZ

TORNADO WATCH BULLETIN NR 177 WIBIS VAL ID 260200-260700 Z AXIS 25 SSW JCT-6R7 ... 70 EITHER SIDE SELS

A 44 PR PART COLL MR . GO . 1 The ...

AND THE RESERVE OF THE STATE OF

MAY 26 01 33 75

NNNN

LOOK OUT FOR THREATENING WEATHER CONDITIONS AND LICE. FOR LATER STATEMENTS AND POSSIBLE WARNINGS.

C ... TORNADOES AND A FEW SVR TSTMS WITH HAIL SFC AND ALF TO 2 IN. EXTRM TURBC AND SFC WND GUSTS TO 65 KT. SCTD CBS WITH MAX TOPS TO 530. MEAN WIND VECTOR 28030.

CONSTRUCTO TO TO DESCRIPTION OF THE THE THE PROPERTY LINES WITH THE PROPERTY OF THE PROPERTY O

FIRST A STREET THE FIRST RESTOR AND A STREET OF THE PARTY OF THE PARTY

LARM REGION & RELEASE AND THE STREET OF THE

THE WINDS AND TO SEE TO SECTION OF ANY CONTRACTOR AND ASSESSED TO SEE

D...ACTV LN OF TSTMS ALNG GRK JCT DRT LN MVG EWD.

..OSTBY ..

NNNN

ZCZC WWUS RWRB 260319 + KCYM7

May 26 11 7 23 75

ZZZZZ

TORNADO WATCH BULLETIN NR 178 WIBIS VALID 26033 0-2609 00 Z

AXIS ACT- 10 S L FK... 60 EITHER SIDE REPLACES WW 176 SELS

NNNN

THIS TORNADO WATCH REPLACES TORNADO WATCH NUMBER 176 ISSUED AT 5 25 PM CDT. WATCH NUMBER WILL NOT BE IN EFFECT AFTER 10 30 PM.

C...TORNADOES AND A FEW SVR TSTMS WITH HAIL SFC AND ALF TO 2 IN. EXTRM TURBC AND SFC WND GUSTS TO 65 KT. SCTD CBS WITH MAX TOPS TO 500. MEAN WIND VECTOR 29030.

D...LN TSTMS EXPCD TO RMN ACTIVE AS IT MOVES EWD AT 20 KT.

E...OTR TSTMS ADDITIONAL WBIS ACRS PTNS SW AND S CNTRL OK AND NW AND N CNTRL TX.

..OSTBY ..

ZCZC WUS RWRB 268635 + MKC

ZZZZZ

TOR NADO WATCH BULLETIN NR 179 WIBIS

VALID. .. CURRENT-2613 00 Z

TAIL AND DESIGN OF A TRIPLE TO

AXIS .. 30 WNW LOI-50 SE CLL .. . 78 EITHER SIDE

n a tak ang kabana ng mang tak di **Palang ng Kab**ang

CONTROL TABLET AND THE PARTY OF THE

REPLACES WW 177

WEST WURLINGEST OF LAREDO TEXAS TO 50 MILES SOUTHEAST OF COLLEGE STATION TEXAS.

REMEMBER. . A TORNADO WATCH MEANS TORNADOES AND SEVERE THUNDERSTORMS ARE ARE LIKELY WITHIN THE WATCH AREA.. PERSONS IN THESE AREAS SHOULD BE ON THE LOOKOUT FOR THREATENING WEATHER CONDITIONS AND LISTEN FOR LATER STATEMENTS AND POSSIBLE WARNINGS.

B ... OTHER WATCH INFORMATION ..

THIS TORNADO WATCH REPLACES TORNADO WATCH NUMBER 177 ISSUED AT 8 41 PM TUESDAY EVENING. WATCH NUMBER 177 IS NO LONGER IN EFFECT.

CG .. TORNADOES AND A FEW SYR TSTMS WITH HAIL SFC AND ALF TO 2 IN. EXTRM TURBC AND SFC WND GUSTS TO 65 KT. SCTD CBS WITH MAX TOPS TO 600. MEAN WIND VECTOR 28050.

D. . TSTMS INTNSFYG AND MOVE ESE UNDER DIFFLUENT ZONE ALF.

E...OTR TSTMS...CONT WW 178.

. . . MAGOR. . .

0643 DW

707C VBC967 WWUS9 KMKC 261757 MKC WW 261757

MAY 26 18 02 75

77777

MKC 261757

BULLETIN - IMMEDIATE BROADCAST REQUESTED TORNADO WATCH NUMBER 180 NATIONAL WEATHER SERVICE KANSAS CITY MO 12 57 PM CDT WED MAY 26 1976

A...THE NATIONAL SEVERE STORMS FORECAST CENTER SAYS THERE IS A BSSIBILITY OF TORNADOES AND SEVERE THUNDERSTORMS WITH LARGE HAIL AND DAMAGING WINDS FOR

PORTIONS OF NORTH CENTRAL AND NORTHEAST TEXAS PORTIONS OF SOUTH CENTRAL AND SOUTHEAST OKLAHOMA A SMALL PORTION OF SOUTHWEST ARKANSAS

FROM 2 PM UNTIL 8 PM THIS WEDNESDAY AFTERNOON AND EVENING.

THE WATCH AREA IS ALONG AND 60 STATUTE MILES EITHER SIDE OF A LINE FROM 50 MILES SOUTHSOUTHWEST OF ARDMORE OK TO 50 MILES NORTHEAST OF LONGVIEW TX..

REMEMBER..A TORNADO WATCH MEANS CONDITIONS ARE FAVORABLE FOR TORNADOES AND SEVERE THUNDERSTORMS IN AND CLOSE TO THE WATCH AREA...PERSONS IN THESE AREAS SHOULD BE ON THE LOOKOUT FOR THREATENING WEATHER CONDITIONS AND LISTEN FOR LATER STATEMENTS AND POSSIBLE WARNINGS.

C...TORNADOES AND A FEW SVR TSTMS WITH HAIL SFC AND ALF TO 2 IN. EXTRM TURBC AND SFC WND GUSTS TO 70 KT. SCTD CBS WITH MAX TOPS TO 500. MEAN WIND VECTOR 24045.

D...VORT MAX SW OK ON SATL PHOTO MVG EWD INTO GD MSTR AND INSTABILITY AHD OF CD FNT E OF SPS TO ABI. ALSO GD CNVRGNC FNTL BNDRY ALG RED RVR.

ZC ZC WWUS RWRC 261751 †MK C



72777

TORNADO WATCH BLTN NR 180 WIBIS
VALID 261900-270100Z
AXIS 50SSW ADM-50NE GGG...60 EITHER SIDE

SELS 17527 RK

NNNN.

NNNN

May 26 19 11 11 75

AND THE PERSON OF STREET BETWEEN FORECAST CERTIFIED SAYS THERE IS A DESCRIPTION OF SEVERE TREASURE TORNS WITH LARGE FROM WWUS RWRB 261941

TO A STATE OF THE STATE OF THE

ZZZZZ SVR TSTM WATCH BLTN NR 181 WIBIS AXIS 80NNE ACT-50ESE AUS...70 EITHER SIDE SELS 1941Z RK REMINISTER THE ATTEMPTS AND REAL AND TOWNS AND A STATE OF THE PARTY OF THE PARTY AND A STATE OF

SECH SUR ISTHE WITH HAM SEC AND REPORT OF THE EXTRESPONDEN AND SEC WND GUSTS IU 65 KI. A FER COS HITTI WIMA TOTO TO THE

D... STG TSTMS EXPCD TO DVL P ALG FNT AST ZCZC WBC557 FXUS4 KWBC 26----5

RPTG...

19512

ZCZC WWUS RWRB 262342 + KCYM7

ZZZZZZ

MAY 28 8 47 PM "76

TORNADO WATCH BULLETIN NR 182 WIBIS
VALID 270000-270000Z
AXIS 30 N TXK-60 SE AUS...70 EITHER SIDE REPLACES WWW S 180 AND 181
SELS

SERLY I HUKSUAT MUKNING .

THE WATCH AREA IS ALONG AND 70 STATUTE MILES EITHER SIDE OF A LINE FROM 30 STATUTE MILES NORTH OF TEXARKANA ARKANSAS TO 60 STATUTE MILES SOUTHEAST OF AUSTIN TEXAS.

REMEMBER.. A TORNADO WATCH MEANS CONDITIONS ARE FAVORABLE FOR TORNADOES AND SEVERE THUNDERSTORMS IN AND CLOSE TO THE WATCH AREA...PERSONS IN THESE AREAS SHOULD BE ON THE LOOKOUT FOR THREATENING WEATHER CONDITIONS AND LISTEN FOR LATER STATEMENTS AND POSSIBLE WARNINGS.

B... OTHER WATCH INFORMATION ..

THIS TORNADO WATCH REPLACES TORNADO WATCH NUMBER 180 I SUED AT 12 57 PM CDT AND SEVERE THUNDERSTORM WATCH NUMBER 181 ISSUED AT 2 45 PM CDT. WATCH NUMBERS 180 AND 181 WILL NOT BE IN EFFECT AFTER 7.00 PM CDT.

C...TORNADOES AND A FEW SVR TSTMS WITH HAIL SFC AND ALF TO 13/4 IN. EXTRM TURBC AND SFC WND GUSTS TO 65 KT. SCTD CBS WITH MAX TOPS TO 550. MEAN WIND VECTOR 24025.

D...LN TSTMS 30 E MLC PRX ACT AUS LN MOVG EWD 15 TO 20 KT EXPCD TO CONT STG NXT 4 TO 5 HRS.

NNNN WWIIS RWRC 270515 +MKC

SVR TSTM WATCH BULLETIN NR 183 WIBIS 77777

VALID 270600-271000Z AXIS 20 SE GVS-50 SE LFK ... 50 EITHER SIDE

REPLACES WW 182

END SENT US17Z IM

NNNN

-... THURSDAY MORNING.

-- ALUNG AND 50 STATUTE MILES EITHER SIDE OF A LI ... OM 50 STATUTE MILES SOUTHEAST OF LUFKIN TEXAS TO 20 MILES SOUTHEAST OF GREENVILLE MISSISSIPI.

REMEMBER. . A SEVERE THUNDERSTORM WATCH MEANS CONDITIONS ARE FAVORABLE FOR SEVERE THUNDERSTORMS IN AND CLOSE TO THE WATCH AREA... PERSONS IN THESE AREAS SHOULD BE ON THE LOOKOUT FOR THREATENING WEATHER CONDITIONS AND LISTEN FOR LATER STATEMENTS AND POSSIBLE WARNINGS.

B. . . OTHER WATCH INFORMATION .

Tornado THIS SEVERE THUNDERSTORM WATCH REPLACES SEVERE THUNDERSTORM WATCH NUMBER 182 ISSUED AT 6.55 PM CDT. WATCH NUMBER 182 WILL NOT BE IN EFFECT AFTER 1.00 AM CDT.

C .. A FEW SUR TSTMS WITH HAIL SFC AND ALF TO 13/4 IN. EXTRM TURBO AND SFC WND GUSTS TO 60 KT. A FEW CBS WITH MAX TOPS TO 520. MEAN WIND VECTOR 25 025.

D. . . LN TSTMS ACRS SRN AR WRN LA EXCPD TO RMN STG NXT 2 TO 3 HR S.

7C7C WWUS RWRC 270948

77777

SVR TSTM WATCH BULLETIN NR 184 WIBIS

VALID 271000-2716007.

AXIS 50 S ESF-MEI ... 70 EITHER SIDE

REPLACES WW 183

NNNN

7C7C WBC

THE WATCH AREA IS ALONG AND 70 STATUTE MILES EITHER SIDE OF A LINF FROM 50 STATUTE MILES SOUTH OF ALEXANDRIA LOUISIANA TO MERIDIAN MISSISSIPPI.

REMEMBER..A SEVERE THUNDERSTORM WATCH MEANS CONDITIONS ARE FAVORABLE FOR SEVERE THUNDERSTORMS IN AND CLOSE TO THE WATCH AREA..PERSONS IN THESE AREAS SHOULD BE ON THE LOOKOUT FOR THREATENING WEATHER CONDITIONS AND LISTEN FOR LATER STATEMENTS AND POSSIBLE WARNINGS.

B...OTHER WATCH INFORMATION ..

THIS SEVERE THUNDERSTORM WATCH REPLACES SEVERE THUNDERSTORM WATCH NUMBER 183 ISSUED AT 12.17 AM CDT. WATCH NUMBER 183 WILL NOT BE IN EFFECT AFTER 5.00 AM CDT.

C...A FEW SVR TSTMS WITH HAIL SFC AND ALF TO 13/4 IN. EXTRM TURBOUND SFC WND GUSTS TO 60 KT. A FEW CBS WITH MAX TOPS TO 520.

MEAN WIND VECTOR 25025.

D...TSTM ACTVTY CONTS MDT TO STG IN LN FM WCNTRL MS TO CNTLR LA WHILE INDCTNS OF INCRSG CNVGC OCCUR INTO WARM FRONTAL BNDY INVOF SCNTRL MS.

ZCZ C WWUS RWRB 271523

ALL

22222

MM 27 19 25 975

TORNADO WATCH BLTN NR 185 WIBIS VALID 271600-272200Z AXIS LFT-50NE MOB...70 EITHER SIDE REPLACES WW 184

SELS 1524Z RK

NNN 42 CT THE PART OF THE PROPERTY THE STATE OF THE PARTY OF THE PARTY

LINE FROM LAFAYETTE LOUISIANA TO 50 STATUTE MILES EITHER SIDE OF A MOBILE ALABAMA.

REMEMBER.. A TORNADO WATCH MEANS CONDITIONS ARE FAVORABLE FOR RNADOES AND SEVERE THUNDERSTORMS IN AND CLOSE TO THE WATCH AREA...PERSONS IN THESE AREAS SHOULD BE ON THE LOOKOUT FOR THREATENING WEATHER CONDITIONS AND LISTEN FOR LATER STATEMENTS AND POSSIBLE WARNINGS.

B... OTHER WATCH INFORMATION ..

THIS TORNADO WATCH REPLACES SEVERE THUNDERSTORM WATCH NUMBER 184 ISSUED AT 5 AM OT. WATCH NUMBER 184 WILL NOT BE IN EFFECT AFTER 11 AM CDT.

C...TORNADOES AND A FEW SVR TSTMS WITH HAIL SFC AND ALF TO 3 IN. EXTRM TURBC AND SFC WND GUSTS TO 70 KT. SCTD CBS WITH MAX TOPS TO 560. MEAN WIND VECTOR 23035.

D...STG TSTMS EXPCD TO CONT DVLPG IN UNSTBL AMS ALG SFC BNDRY FM SW LA ACRS SRN MS IN RESPONSE TO UPPER VORT MAX NR TXK MOVG EWD AT 10 TO 15 KT.

.. WILSON ..

NNNN11 ZCZC WWUS RWRC 272100 TKCYM 7

ZZZZZ

TORNADO WATCH BULLETIN NR 186 WIBIS VALID CURRENT-280200Z AXIS 30 W MCB-30 N CEW...70 EITHER SIDE SELS

A PORTION OF SOUTHEAST LOUISIANA A PORTION OF SOUTHERN AND CENTRAL ALABAMA AND EXTREME NORTHWEST FLORIDA

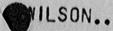
...GALWAY ...

NNN

THIS TORNADO WATCH REPLACES TORNADO WATCH NUMBER 185 ISSUED AT 10 27 AM CDT. WATCH NUMBER 185 IS NO LONGER IN EFFECT.

C...TORNADOES AND A FEW SVR TSTMS WITH HAIL SFC AND ALF TO 3 IN. EXTRM TURBC AND SFC WND GUSTS TO 70 KT. SCTD CBS WITH MAX TOPS TO 550. MEAN WIND VECTOR 23030.

D...STG TSTMS EXPCD TO CONT IN UNSTBL AMS ALG SEC BNDRY IN AREA OF FVRBL PRESS FALLS.



ZC ZC WWUS RWRB 281736 †MK C

HA

77777

TORNADO WATCH BLTN NR 187 WIBIS VALID 281830-290000Z AXIS 30E TLH-40NE RMG...70 EITHER SIDE

SELS 1 7372 RK

WATCH AREA... PERSONS IN THESE AREAS SHOULD BE ON THE LOOK OUT FOR THREATENING WEATHER CONDITIONS AND LISTEN FOR LATER STATEMENTS AND POSSIBLE WARNINGS.

C...TORNADOES AND A FEW SVR TSTMS WITH HAIL SEC AND ALF TO 1 1/2 IN. EXTRM TURBO AND SEC WND GUSTS TO 65 KT. SCTD CBS WITH MAX TOPS TO 550. MEAN WIND VECTOR 21030.

D...LN TSTMS MOVG EWD ABT 15 KT FM ERN ALA EXPCD TO INTSFY WITH AFTN SFC HEATING. LN EXPCD TO MOV UNDER FAVORABLE JET PATTERN ALF IN WW.

.. WILSON ..

ZCZC WWUS RWRB 282 04 0 + MKC

LLA

22222

TOR NADO WATCH BLTN NR 188 WIB IS VALID CURRENT- 29 01 00 Z AXIS CHS- SPA... 70 EITHER SIDE

SELS 204 0Z RK

POSSIBILITY OF TORNADOES AND SEVERE THUNDERSTORMS WITH LARGE HAIL AND DAMAGING WINDS FOR

... A SMALL PORTION OF WESTERN NORTH CAROLINA...

FROM NOW UNTIL 9 PM EDT THIS FRIDAY EVENING.

THE WATCH AREA IS ALONG AND 70 STATUTE MILES EITHER SIDE OF A LINE FROM CHARLESTON SOUTH CAROLINA TO SPART ANBURG SOUTH CAROLINA.

REMEMBER.. A TORNADO WATCH MEANS CONDITIONS ARE FAVORABLE FOR TORNADOES AND SEVERE THUNDERSTORMS IN AND CLOSE TO THE WATCH ARE A...PERSONS IN THESE AREAS SHOULD BE ON THE LOOKOUT FOR THREATENING WEATHER CONDITIONS AND LISTEN FOR LATER STATEMENTS AND POSSIBLE WARNINGS.

C ... TORNADOES AND A FEW SVR TSTMS WITH H

IN. EXTRM TURBO AND SEC WND GUSTS TO 65 KT. SCTD CBS WITH MAX TOPS TO 450. MEAN WIND VECTOR 21030.

D... SVR TSTM ACTIVTY TO CONT ALG AND N OF WRM FNTL BOR Y UNDER YORABLE JET PATTERN ALF IN AREA OF PRES FALLS.

.. WILSON ..

no Preliminary 2000 With this MKC WW RL

SEVERE THUNDERSTORM WATCH NUMBER 189
NATIONAL WEATHER SERVICE KANSAS CITY MO
5 15 PM CDT FRI MAY 28 1976

A... THE NATIONAL SEVERE STORMS FORECAST CENTER SAYS THERE IS A POSSIBILITY OF SEVERE THUNDERSTORMS WITH LARGE HAIL AND DAMAGING WINDS FOR

... A SMALL PORTION OF SOUTHEAST MINNESOTA...
... A SMALL PORTION OF SOUTHWEST WISCONSIN...

... AND PORTIONS OF CENTRAL AND EASTERN IOWA ...

FROM NOW UNTIL 10 PM CDT THIS FRIDAY EVENING.

THE WATCH AREA IS ALONG AND 70 STATUTE MILES EITHER SIDE OF A LINE FROM 40 MILES WEST OF OTTUMWA TOWA TO LA POSSE WISCONSIN.

REMEMBER.. A SEVERE THUNDERSTORM WATCH MEANS CONDITIONS ARE FAVORABLE FOR SEVERE THUNDERSTORMS IN AND CLOSE TO THE WATCH AREA...PERSONS IN THESE AREAS SHOULD BE ON THE LOOKOUT FOR THREATENING WEATHER CONDITIONS AND LISTEN FOR LATER STATEMENTS AND POSSIBLE WARNINGS.

C... A FEW SVR TSTMS WITH HAIL SFC AND ALF TO 2 IN. EXTRM TURBO AND SFC WND GUSTS TO 65 KT. A FEW CBS WITH MAX TOPS TO 450. MFAN WIND VECTOR 24 025.

D... AREA TSTMS FM RST DSM TO NR 301 EXPCD TO MOV EWD ABT 20 KTS WITH ACTIVTY RMNG STG NXT 4 TO 5 HRS. PSBLTY ACTIVTY BLDG SWD ERY EVE MAY ROR ADDNL WW.

.. GALWAY ..

ZCZC WWUS RWRB 282320 TKCYM7

May 28 23 22 75

ZZZZZ

TOR NADO WATCH BULLETIN NR 190 WIBIS
VALID CURRENT-290300Z
AXIS 25 W AHN-FLO...70 EITHER SIDE REPLACES WW 187 AND 188
SELS

NNNN

ROM NOW UNTIL 11 / W LL.

THE WATCH AREA IS ALONG AND 70 STATUTE MILES EITHER SIDE OF LINE FROM 25 MILES WEST OF ATHENS GEORGIA
TO FLORENCE SOUTH CAROLINA.

REMEMBER..A TORNADO WATCH MEANS CONDITIONS ARE FAVORABLE FOR TORNADOES AND SEVERE THUNDERSTORMS IN AND CLOSE TO THE WATCH AREA...PERSONS IN THESE AREAS SHOULD BE ON THE LOOK OUT FOR THREATENING WEATHER CONDITIONS AND LISTEN FOR LATER STATEMENTS AND POSSIBLE WARNINGS.

B...OTHER WATCH INFORMATION ..

THIS TORNADO WATCH REPLACES TORNADO WATCHES
NUMBER 187 AND 188 ISSUED AT 1 45 PM EDT
AND 4 44 PM EDT RESPECTIVELY. WATCHES NUMBER 187 AND 188
ARE NO LONGER IN EFFECT.

C...TORNADOES AND A FEW SVR TSTMS WITH HAIL SFC AND ALF TO 2 IN. EXTRM TURBC AND SFC WND GUSTS TO 65 KT. SCTD CBS WITH MAX TOPS TO 520. MEAN WIND VECTOR 21030.

D... AREA TSTMS ERN GA RMN STG AND EXPCD TO MOV INTO WRN PTNS OF SC DURG HR.

ZC ZC WWUS RWRB 291828 +MK C May 29 19 31 75

ALL

ZZZZZ

TORNADO WATCH BLTN NR 191 WIBIS VALID 291900-300000Z AXIS 50NNE HKY-30NE ILM...70 EITHER SIDE

SELS 1829Z RK

NNNN

A PORTION OF SOUTH CENTRAL VIRGINIA

FROM 3 00 PM EDT UNTIL 8 00 PM EDT THIS SATURDAY AFTERNOON AND ENING.

THE WATCH AREA IS ALONG AND 70 STATUTE MILES EITHER SIDE OF A LINE FROM 30 MILES NORTHEAST OF WILMINGTON NORTH CAROLINA TO 50 MILES NORTH NORTHEAST OF HICKORY NORTH CAROLINA.

REMEMBER.. A TORNADO WATCH MEANS CONDITIONS ARE FAVORABLE FOR TORNADOES AND SEVERE THUNDERSTORMS IN AND CLOSE TO THE WATCH AREA... PERSONS IN THESE AREAS SHOULD BE ON THE LOOKOUT FOR THREATENING WEATHER CONDITIONS AND LISTEN FOR LATERGST ATEMENTS AND POSSIBLE WARNINGS.

C...TORNADOES AND A FEW SVR TSTMS WITH HAIL SEC AND ALF TO 2 IN. EXTRM TURBO AND SEC WND GUSTS TO 65 KT. SCTD CBS WITH MAX TOPS TO 450. MEAN WIND VECTOR 21025.

D... TSTM ACTIVTY EXPCD TO INCRS IN AREA OF LOW LVL CNUGNC AND UNDER UPPER LVL DIFFLUENCE.

E ... OTR TSTMS ... WW MAY BE ROD SOON FOR PTNS OF KS AND NRN MO.

.. WILSON ..

. MAY 25 19 05.75

ZCZ C WWUS RWRD 291903 MKC

TIA PAR NE SET BAS KAN 25 COTA

ZZZZZ

SVR TSTM WATCH BLTN NR 192 WIBIS
VALID 291930-300100Z
AXIS HUT-40N COU...70 EITHER SIDE

SELS 1903Z RK

FOR LATER STATEMENTS AND POSSIBLE WARMINGS.

C...A FEW SVR TSTMS WITH HAIL SFC AND ALF TO 2 IN. EXTRM TURBC AND SFC WND GUSTS TO 65 KT. A FEW CBS WITH MAX TOPS TO 500. MEAN WIND VECTOR 30030.

D...TSTMS DVLPG IN MOIST UNSTBL AMS AND MOVE SEVD UNDER COLD NWLY FLOW ALF.

E ... OTHER TSTMS ... ADDITIONAL WW MAY BE RQD EWD INTO IL.

.. WILSON ..

May 29 20 5 9 75

ZC ZC WWUS RWRC 292056 +MK C

ALL

ZZZZZ

TORNADO WATCH BLTN NR 193 WIBIS
VALID 292130-300300Z
AXIS 50E CDS-40 ENE DDC...70 EITHER SIDE

SELS 2056Z RK

.. DUDGE UILI KANSAS.

REMEMBER.. A TORNADO WATCH MEANS CONDITIONS ARE FAVORABLE FOR TORNADOES AND SEVERE THUNDERSTORMS IN AND CLOSE TO THE WATCH AREA... PERSONS IN THESE AREAS SHOULD BE ON THE LOOKOUT FOR THREATENING WEATHER CONDITIONS AND LISTEN FOR LATER STATEMENTS AND POSSIBLE WARNINGS.

C...TOR NADOES AND A FEW SVR TSTMS WITH HAIL SFC AND ALF TO 2
IN EXTRM TURBC AND SFC WND GUSTS TO 65 KT. SCTD CBS WITH MAX
TOPS TO 530. MEAN WIND VECTOR 25025.

D. . . TSTMS DVLPG ALG DRY LN AND MOVG ENEWD INTO WRN OK AND SW KS.

. . WILSO N. .

& WKC MMUS RWRC 300243 DZDZ

22222

SAR ISIM WATCH BULLETIN OR 194 WIBIS

VALID. . . 30 85 69-5 60700Z

AXIS. . 20 E LAW-50 NE DDC. . . 70 EITHER SIDE

BELL ACES WW 193

SAZNAX AND PORTIONS OF SOUTHWEST AND DO

EARLY SUND AY MORNING. FROM 10 00 PM CDT UNTIL 2 00 AM CDT THIS SATURDAY EVENING AND

STATUE MILES NORTHEAST OF DODGE CITY KANSAS. LINE FROM 20 STATUTE MILES EAST OF LAWTON OKLAHOMA TO 50 THE WATCH AREA IS ALONG AND 70 STATUTE MILES EITHER SIDE OF A

FOR LATER STATEMENTS AND POSSIBLE WARNINGS. LOOKOUT FOR THREATENING WEATHER CONDITIONS AND LISTEN WATCH AREA. . PERSONS IN THESE AREAS SHOULD BE ON THE FAVORABLE FOR SEVERE THUNDERSTORMS IN AND CLOSE TO THE REMEMBER. A SEVERE THUNDERSTORM WATCH MEANS CONDITIONS ARE

8. .. OTHER WATCH INFORMATION. .

WILL NOT BE IN EFFECT AFTER 10 00 PM CDT. NUMBER 195 ISSUED AZ 4 00 PM CDT. WATCH NUMBER 195 THIS SEVERE THUNDERSTORM WATCH REPLACES TOR NADO WATCH

WE WIND NECTOR 24825. AND SFC WND GUSTS TO 65 KT. A FEW CBS WITH MAX TOPS TO 550. C. . A FEW SUR ISTMS WITH HAIL SFC AND ALF TO 2 IN. EXTRM TURBC

TO 4 HRS MOVE INTO CHTRL PTNS KS AND OK DURG PD. D. . . AREA TSTMS THRU WRN KS AND WRN OK EXPCD TO RMN STG NXT 3

. . G AL WAY. . .

SVR TSTM WATCH BULLETIN UR 195 WIBIS

VALID CURRENT- 30 I2 00 Z

AXIS 20 NW ICT-80 E MKC. . . 50 EITHER SIDE

REPLACES WW 194

NNNN

NNNN

FROM NOW UNTIL 7 AM CDT THIS SUNDAY MORNING.

TO 80 STATUTE MILES EAST OF KANSAS CITY MISSOURI. LINE FROM 20 STATUTE MILES NORTHWEST OF WICHITA KANSAS THE WATCH AREA IS ALONG AND SO STATUTE MILES EITHER SIDE OF A

87° 1'S 2 1 00 VAM

FOR LATER STATEMENTS AND POSSIBLE WARNINGS. LOOKOUT FOR THREATENING WEATHER CONDITIONS AND LISTEN WATCH AREA. . PERSONS IN THESE AREAS SHOULD BE ON THE FAVORABLE FOR SEVERE THUNDERSTORMS IN AND CLOSE TO THE REMEMBER. A SEVERE THUNDERSTORM WATCH MEANS CONDITIONS ARE

B . . OTHER WATCH INFORMATION . .

LONGER IN EFFECT. NUMBER 194 ISSUED AT 9 45 PM CDT. WATCH NUMBER 194 IS NO THIS SEVERE THUNDERSTORM WATCH REPLACES SEVERE THUNDERSTORM WATCH

MEAN WIND VECTOR 25020. C...A FEW SVR TSTMS WITH HAIL SFC AND ALF TO 2 IN. EXTRM TURBC AND SFC WND GUSTS TO 65 KT. A FEW CBS WITH MAX TOPS TO 520.

MOIST VERY UNSTABLE AIRMASS. D. . STG TSTMS EXPCD TO CONT NR FUTL BUDRY NW ICT TO NR MKC WITH

TO SC SC SWRB 301952

22222

TORNADO WATCH BULLETIN NR 196 WIBIS

VALID 3020002 - 3101002

AXIS 20 E LHX - ADG ... TO EITHER SIDE

STES

AGE &

NNNN

THE WATCH AREA IS ALONG AND TO STATUTE MILES EITHER SIDE OF A WYOMING.

FEMENBER. A TORNADO WATCH MEANS CONDITIONS ARE FAVORABLE FOR LOOKOUT FOR THREATENING WEATHER CONDITIONS AND LISTEN REMEMBER. SHOULD BE ON THE REMEMBER.

C...TORNADOES AND A FEW SVR TSTMS WITH HAIL SFC AND ALF TO IN. EXTRM TURBC AND SFC WND GUSTS TO 60 KT. SCTD CBS WITH MAX TOPS TO 480. MEAN WIND VECTOR 27015.

D...TSTMS INTUSFYE IN MOIST UPSLOPE FLOW ALE ERN SLPS COLO

E...OTR TSTMS - AREA IN OK AND N CNTRL TX IS BEING MONITORED

..NOSTIM..

TORNADO WATCH BULLETIN NR 197 WIBIS

VALID 302200Z - 310400Z

AXIS 30 S CDS - TUL ... TO EITHER SIDE

SEFS

SO4 IDA

AND DAMAGING WINDS FOR POSSIBILITY OF TORNADOES AND SEVERE THUNDERSTORMS WITH LARGE HAIL

... A LARGE PORTION OF OKLAHOMA...

FROM 5 PM CDT UNTIL 11 PM CDT THIS SUNDAY AFTERNOON

WOW SALMON CONTROLL OF THE SALMON SAL

THE WATCH AREA IS ALONG AND 70 STATUTE MILES EITHER SIDE OF A TO TULSA OKLAHOMA.

PEMEMBER. A TORNADO WATCH MEANS CONDITIONS ARE FAVORABLE FOR TORNADOES AND SEVERE THUNDERSTORMS IN AND CLOSE TO THE WATCH AREA. PERSONS IN THESE AREAS SHOULD BE ON THE FOR THREATHING WEATHER CONDITIONS AND LISTEN FOR LATER STATEMENTS AND POSSIBLE WARNINGS.

C. TORNADOES AND A FEW SVR TSTMS WITH HAIL SFC AND ALF TO 3 TOPS TO 600. MEAN WIND VECTOR 24025.

D...TSTM ACTUTY EXPCD TO DULP RPDLY UR SFC LO CUTR AND ALGURY LINSTEL AIR.

WRY LUSTEL AIR.

E. OTR TSTMS ... WW MAY BE RORD IN PINS CUTRL TX WITHIN NEXT

SVR TSTM WATCH BULLETIN NR 198 WIBIS

VALID...CURRENT TIME TIL 310500Z

AXIS...28 S CGI-40 SE BAK...50 EITHER SIDE

NNNN

A. THE NATIONAL SEVERE THUNDERSTORMS WITH LANGE ...-

PORTIONS OF SOUTHERN INDIANA
PORTIONS OF SOUTHERN AND WESTERN KENTUCKY
PORTIONS OF SOUTHERN AND WESTERN KENTUCKY
PORTIONS OF SOUTHERN INDIANA
PORTIONS OF SOUTHER

FROM CURRENT TIME UNIL MIDNIGHT THIS SUNDAY EVENING.

THE WATCH AREA IS ALONG AND 60 STATUTE MILES EITHER SIDE OF A STATUTE MILES SOUTH OF CAPE GIRARDEAU MISSOUR! TO A STATUTE MILES SOUTHEAST OF COLUMBUS INDIANA.

REMEMBER. A SEVERE THUNDERSTORM WATCH MEANS CONDITIONS ARE FOUNDERSTORMS IN AND CLOSE TO THE WATCH AREA. PERSONS IN THESE AREAS SHOULD BE ON THE LOOKOUT FOR THREATENING WEATHER CONDITIONS AND LISTEN FOR LAREASTENING SEVERAL WARNINGS.

C.. A FEW SVR ISIMS WITH HAIL SFC AND ALF TO 13/4 IN. EXTRM TURB C AND SFC WND GUSTS TO 65 KI. A FEW CBS WITH MAX TOPS TO 500.

SEWD 15-20 KT. ACTUTY ECPD TO RMN STG NXI A HRS.

. . . GALWAY . . .

1 WKC MMUS RWRC 310259 DZDZ NNNN

22222

TORNADO WATCH BULLETIN NR 199 WIBIS

VAL ID. . . CURRENT TIME 310700 Z

AXIS .. 30 W MW-50 N GGG. .. 70 EITHER SIDE

REPLACES WW 197

ROT ZUNIW DAIDAMAG GNA POSSIBILLIY OF TORNADOES AND SEVERE THUNDERSTURING W A. . THE NATIONAL SEVERE DIVI

PORTIONS OF SOUTH CENTRAL AND SOUTHEAST OKLAHOMA. PORTIONS OF NORTH CENTRAL AND NORTHEAST TEXAS

MONDAY MORNING. FROM NOW UNTIL 2 AM CDT THIS SUNDAY NIGHT AND EARLY

STATUTE MILES NORTH OF LONG VIEW TEXAS. LINE FROM 30 STATUTE MILES WEST OF MINERAL WELLS TEXAS TO 50 THE WATCH AREA IS ALONG AND 70 STATUTE MILES EITHER SIDE OF A

WATCH AREA. . PERSONS IN THESE AREAS SHOULD BE ON THE TORNADO ES AND SEVERE THUNDERSTORMS IN AND CLOSE TO THE REMEMBER. A TORNADO WATCH MEANS CONDITIONS ARE FAVORABLE FOR

FOR LATER STATEMENTS AND POSSIBLE WARNINGS. LOOKOUT FOR THREATENING WEATHER CONDITIONS AND LISTEN

8... OTHER WATCH INFORMATION. .

LONGER IN EFFECT. NUMBER 197 ISSUED AT 3 45 PM CDT. MVICH NOWBER 197 IS NO THIS TORNADO WATCH REPLACES TORNADO WATCH

MEAN WIND VECTOR 27025. .0 65 OT 29 OT IN. EXTRM TURB C AND SFC WND GUSTS TO 70 KT. SCTD CBS WITH MAX C. . TOR NADOES AND A FEW SVR TSTMS WITH HAIL SFC AND ALF TO 23/A

TAT CONNERGENCE UNDER MID LUL JET. D. . STG TSTMS EXPCD TO CONT IN URY UNSTBL AMS IN ZONE OF LOW

T WKC MMNZ BMBC 210202 VCSC VCSC MBC211 WMMMTV

22222

TORNADO WATCH BULLETIN NR 200 WIBIS

VAL ID . . CURRENT TIL Ø800Z

AXIS. . . A Ø SE LBB-3 Ø NE GUY. . . 7 Ø EITHER SIDE

NATIONAL WEATHER SERVICE KANSAS CITY MO

THE NATIONAL SEVERE STORMS FORECAST CENTER HAS CANCELLED TORNADO WATCH UR 200 ISSUED AT 10 15 PM CDT FOR

OKLAHOMA PANHANDLE PORTIONS OF NORTHWEST TEXAS

... HALES.

REMEMBER. A TORNADO WATCH MEANS CONDITIONS ARE FAVORABLE FOR WATCH AREA. PERSONS IN THESE AREAS SHOULD BE ON THE LOOKOUT FOR THREATHING WEATHER CONDITIONS AND LISTEN FOR THREATHING WEATHER CONDITIONS AND LISTEN FOR LARGE MARNINGS.

TOPS TO 550, MEAN WIND VECTOR 25020.

TOPS TO 550, MEAN WIND VECTOR 25020.

INCH IN INIZIA PS II PECHS EXIBETA UNSTBL AMS.
D. . LA TSIMS WRN PIN OK IX PUMDLS MOVG EWD ABI 20 KI EXPCD TO

TCZ C SUBB 211948

25. NG EE S 18 YAM

TORNADO WATCH BULLETIN NR 201 WIBIS

VAL ID 5120502 - 010200Z

AXIS 60 NW ACT - 30 SE SAT ... 70 EITHER SIDE

STES

22222

AGE 461

FROM "3"30 PM CDT UNTIL Y UU PM CUI THIS MUNDAY AFTERNUUN AND

LINE FROM 30 STATUTE MILES SOUTHEAST OF SAN ANTONIO TEXAS
TO 60 MILES NORTHWEST OF WACO TEXAS...

REMEMBER.. A TORNADO WATCH MEANS CONDITIONS ARE FAVORABLE FOR TORNADOES AND SEVERE THUNDERSTORMS IN AND CLOSE TO THE WATCH AREA.. PERSONS IN THESE AREAS SHOULD BE ON THE LOOKOUT FOR THREATENING WEATHER CONDITIONS AND LISTEN FOR LATER STATEMENTS AND POSSIBLE WARNINGS.

C. . TORNADOES AND A FEW SYR TSTMS WITH HAIL SFC AND ALF TO 3 IN. EXTRM TURBC AND SFC WND GUSTS TO 75 KT. SCTD CBS WITH WAX TOPS TO 610. MEAN WIND VECTOR 25020.

D... TSTMS EXPCD TO INCRS RPDLY ALG WK DRY LN IN VRY UNSTBL AMS

"NOSTIM"



22222

TORNADO WATCH BULLETIN NR 202 WIBIS

BY H9 EZ S IE YAM

VALID 512100Z - 010500Z

AXIS 60 SW SPS - 40 E PRX ... 70 EITHER SIDE

STES

AG0 261

PORTIONS OF NORTH CETTRAL AND NORTHEAST TEXAS

FROM 4 00 PM CDT UNTIL 10 00 PM CDT THIS MONDAY AFTERNOON AND EVENING.

THE WATCH AREA IS ALONG AND 70 STATUTE MILES EITHER SIDE OF A MILES SOUTHERS TO BE WICHITA FALLS TEXAS TO BE MILES SOUTHERS TO PARIS TEXAS.

REMEMBER. A TORNADO WATCH MEANS CONDITIONS ARE FAVORABLE FOR TORNADOES AND SEVERE THUNDERSTORMS IN AND CLOSE TO THE WATCH AREA. PERSONS IN THESE AREAS SHOULD BE ON THE LOOKOUT FOR THREATENING WEATHER CONDITIONS AND LISTEN FOR LATER STATEMENTS AND POSSIBLE WARNINGS.

C... TORNADOES AND A FEW SYR TSTMS WITH HAIL SFC AND ALF TO 2 1/2 IN. EXTRM TURBC AND SFC WND GUSTS TO 70 KT. SCTD CBS WITH MAX TOPS TO 550. MEAN WIND VECTOR 26030.

D... ISTMS EXPCD TO DVLP AND INTNSFY IN VERY MOIST UNSTBL AMS ALG CONVERGENCE ZONE OVR TX/OK BORDER.

". WILSON.



LWKC WW US RWRA 3122 06 OZOZ

22222

VALID. .. CURR ENT- 01 04 90 Z TOR NADO WATCH BULLETIN NR 2 03 WIB IS

AXIS .. JBR-30 NW MIE. .. 70 EITHER SIDE

DOXONNNN

AND A LARGE PORTION OF INDIANA PORTIONS OF SOUTHERN AND EASTERN ILLINOIS PORTION OF WESTERN KEWIDOM.

. . MAGOR. .

MUNCIE INDIBNA.

POR LATER STATEMENTS AND POSSIBLE WARNINGS. LOOKOUT FOR THREATENING WEATHER CONDITIONS AND LISTEN WAT CH AREA .. PERSONS IN THESE AREAS SHOULD BE ON THE TORNADOES AND SEVERE THUNDERSTORMS IN AND CLOSE TO THE REMEMBER. A TORNADO WATCH MEANS CONDITIONS ARE FAVORABLE FOR

MEAN WIND VECTOR 25525. .000 OT 24 OT SCID CBS MITH MAX IN. EXTRM TURBC AND SFC WND GUSTS TO 70 KT. C. . TORNADOES AND A FEW SUR TSTMS WITH HAIL SFC AND ALF TO 11/2

. TX @ A ACTUTY EXP CD TO MOV NEWD D. . TSTMS INTSFYG IN MO BOOTHEEL.



4 WKC MMUS RWRC 3 12211 DZDZ

22222

TORNADO WATCH BULLETIN NR 284 WIBIS

VAL ID... CURRENT-010300Z

AXIS .. SIL-30 E 39 J. .. 60 EITHER SIDE

. . MAGOAM . .

THEY MOVE EWD INTO AL

D. . INTNS TSTMS PRSUILY IN MS AND LA EXPCD TO CONT STG AS

2.172 IN EXTRM TURBC AND SFC WND GUSTS TO 70 KT. SCTD CBS C .. TORNADORS AND A FEW SUR TSTMS WITH HAIL SFC AND ALF TO

WITH MAX TOPS TO 550. MEAN WIND VECTOR 25025

FOR LAI EK SIRICHENIS ROS (COSCO ----

222

+ WKC MM NZ B MB C BIBI21

AXIS. . 20 NW LTS- AUS. . . 60 EITHER SIDE Z008010-00 2010 ... 01 JAV TOR NADO WATCH BULLETIN NR 205 WIBIS 22222

REPLACES WW 201 AND WW 202

ZZZZZ

WKC 010238

ATTIONAL WEATUER SERVICE KANSAS CITY NO AS SE SI BULLETIN

TORNADO WATCH NR 205 ISSUED AT 8 41 PM CDT FOR THE NATIONAL SEVERE STORMS FORECAST CENTER HAS CANCELLED

PORTIONS OF SOUTHWEST OKLAHOMA

AND PORTIONS OF NORTHERN AND CENTRAL TEXAS

... AALES...

VTT MMUS RWRB UII623 2222

94. MI 28 11 3 MD

46666

TORNADO WATCH BULLETIN NR 206 WIBIS

VALID 011700 - 0122002

VXIS BAE - 22 NM WEI ... TO EITHER SIDE

STJS

IESSDA

NNNN

FOR LATER STATEMENTS HIM

TOPS TO 550. MEAN WIND VECTOR 23 050. IN EXTRM TURBC AND SFC WND GUSTS TO 65 KT. SCID CBS MILH WYX C. . TOR NADOES AND A FEW SVR TSTMS WITH HAIL SFC AND ALF TO 2

.Jaranu D. . . ME SO LO VCUTY MCB MVG NEWD THRU WW AREA. AMS IS MOIST AND

E. . OTR TSIMS DULPG OUR SE IX MAY ROR WW SOON.

. . V BISO ..

VIT L PEILS BAWA SUWW DZDZ

22222

51.05 81 1 MAP

TORNADO WATCH BULLETIN NR 207 WIBIS

VALID 012000 - 020100Z

AXIS 25 W CEW - 50 N BHM ... 70 EITHER SIDE

S TES

A 08 401

FOR LATER STATEMENTS AND POSSIBLE WARNINGS. LOOKOUT FOR THREATENING WEATHER CONDITIONS AND LISTEN WATCH AREA. . . PENDUND ...

TOPS TO 550. MEAN WIND VECTOR 24025. IN. EXTRM TURBC AND SFC WND GUSTS TO 65 KT. SCTD CBS WITH MAX C. . TORNADOES AND A FEW SVR TSTMS WITH HAIL SFC AND ALF TO 2

EXPOD TO INTSFY FURTHER. D. . . FLOW OF VERY MOIST UNSTAL AIR CONTS INTO SRN AL AND TSTMS

E... OTR TSTMS... CONT WW 206.

.. Y8T80 ..

26266

BEEFFECES MM SOC AND MM SOJ AXIC HEG-SO SE RMG... 70 EITHER SIDE VALID 012200-020400Z TORNADO WATCH BULLETIN NR 208 WIBIS

4 53 PM CDT TUE JUN Ø1 1976

B...OIHER WATCH INFORMATION ..

AND DAMAGING WINDS FOR POSSIBILITY OF TORNADOES AND SEVERE THUNDERSTORMS WITH LARGE HAIL A. . THE NATIONAL SEVERE STORMS FORECAST CENTER SAYS THERE IS A

PORTIONS OF NORTHWEST GEORGIA A LARGE PORTION OF ALABAMA AND SOUTHEAST AND EAST CENTRAL MISSISSIPPI

FROM 5 00 PM CDI UNTIL 11 00 PM CDT THIS TUESDAY EVENING.

HOWE GEORGIA. FINE EROW HATTIESBURG MISSISSIPPI TO 20 MILES SOUTHEAST OF THE WATCH AREA IS ALONG AND 70 STATUTE MILES FITHER SIDE OF A

WATCH AREA. . . PERSONS IN THESE AREAS SHOULD BE ON THE TORNADOES AND SEVERE THUNDERSTORMS IN AND CLOSE TO THE REMEMBER. A TORNADO WATCH MEANS CONDITIONS ARE FAVORABLE FOR

FOR LATER STATEMENTS AND POSSIBLE WARNINGS. FOOK OUT FOR THREATENING WEATHER CONDITIONS AND LISTEN

NOT BE IN EFFECT AFTER 5 00 PM CDT. WATCH 207 ISSUED EARLIER TODAY, WATCH 206 AND WATCH 207 WILL THIS TORNADO WATCH REPLACES TORNADO WATCH 206 AND TORNADO

SCID CBS WITH MAX IN. EXTRM TURBC AND SFC WND GUSTS TO 65 KT. C. . TORNADOES AND A FEW SUR TSTMS WITH HAIL SFC AND ALF TO 2

MEAN WIND VECTOR 24030. .088 OT 2 90T

E. OTR TSTMS ACTUTY IN CAROLINAS IS BEING MONITORED FOR PSBL D. . SMALL SCALE LOW E CNTRL MS EXPCD TO MOVE NEWD AT ABI 25 KT.

THE MY MANUS RWRC 012222 ZCZC MUNNITTA

92.22 22 1 Map

SVR TSTM WATCH BULLETIN NR 209 WIBIS VALID 012230-0204302 AXIS 40 W 02A-ALI...70 EITHER SIDE

S SS PM CDT TUE JUN 1 1976 MATIONAL WEATHER SERVICE KANSAS CITY MO SEVERE THUNDERSTORM WATCH NUMBER 209

AND DAMAGING WINDS FOR AND FRATORMS WITH LARGE HAIL AND DAMAGING WINDS FOR STORMS FOR CENTER SAYS THERE IS A

PORTIONS OF SOUTHWEST AND SOUTH CENTRAL TEXAS

FROM 5 30 PM CDT UNTIL 11 30 PM CDT THIS TUESDAY EVENING.

TINE EROW 40 WILES WEST OF OZONA TEXAS TO ALICE TEXAS.

FOR LATER STATEMENTS AND POSSIBLE WARNINGS.

REMEMBER. A SEVERE THUNDERSTORMS IN AND CLOSE TO THE

REMEMBER. STATEMENTS AND POSSIBLE WARNINGS.

REMEMBER. STATEMENTS AND POSSIBLE WARNINGS.

REMEMBER. STATEMENTS AND POSSIBLE WARNINGS.

WEAN WIND VECTOR 33020.

TURBC

TURBC

TURBC

TO FEW SVR TSTMS WITH HAIL SFC AND ALF TO 2 1/2 IN. EXTRM

D...LU OF TSTMS IN SW TX EXPCD TO INTUSFY AND MOVE SE.

.. MODAM ..

22222

TOR NADO WATCH BULLETIN NR 210 WIBIS

VALID OR 19 00 Z- 05 00 00 Z AMG. . . 70 EITHER SIDE

STEFS

68

"OU THE OF THE WENT OF THE MARNINGS"

TOPS TO 500. MEAN WIND VECTOR 25020. IN. EXTRM TURBC AND SFC WND GUSTS TO 65 KT. SCTD CBS WITH MAX C .. TORNADOES AND A FEW SVR TSTMS WITH HAIL SFC AND ALF TO 2

07

D. . TSTMS DVLPG IN MOIST UNSTBL AMS OVR N FL EXPCD TO INSTFY.

... ALSO E MT WRN ND WRN SD WL BEING MONITORED FOR PSBL WW. E. .OTR TSTMS ... ADDUL WW MAY BE RORD OVR SC AND NC THIS AFT.

.. Y8T20..

Jun 2 19 02°75



ZYC WWUS RWRB 021904 TKCYM7

· 45 / 1 / 1 / 1 / 1

ZZZZZ

Jun 2 19 07 75

TORNADO WATCH BULLETIN NR 211 WIBIS VAL ID 021930-030100Z AXIS 20 W FLO-40 E ECG...70 NORTH/SOUTH SELS

NNNN

EAST OF ELIZABETH CITY NORTH CAROLINA.

REMEMBER..A TORNADO WATCH MEANS CONDITIONS ARE FAVORABLE FOR TORNADOES AND SEVERE THUNDERSTORMS IN AND CLOSE TO THE WATCH AREA...PERSONS IN THESE AREAS SHOULD BE ON THE LOOKOUT FOR THREATENING WEATHER CONDITIONS AND LISTEN FOR LATER STATEMENTS AND POSSIBLE WARNINGS.

C...TORNADOES AND A FEW SVR TSTMS WITH HAIL SFC AND ALF TO 2 IN. EXTRM TURBC AND SFC WND GUSTS TO 65 KT. SCTD CBS WITH MAX TOPS TO 500. MEAN WIND VECTOR 24025.

D... SQLN DVLPG N-S FM GSO TO SSC EXPCD TO MV EWD.

E...OTR TSTMS ...ADDNL WW MAY BE RORD OVR E MT WRN ND WRN SD.

..OSTBY ..

NN NN ZCZC WWUS RWRB 031702 † MKC

ZZZZZ

SVR TSTM WATCH BULLETIN NR 212 WIBIS

VALID. . . 03 18 00 Z- 04 00 00 Z

AXIS .. 30 SE ILM-50 WSW AGS. . . 70 EITHER SIDE

3

MKC 03 1706

BULLETIN
SEVERE THUNDERSTORM WATCH NUMBER 212
NATIONAL WEATHER SERVICE KANSAS CITY MO
1 06 PM EDT THU JUN 3 1976

- POSSIBILITY OF SEVERE THUNDERSTORMS WITH LARGE HAIL
 AND DAMAGING WINDS FOR
 - A SMALL PORTION OF EASTERN GEORGIA A LARGE PORTION OF SOUTH CAROLINA AND A PORTION OF SOUTHEAST NORTH CAROLINA

FROM 2 PM EDT UNTIL 8 PM EDT THIS THURSDAY AFTER NOON AND EVENING.

THE WATCH AREA IS ALONG AND 70 STATUTE MILES EITHER SIDE OF A LINE FROM 50 MILES WEST SOUTHWEST OF AUGUSTA GEORGIA TO 30 MILES SOUTHEAST OF WILMINGTON SOUTH CAROLINA.

REMEMBER.. A SEVERE THUNDERSTORM WATCH MEANS CONDITIONS ARE FAVOR ABLE FOR SEVERE THUNDERSTORMS IN AND CLOSE TO THE WATCH AREA.. PERSONS IN THESE AREAS SHOULD BE ON THE LOOKOUT FOR THREATENING WEATHER CONDITIONS AND LISTEN FOR LATER STATEMENTS AND POSSIBLE WARNINGS.

C... A FEW SVR TSTMS WITH HAIL SFC AND ALF TO 1 1/2 IN. EXTRM TURBC AND SFC WND GUSTS TO 65 KT. A FEW CBS WITH MAX TOPS TO 500. MEAN WIND VECTOR 22020.

D... TSTMS EXP CD TO INTSFY IN WARM UNSTABLE AIRMASS AND ALG

E...OTR TSTMS SUR TSTM WATCH MAY BE REQUIRED DURG THE LATE AFTER NOON FOR PTNS OF WRN ND WRN SD EXTRM ERN MT AND NE WY.

. . DAVID. .

NNNN Z C WWUS RWRD Ø31956 TMKC

22222

Distal

SVR TSTM WATCH BULLETIN NR 213 WIBIS

VALID ... 032200-0404 00Z

AXIS ... 70 NW ISN-BFF ... 70 EITHER SIDE

NNNN

A PORTION OF WESTERN NEBRASKA

FROM 4 PM MDT UNTIL 10 PM MDT THIS THURSDAY AFTERNOON AND EVENING.

THE WATCH AREA IS ALONG AND 70 STATUTE MILES EITHER SIDE OF A INE FROM 70 MILES NORTHWEST OF WILLISTON NORTH DAKOTA TO COTTSBLUFF NEBRASKA.

REMEMBER.. A SEVERE THUNDERSTORM WATCH MEANS CONDITIONS ARE FAVORABLE FOR SEVERE THUNDERSTORMS IN AND CLOSE TO THE WATCH AREA.. PERSONS IN THESE AREAS SHOULD BE ON THE LOOKOUT FOR THREATENING WEATHER CONDITIONS AND LISTEN FOR LATER STATEMENTS AND POSSIBLE WARNINGS.

C...A FEW SVR TSTMS WITH HAIL SFC AND ALF TO 2 IN. EXTRM TURBC AND SFC WND GUSTS TO 65 KT. A FEW CBS WITH MAX TOPS TO 500. MEAN WINBLVECTOR 21025.

D... TSTMS EXPCD TO DVLP AND INTSFY WRN PTN OF WATCH AREA AND MOV EWD.

..DAVID ..

111

Juni 3 22 47.75

ZCZ C WW US RWRD 032245 tM KC

ZZZZZ

SVR TSTM WATCH BULLETIN NR 214 WIBIS

VALID CURRENT-040300Z

AXIS 10 E HVR-50 SW BIL 70 EITHER SIDE

NNNN

TO 50 MILES SOUTHWEST OF BILLINGS MONTANA.

REMEMBER..A SEVERE THUNDERSTORM WATCH MEANS CONDITIONS ARE FAVORABLE FOR SEVERE THUNDERSTORMS IN AND CLOSE TO THE WATCH AREA...PERSONS IN THESE AREAS SHOULD BE ON THE LOOKOUT FOR THREATENING WEATHER CONDITIONS AND LISTEN FOR LATER STATEMENTS AND POSSIBLE WARNINGS.

C...A FEW SVR TSTMS WITH HAIL SFC AND ALF TO 2 IN. EXTRM TURBC AND SFC WND GUSTS TO 70 KT. A FEW CBS WITH MAX TOPS TO 500. MEAN WIND VECTOR 20030.

D...WK SHRTWV IN JETSTRM MVG FM SSW INTO SW MT AT ABT 20K PLUS LO LVL CNVGG WNDS FM SE ARE PRODUCING TSTMS WITHIN AN INCRSGLY UNSTABLE AIR MASS...LN TSTMS MOVG FM W INTO WRN PTN OF WATCH AREA EXPCD TO CONT MVG EWD ABT 15K WITH CELLS MOVG NWD 25K.

7070 WWUS RWRE 040226 1MKC Jun 4 02 28 75

77777

SVR TSTM WATCH BULLETIN NR 215 WIBIS

VALID 040300-0407007

AXIS 70 W 480-70 NE GGW ... 70 EITHER SIDE

REPLACES WW 213 AND 214

NNN SEE THUNDERSTORN WATER AGES IN 215

A...THE NATIONAL SEVERE STORMS FORECAST CENTER SAYS THERE IS A POSSIBILITY OF SEVERE THUNDERSTORMS WITH LARGE HAIL AND DAMAGING WINDS FOR

A PORTION OF CENTRAL MONTANA A GREATER PORTION OF EASTERN MONTANA

FROM 9 PM MDT UNTIL 1 AM MDT THIS THURSDAY EVENING.

THE WATCH AREA IS ALONG AND 70 STATUTE MILES EITHER SIDE OF A LINE FROM 70 STATUTE MILES WEST OF BROADUS MONTANA TO 70 STATUTE MILES NORTHEAST OF GLASGOW MONTANA.

REMEMBER..A SEVERE THUNDERSTORM WATCH MEANS CONDITIONS ARE FAVORABLE FOR SEVERE THUNDERSTORMS IN AND CLOSE TO THE WATCH AREA...PERSONS IN THESE AREAS SHOULD BE ON THE LOOKOUT FOR THREATENING WEATHER CONDITIONS AND LISTEN FOR LATER STATEMENTS AND POSSIBLE WARNINGS.

B... OTHER WATCH INFORMATION ..

THIS SEVERE THUNDERSTORM WATCH REPLACES SEVERE THUNDERSTORM WATCH NUMBERS 213 AND 214 ISSUED EARLIER TODAY. WATCH NUMBERS 213 AND 214 WILL NOT BE IN EFFECT AFTER 9 PM MDT.

C...A FEW SVR TSTMS WITH HAIL SFC AND ALF TO 2 IN. EXTRM TURBC AND SFC WND GUSTS TO 60 KT. A FEW CBS WITH MAX TOPS TO 500. MEAN WIND VECTOR 20030.

D... SQLN FCST TO CONT EWD ACRS AREA 20 TO 25 KT.

JUN 4 21 52 75

ZCZC WWUS RWRE 042149 TMKC

ZZZZZ

SVR TSTM WATCH BULLETIN NR 216 WIBIS

VAL ID 042200-050200Z

AXIS 50 SE 4BQ-10 NE MOT ... 70 EITHER SIDE

NNNN

FAVORABLE FOR SEVERE THUNDERSTORMS IN AND CLOSE TO THE WATCH AREA...PERSONS IN THESE AREAS SHOULD BE ON THE LOOKOUT FOR THREATENING WEATHER CONDITIONS AND LISTEN FOR LATER STATEMENTS AND POSSIBLE WARNINGS.

C...A FEW SVR TSTMS WITH HAIL SFC AND ALF TO 2 1/2 IN. EXTRM TURBC AND SFC WND GUSTS TO 70 KT. A FEW CBS WITH MAX TOPS TO 520. MEAN WIND VECTOR 20030.

D...TSTM ACTVTY DVLPG RPDLY ALG CONVG ZONE THRU WW.

7 C7 C WWUS RWRD 042217 **TMKC**

Jun 4 22 19:75

ZZZZZ

TORNADO WATCH BULLET IN NR 217 WIBIS VALID CURRENT -050400Z

AXIS 50 SSW SNQ-30 NNE 4MC ... 70 EITHER SIDE

SNY

NNN

... MOST OF EASTERN WYOMING ...

... NORTHEASTERN COLOR ADO ...

... MOST OF THE NEBRASKA PANHANDLE ..

... AND A MAJOR PORTION OF SOUTHWESTERN SOUTH DAKOTA ...

FROM NOW UNTIL 10 PM MOT THIS FRIDAY AFTERNOON AND EVENING.

THE WATCH AREA IS ALONG AND 70 STATUTE MILES EITHER SIDE OF A LINE FROM 50 MILES SOUTH SOUTHWEST OF SIDNEY NEBRASKA TO 30 MILES NORTH NORTHEAST OF MOORCROFT WYOMING.

REMEMBER .. A TORNADO WATCH MEANS CONDITIONS ARE FAVOR ABLE FOR ORNADOES AND SEVERE THUNDERSTORMS IN AND CLOSE TO THE WATCH AREA ... PERSONS IN THESE AREAS SHOULD BE ON THE LOOKOUT FOR THREATENING WEATHER CONDITIONS AND LISTEN FOR LATER STATEMENTS AND POSSIBLE WARNINGS.

C...TORNADOES AND A FEW SVR TSTMS WITH HAIL SEC AND ALF TO 2 1/2 IN. EXTRM TURBC AND SEC WND GUSTS TO 70 KT. SCTD CBS WITH MAX TOPS TO 500. MEAN WIND VECTOR 20025.

D... SHRTWV IN JET STREAM MOVG NEWD THRU WY WHILE GRONT LYL WINDS MOVE NAMED INTO WW AREA.

JAN 1 17 00 :75 Jun 2 17 00 175

ZCZC WWUS RWRD 050157 **†MKC**

77777

TORNADO WATCH BULLETIN NR 218 WIBIS

VALID CURRENT-0507007

TAH28/81

AXIS 40 NNE MOT-40 S DPR 70 EITHER SIDE

A...THE NATIONAL SEVERE STORMS FORECAST CENTER SAYS THERE IS A POSSIBILITY OF TORNADOES AND SEVERE THUNDERSTORMS WITH LARGE HAIL

... MOST OF CENTRAL NORTH DAKOTA ...

... A PORTION OF WESTERN NORTH DAKOTA ... A PORTION OF NORTH CENTRAL SOUTH DAKOTA ...

FROM NOW UNTIL 2 AM CDT THIS FRIDAY NIGHT.

THE WATCH AREA IS ALONG AND 70 STATUTE MILES EITHER SIDE OF A LINE FROM 40 MILES NORTH NORTHEAST OF MINOT NORTH DAKOTA TO 40 MILES SOUTH OF DUPREE SOUTH DAKOTA.

REMEMBER .. A TORNADO WATCH MEANS CONDITIONS ARE FAVORABLE FOR TORNADOES AND SEVERE THUNDERSTORMS IN AND CLOSE TO THE WATCH AREA...PERSONS IN THESE AREAS SHOULD BE ON THE LOOKOUT FOR THREATENING WEATHER CONDITIONS AND LISTEN FOR LATER STATEMENTS AND POSSIBLE WARNINGS.

C...TORNADOES AND A FEW SVR ISTMS WITH HAIL SFC AND ALF TO TWO IN. EXTRM TURBC AND SFC WND GUSTS TO 60 KT. SCTD CBS WITH MAX TOPS TO 510. MEAN WIND VECTOR 20025.

D... SOLN CRNTLY EXTNDG FM 50 E ISN SSWVD IS EXPCD TO MOV EWD AT TO 15 TO 20 K INCRSG CNVGC AGAINST FRONTAL BNDY INVOF MOT ISN AREA.

JUN 5 23 04.75

ZCZC WWUS RWRD 052302 +MKC

ZZZZZ

SVR TSTM WATCH BULLETIN NR 219 WIBIS

VALID 052330Z-060500Z

AXIS 35 NW MOT-45 SSW 9D2....70 EITHER SIDE

NNNN

FOR LATER STATEMENTS AND POSSIBLE WARNING.

C...A FEW SVR TSTMS WITH HAIL SFC AND ALF TO 2 IN. EXTRM TURBC AND SFC WND GUSTS TO 65 KT. A FEW CBS WITH MAX TOPS TO 520. MEAN WIND VECTOR 21025.

D...TSTM ACTVTY DVLPG RPDLY ALG FNTL BDRY AND NR INTERSECTION OF FNT AND OLD ACTVTY BDRY.

.. HALES ...

NNNN ZCZC WWUS RWRE 061920 HMKC

ZZZZZ

SVR TSTM VATCH BULLETIN NR 220 VIBIS

VALID...062100-070300Z

AXIS ... CPR-DIK ... 70 EITHER SIDE

NNNN

A...THE NATIONAL SEVERE STORMS FORECAST CENTER SAYS THERE IS A POSSIBILITY OF SEVERE THUNDERSTORMS WITH LARGE HAIL AND DAMAGING WINDS FOR

... SOUTHEAST MONTANA

... A LARGE PORTION OF EASTERN WYOMING

... NORTHWESTERN SOUTA DAKOTA AND

... A PORTION OF SOUTHVESTERN NORTH DAKOTA

FROM 3 PM MDT UNTIL 9 PM MDT THIS SUNDAY AFTERNOON AND EVENING.

THE VATCH AREA IS ALONG AND 70 STATUTE MILES EITHER SIDE OF A LINE FROM CASPER WYOMING TO DICKINSON NORTH DAKOTA.

REMEMBER..A SEVERE THUNDERSTORM WATCH NEARS CONDITIONS ARE FAVORABLE FOR SEVERE THUNDERSTORMS IN AND CLOSE TO THE WATCH AREA...PERSONS IN THESE AREAS SHOULD BE ON THE LOOKOUT FOR THREATENING WEATHER CONDITIONS AND LISTEN FOR LATER STATEMENTS AND POSSIBLE WARNING.

C...A FEW SVR TSTMS WITH HAIL SFC AND ALF TO 2 IN. EXTRM TURBC AND SFC WND GUSTS TO 65 KT. A FEW CBS WITH MAX TOPS TO 520. MEAN WIND VECTOR 21020.

D...TSTMS EXPCD TO CONT TO DVLP IN UNTABLE AIR MASS IN VCNTY OF SFC CONVERGENCE ZONE.

.. DAVID ...

NNNN ZC ZC WWUS RWRD 072047 TMK C

ZZZZZ

SVR TSTM WATCH BULLETIN NR 221 WIBIS

WALID ... 072130-080300Z

AXIS...85 NW JMS-45 NE BJI...70 EITHER SIDE

CALAND THE MADE UNDER PARTIES OF STATE OF STREET NNNN++A EVENTING.

THE WATCH AREA IS ALONG AND 70 STATUTE MILES EITHER SIDE OF A INE FROM 85 MILES NORTHWEST OF JAMESTOWN NORTH DAKOTA 0 45 MILES NORTHEAST OF BEMIDJI MINNESOTA.

REMEMBER .. A SEVERE THUNDERSTORM WATCH MEANS CONDITIONS ARE FAVORABLE FOR SEVERE THUNDERSTORMS IN AND CLOSE TO THE WATCH AREA...PERSONS IN THESE AREAS SHOULD BE ON THE LOOK OUT FOR THREATENING WEATHER CONDITIONS AND LISTEN FOR LATER STATEMENTS AND POSSIBLE WARNINGS.

C ... A FEW SVR TSTMS WITH HAIL SFC AND ALF TO 2 IN. EXTRM TURBC AND SFC WND GUSTS TO 65 KT. A FEW CBS WITH MAX TOPS TO 520. MEAN WIND VECTOR 24020.

D...TSTM ACTVTY EXPCD TO INTNSFY ALG AND N OF FNTL BDRY

..OSTBY ..

Jun 9 18 07 76

DEPT. OF COMMERCE WEATHER BUREAU

ZCZC WWUS RWRD 091802 MKC

ZZZZZ

TORNADO WATCH BULLETIN NR 222 WIBIS

VAL ID 092000-100200Z

AXIS 70 NNE GFK - 20 SE HON 70 EITHER SIDE

MILES NORTH NORTHEAST OF GRANDFORKS ND.

REMEMBER..A TORNADO WATCH MEANS CONDITIONS ARE FAVORABLE FOR TORNADOES AND SEVERE THUNDERSTORMS IN AND CLOSE TO THE WATCH AREA...PERSONS IN THESE AREAS SHOULD BE ON THE LOOKOUT FOR THREATENING WEATHER CONDITIONS AND LISTEN FOR LATER STATEMENTS AND POSSIBLE WARNINGS.

C...TORNADOES AND A FEW SVR TSTMS WITH HAIL SFC AND ALF TO 13/4 IN. EXTRM TURBC AND SFC WND GUSTS TO 70 KT. SCTD CBS WITH MAX TOPS TO 550. MEAN WIND VECTOR 25025.

D...TSTMS EXPCD TO CONT DVLPG AND INTNSFY IN WRM UNSTBL AMS INVOF LOW LVL JET AS S/W TROF FM NE MT INTO SW SD AT 1630Z MOVS NEWD AT 25-30 KT

NNNN LA ZCZC WWUS RWRD 100035 TKCYM7

ZZZZZ

SVR TSTM WATCH BULLETIN NR 223 WIBIS
VALID 100100-100500Z
AXIS 10 SE HON-70 ENE BRD...50 EITHER SIDE
REPLACES WW 222
SELS

Jun 11 11 43 76

NNNN

REMEMBER.. A SEVERE THUNDERSTORM WATCH MEANS CONDITIONS ARE FAVORABLE FOR SEVERE THUNDERSTORMS IN AND CLOSE TO THE WATCH AREA... PERSONS IN THESE AREAS SHOULD BE ON THE LOOKOUT FOR THREATENING WEATHER CONDITIONS AND LISTEN FOR LATER STATEMENTS AND POSSIBLE WARNINGS.

B... OTHER WATCH INFORMATION ..

THIS SEVERE THUNDERSTORM WATCH REPLACES TORNADO WATCH NUMBER 222 ISSUED AT 1 05 PM CDT. WATCH NUMBER 222 WILL NO BE IN EFFECT AFTER 8 00 PM.

G.. A FEW SVR TSTMS WITH HAIL SFC AND ALF TO 2 IN EXTRM TURBC AND SFC WND GUSTS TO 65 KT. A FEW CBS WITH MAX TOPS TO 550. MEAN WIND VECTOR 27030.

D... SVR TSTMS EXPCD TO OCCUR IN SD AND CNTRL AND SW MN AS FLOW OF MOIST AIR CONTS AGAINST DVLPG E/W BNDRY ACRS CNTRL MN.

. . HALES ..

NNNNZC ZCZC WUS RVRC 101912 TMKC

ZZZZZ

SVR TSTM WATCH BULLETIN NR 224 WIBIS VALID 102030Z-110200Z AXIS 40 NE OFK-EMP 70 EITHER SIDE

NNNN

SUUINEASI NEBRASKA A SMALL PORTION OF EXTREME NORTHWEST MISSOURI AND PORTIONS OF EXTREME WESTERN IOWA .. HALES..

CONTRACTOR OF THE PROPERTY OF

NNNN

WEISS/PEARSON.

ZC ZC WWUS RWRD 102126 tK CYM7

ZZZZZ

SVR TSTM WATCH BULLETIN NR 225 WIBIS

VALID 102200-1 10400Z

AXIS 60 N VEL-55 SW 4BL ... 70 EITHER SIDE SELS

NNN (34) CONTRACTOR OF SALES AND SAL The state of the s

C ... A FEW SVR TSTMS WITH HAIL SFC AND ALF TO 11/2 IN. EXTRM TURBC AND SFC WND GUSTS TO 70 KT. A FEW CBS WITH MAX TOPS TO 500. MEAN WIND VECTOR 20040.

JUN 10 21 30 76

DEPT OF COMMERCE

WESTHER BURELD

D...LN TSTMS THROUGH CNTRL PTN UTAH EXPCTD TO CONT MVG EWD 20 KT AND INTSFY.

.. HALES..

NNNN + A ZCZC NUS RWRD 110031 KCYM7

ZZZZZ

JUN 11 00 34 76

TORNADO WATCH BULLETIN NR 226 WIBIS

DERT OF COMMERCE

VALID CURRENT - 110600Z

AXIS 50 NE HVR - 40 SSW BIL ... 70 EITHER SIDE

NNNN A STATE OF THE STATE OF TH

FRUM NUW UNITE IZ DO AM MOT THIS THURSDAY NIGHT.

THE WATCH AREA IS ALONG AND 70 STATUTE MILES EITHER SIDE OF A LINE FROM 50 MILES NORTHEAST OF HAVRE MONTANA TO 40 MILES SOUTH SOUTHWEST OF BILLINGS MONTANA.

REMEMBER..A TORNADO WATCH MEANS CONDITIONS ARE FAVORABLE FOR TORNADOES AND SEVERE THUNDERSTORMS IN AND CLOSE TO THE WATCH AREA...PERSONS IN THESE AREAS SHOULD BE ON THE LOOK OUT FOR THREATENING WEATHER CONDITIONS AND LISTEN FOR LATER STATEMENTS AND POSSIBLE WARNINGS.

C...TORNADOES AND A FEW SVR TSTMS WITH HAIL SFC AND ALF TO 2 IN. EXTRM TURBC AND SFC WND GUSTS TO 70 KT. SCTD CBS WITH MAX TOPS TO 500. MEAN WIND VECTOR 22030.

D...STG SHORT WV TROF SE ID MOVG INTO MOIST UNSTBL AMS IN WW AREA.

E...OTR TSTMS CONT WW 225

.. HALES ..

ZCZC WWUS RWRA 111651 TMKC

77777

SVR TSTM WATCH BULLETIN NR 227 WIBIS VALID 111830-120030Z

AXIS BGM-60 N ORH ... 70 NORTH-SOUTH

MKC 111658

BULLETIN SEVERE THUNDERSTORM WATCH NUMBER 227 NATIONAL WEATHER SERVICE KANSAS CITY MO

A...THE NATIONAL SEVERE STORMS FORECAST CENTER SAYS THERE IS A POSSIBILITY OF SEVERE THUNDERSTORMS WIH LARGE HAIL AND DAMAGING WINDS FOR EASTERN NEW YORK

A SMALL PORTION OF NORTHEAST PENNSYLVANIA WESTERN MASSACHUSETTS A SMALL PORTION OF NORTHWEST CONNECTICUT SOUTHERN HALF OF VERMONT SOOUTHWESTERN NEW HAMPSHIRE

FROM 2-30 PM UNTIL 8-30 PM THIS FRIDAY AFTERNOON AND

THE WATCH AREA IS ALONG AND 70 STATUTE MILES NORTH AND SOUTH OF A LINE FROM BINGHAMTON NEW YORK TO 60 STATUTE MILES NORTH OF

REMEMBER. A SEVERE THUNDERSTORM WATCH MEANS CONDITIONS ARE FAVORABLE FOR SEVERE THUNDERSTORMS IN AND CLOSE TO THE WATCH AREA. .. PERSONS IN THESE AREAS SHOULD BE ON THE LOOKOUT FOR THREATENING WEATHER CONDITIONS AND LISTEN ATER STATEMENTS AND POSSIBLE WARNINGS.

C...A FEW SVR ISTMS WITH HAIL SFC AND ALF TO 1 IN. EXTRM TO 450. MEAN WIND VECTOR 29030. A FEW CBS WITH MAX TOPS

D... SQUALL LN CURRENTLY ART ELM PIT SHUD ITSFY AS WARM MOIST .. PEARSON..

JUN 11 20 43.76

ZC ZC WWUS RWRD 112039 TMK C

ZZZZZ

TORNADO WATCH BULLETIN NR 228 WIBIS

VALID 112230-120400Z

AXIS 55 NW Y22-30 S VTN 70 EITHER SIDE

NNNN

-- AT IEHNOON AND

THE WATCH AREA IS ALONG AND 70 STATUTE MILES EITHER SIDE OF A LINE FROM 55 STATUTE MILES NORTHWEST OF LEMMON SOUTH DAKOTA TO 30 STATUTE MILES SOUTH OF VALENTINE NEBRASKA.

REMEMBER. A TORNADO WATCH MEANS CONDITIONS ARE FAVORABLE FOR TORNADOES AND SEVERE THUNDERSTORMS IN AND CLOSE TO THE WATCH AREA. PERSONS IN THESE AREAS SHOULD BE ON THE LOOKOUT FOR THREATENING WEATHER CONDITIONS AND LISTEN FOR LATER STATEMENTS AND POSSIBLE WARNINGS.

C... TORNADOES AND A FEW SUR TSTMS WITH HAIL SEC AND ALF TO 2
IN. EXTRM TURBC AND SEC WND GUSTS TO 70 KT. SCTD CBS WITH MAX
TOPS TO 520. MEAN WIND VECTOR 21525.

D...ISTMS EXPCD TO DVLP AND INTNSFY IN WRN UNSTBL AMS IN RESPONSE TO PVA OVR NRN AND CNTRL ROCKIES MOVG NEWD.

WEISS/ PEARSON.

CZC

ZCZ C JUN WWUS RWRD 112240 + KCYM7

Jun 11 5 42 PM .76

72727

TOR NADO WATCH BULLETIN NR 229 WIBIS

VALID 1123 00 Z- 12 05 00 Z

AXIS 70 SW MOT - 10 S TVF... 70 EITHER SIDE SELS

NNN NERRE A TERRET WATCH MEANS COMPLYTONS AT A PRESENT FOR

C...TORNADOES AND A FEW SVR TSTMS WITH HAIL SFC AND ALF TO TWO IN. EXTRM TURBC AND SFC WND GUSTS TO 70 KT. SCTD CBS WITH MAX TOPS TO 550. MEAN WIND VECTOR 21030.

THE PERIOD AND A TO ARREST AND THE STREETS WILLIAM STREET OF THE

D...INCRSG TSTM ACTVY EXPCD TO DVLP ALG THERMAL BNDRY IN NO IN RESPONSE TO PVA AREA NOW MOVG INTO WRN SD AS INDCD ON LTST STLT PHOTOS.

E...OTR TSTMS..CONT WW NR 228.

.. WILSON ..

ZCZ C WW US R WRD 11

ZCZ C WWUS RWRD 12 02 50

O TORNADO WATCH BULLETIN NR 230 WIBIS

VAL ID 120330Z-120900Z

AXIS 60 SW ABR-50 N TVF...70 EITHER SIDE

REPLACES WW 228 AND 22 AND WW 229

SEL S

END

NN NN .

..WILSON ...

JUN 12 18 34 76

DEPT DE COMMERCE WEATHER BUREAU

ZCZC
WWUS RWRD 121831
+MKC

ZZZZZ

TORNADO WATCH BULLETIN NR 231 WIBIS

VAL ID 121900Z-130100Z

A MERCHANIST CONTRACT

AXIS 40 S 3SE-45 NNE GTG 70 EITHER SIDE

NNNN

C...TORNADOES AND A FEW SVR TSIMS WITH HALL SPU AND ALF TO 21/2 IN. EXTRM TURBO AND SFO WND GUSTS TO 70 KT. SCTD CBS WITH MAX TOPS TO 550. MEAN WIND VECTOR 21030.

TENNAMED AND SEVERE TRUSTER STORMS IN AND STANS TO THE

D... SMALL SCALE SFC LOW DVLPG IN SCNTRL MN EXPCD TO MOV RAPIDLY NWD INTO CNVGC ZONE OF SQLN AND WARM FRONTAL BNDY IN ECNTRL MN WHILE SECOND SQLN WILL FORM BY 2000Z IN WRN MN AND MOV EWD.

E..OTR TSTMS...WW WIBIS NEXT HR FOR WRN MN... CONT RMNDR OF AC.

..MAGOR ..

NNNN

ZCZ C WUS RURD 121848

MKC MKC

ZZZZZ

TOR NADO WATCH BULLETIN NR 232 WIBIS JUN 12 18 56'76

VALID 122000-1302002

AXIS 35 NE TVF-20 E RVF.... 30 EITHER SIDE

POSSIBILITY OF TORNADOES AND SEVERE THUNDERSTORMS VIH LARGE HAIL AND DAMAGING VINDS FOR

HOST OF VESTERN AND CENTRAL MINNESOTA

FROM 3 PM CDT UNTIL 9 PM CDT THIS SATURDAY AFTERMOON AND EVENING.

THE VATCH AREA IS ALONG AND 50 STATUTE HILES EITHER SIDE OF A LINE FROM 35 STATUTE WILES MORTHEAST OF THIEF RIVER FALLS HINNESOTA TO 20 STATUTE HILES EAST OF REDWOOD FALLS HINNESOTA.

REMEMBER...A TORNADO VATCH MEANS CONDITIONS ARE FAVORABLE FOR TORNADOES AND SEVERE THUNDERSTORMS IN AND CLOSE TO THE VATCH AREA...PERSONS IN THESE AREAS SHOULD BE ON THE LOOKOUT FOR THREATENING WEATHER CONDITIONS AND LISTEN FOR LATER STATEMENTS AND POSSIBLE WARNINGS.

C...TORNADGES AND A FEW SVR TSTMS WITH MAIL SFC AND ALF TO 21/2 IN. EXTRM TURBC AND SFC WND GUSTS TO 70 KT. SCTD CBS WITH WAX TOPS TO 550. HEAN WIND VECTOR 21035.

D... SQLN FRMG IN WRN NN IS EXPCD TO INTSFY RAPIDLY AS IT MOVS EWD TO CNVGC WITH ERYR TSTN ACTVTY... PRIND THIS ACTVTY MAY RCH SVR STAGE BFR 2000Z.

ZCZ C WWUS RWRD 122227 tKCYM7

JUN 12 5 33 PM "76

ZZZZZ

SVR TSTM WATCH BULLETIN NR 233 WIBIS

VALID 122300 - 130400Z

AXIS 20 W JLN - 30 NE DSM ... 70 EITHER SIDE

SELS

2228DA

NNN

EVENING. UNTIL 11 PM CDT THIS SATURDAY AFTERNOON AND

THE WATCH AREA IS ALONG AND 70 STATUTE MILES EITHER SIDE OF A LINE FROM 20 MILES WEST OF JOPLIN MISSOUR! TO 30 MILES NORTHEAST OF DES MOINES IOWA.

REMEMBER. A SEVERE THUNDERSTORM WATCH MEANS CONDITIONS ARE FAVORABLE FOR SEVERE THUNDERSTORMS IN AND CLOSE TO THE WATCH AREA. PERSONS IN THESE AREAS SHOULD BE ON THE LOOKOUT FOR THREATENING WEATHER CONDITIONS AND LISTEN FOR LATER STATEMENTS AND POSSIBLE WARNINGS.

C... A FEW SVR TSTMS WITH HAIL SFC AND ALF TO 2 IN. EXTRM TURBC AND SFC WND GUSTS TO 65 KT. A FEW CBS WITH MAX TOPS TO 570. MEAN WIND VECTOR 23040.

D... TSTM ACTVY EXPCD TO INCRS RPDLY IN UNSTBL AMS AHD DRY LN.

ZCZ C WWUS RWRD 122319 KCYM7

ZZZZZ TORANDO WATCH BULLETIN NR 234 WIBIS

JUN 12 6 23 PM 376

VALID 130000Z - 130500Z

AXIS 55 SW ALO - 40 E DLH ... 70 EITHER SIDE

REPLACES WW 231

SELS

2320DA

NNNN

... A LARGE PORTION OF WESTERN AND NORTHERN WISCONSIN ... AND THE EXTREME WEST PORTION OF UPPER MICHIGAN ...

ROM 7 PM COT UNTIL MIDNIGHT COT THIS SATURDAY EVENING.

THE WATCH AREA IS ALONG AND 70 STATUTE MILES EITHER SIDE OF A LINE FROM 55 MILES SOUTHWEST OF WATERLOO IOWA TO 40 MILES EAST OF DULUTH MINNESOTA.

REMEMBER.. A TORNADO WATCH MEANS CONDITIONS ARE FAVORABLE FOR TORNADOES AND SEVERE THUNDERSTORMS IN AND CLOSE TO THE WATCH AREA.. PERSONS IN THESE AREAS SHOULD BE ON THE LOOKOUT FOR THREATENING WEATHER CONDITIONS AND LISTEN FOR LATER STATEMENTS AND POSSIBLE WARNINGS.

B ... OTHER WATCH INFORMATION ..

THIS TORNADO WATCH REPLACES TORNADO WATCH NUMBER 231 ISSUED AT 1 44 PM CDT. WAT 94 NUMBER 231 WILL NOT BE IN EFFECT AFTER 7 PM CDT.

C... TORNADOES AND A FEW SVR TSTMS WITH HAIL SFC AND ALF TO 3 IN. EXTRM TURBC AND SFC WND GUSTS TO 70 KT. SCTD CBS WITH MAX TOPS TO 600. MEAN WIND VECTOR 22035.

D... SQLN MOVG END ABT 20 KT THRU WW.

. WILSON ..

ZCZC WWUS RWRD 130210 †KCYM7

JUN 17 9 17 PH "76

ZZZZZ

TORNADO WATCH BULLETIN NR 235 WIBIS

VALID 130300Z - 130700Z

AXIS 20 W MLI - 45 WNW MQT ... 70 EITHER SIDE

... CORRECTION....

REPLACES WV 234

0211DA



TO 45 MILES WEST NORTHWEST OF MARQUETTE MICHIGAN.

LESS DATE OF ANY OF THE SECTION OF THE SAME

REMEMBER.. A TORNADO WATCH MEANS CONDITIONS ARE FAVORABLE FOR TORNADOES AND SEVERE THUNDERSTORMS IN AND CLOSE TO THE WATCH AREA... PERSONS IN THESE AREAS SHOULD BE ON THE LOOKOUT FOR THREATENING WEATHER CONDITIONS AND LISTEN FOR LATER STATEMENTS AND POSSIBLE WARNINGS.

B... OTHER WATCH INFORMATION ..

THIS TORNADO WATCH REPLACES TORNADO WATCH NUMBER 234 ISSUED AT 6 25 PM CDT. WATCH NUMBER 234 WILL NOT BE IN EFFECT AFTER 10 PM CDT.

C...TORNADOES AND A FEW SVR TSTMS WITH HAIL SFC AND ALF TO 2 IN. EXTRM TURBC AND SFC WND GUSTS TO 75 KT. SCTD CBS WITH MAX TOPS TO 600. MEAN WIND VECTOR 23040.

D... VRY STG LN TSTMS EXPCD TO MOV SEWD ABT 25 TO 30 KT

.. WILSON..

JUN 13 19 58 '76

WEATHER BUNEAU

ZCZC WWUS RWRD 131956 †MKC

22222

TORNADO WATCH BULLETIN NR 236 WIBIS

VALID CURRENT-140200Z

XIS 40 ENE ALO-20 SW LNK....60 EITHER SIDE

A MAJOR PORTION OF IOWA EXTREME NORTHWEST MISSOURI

FROM CURRENT TIME UNTIL 9 PM CDT THIS SUNDAY AFTERNOON AND EVENING.

THE WATCH AREA IS ALONG AND 60 STATUTE MILES EITHER SIDE OF A LINE FROM 40 STATUTE MILES EAST NORTHEAST OF WATERLOO IOWA TO 20 STATUTE MILES SOUTHWEST OF LINCOLN NEBRASKA.

REMEMBER..A TORNADO WATCH MEANS CONDITIONS ARE FAVORABLE FOR TORNADOES AND SEVERE THUNDERSTORMS IN AND CLOSE TO THE WATCH AREA...PERSONS IN THESE AREAS SHOULD BE ON THE LOOKOUT FOR THREATENING WEATHER CONDITIONS AND LISTEN FOR LATER STATEMENTS AND POSSIBLE WARNINGS.

C...TORNADOES AND A FEW SVR TSTMS WITH HAIL SFC AND ALF TO 21/2 IN. EXTRM TURBC AND SFC WND GUSTS TO 65 KT. SCID CBS WITH MAX TOPS TO 550. MEAN WIND VECTOR 24035.

D...TSTMS DVLPG RPDLY ALNG OLD BNDRY ACRS ERN NE AND CNTRL IA AHD OF SML LOW N CNTRL KS WILL MOVE NORTHEASTWARD 40 KT.

ZCZC WWUS RWRD 132255 † KCYMZ

ZZZZZ

TORNADO WATCH BULLETI NR 237 WIB IS

VALID 1323 00 Z - 14 04 00 Z

AXIS 30 NW DBQ - 20 E MKE ... 70 EITHER SIDE 18'76

... CORRECT IO N.

225 6D A

NNNN

NNNNTTA

THE WATCH AREA IS ALONG AND 70 STATUTE MILES EITHER SIDE OF A LINE FROM 30 STATUTE MILES NORTHWEST OF DUBUQUE IOWA TO 20 STATUTE MILES EAST OF MILWAUKEE WISCONSIM.

REMEMBER..A TORNADO WATCH MEANS CONDITIONS ARE FAVORABLE FOR TORNADOES AND SEVERE THUNDERSTORMS IN AND CLOSE TO THE WATCH AREA...PERSONS IN THESE AREAS SHOULD BE ON THE LOOKOUT FOR THREATENING WEATHER CONDITIONS AND LISTEN FOR LATER STATEMENTS AND POSSIBLE WARNINGS.

C...TORNADOES AND A FEW SVR TSTMS WITH HAIL SFC AND ALF TO 3 IN. EXTRM TURBC AND SFC WND GUSTS TO 65 KT. SCTD CBS WITH MAX TOPS TO 600. MEAN WIND VECTOR 23040.

D...LN TSTMS CONTS TO DVLP NEWD ALNG IL WI BDR WITH CELLS MVG FM SW 30 TO 40 KT.

E...OTR TSTMS CONT WW NR 236

.. WILSON ..

JUN 13 7 45 PM . 76

ZCZC WWUS RWRD 140030 KCYM7

22222

TOR NADO WATCH BULLETIN NR 238 WIBIS

VALID 130100Z - 130700Z

AXIS 30 W AUW - 30 SE PLN ... 60 EITHR SIDE

9032DA

... THE NORTHERN HALF OF LAKE MICHIGHT...

FROM 8 PM CDT UNTIL 2 AM CDT THIS SUNDAY EVENING AND EARLY MONDAY MORNING.

THE WATCH AREA IS ALONG AND 60 STATUTE MILES EITHER SIDE OF A LINE FROM 30 MILES WEST OF WAUSAW WISCONSIN TO 30 MILES SOUTHEAST OF PELLSTON MICHIGAN.

REMEMBER..A TORNADO WATCH MEANS CONDITIONS ARE FAVORABLE FOR TORNADOES AND SEVERE THUNDERSTORMS IN AND CLOSE TO THE WATCH AREA...PERSONS IN THESE AREAS SHOULD BE ON THE LOOK OUT FOR THREATENING WEATHER CONDITIONS AND LISTEN FOR LATER STATEMENTS AND POSSIBLE WARNINGS.

C...TORNADOES AND A FEW SVR TSTMS WITH HAIL SFC AND ALF TO 3 IN. EXTRM TURBC AND SFC WND GUSTS TO 75 KT. SCTD CBS WITH MAX TOPS TO 620. MEAN WIND VECTOR 24040.

D...MESO IMPL MOVG ENEWD FM SWRN WI TWDS UPR LWR MI ALG NRN BDRY OF VRY UNSTBL AMS.

.. WILSON ..

NNNN

NNNN

ZC ZC WWUS RWRD 140128 1K CYM7

Jun 13 8 31 PM '76

ZZZZZ

SVR TSTM WATCH BULLETIN NR 239 WIBIS

VALID CURRENT - 140500Z

AXIS 20 SW 30I - 10 E PIA ... 50 EITHER SIDE

REPLACES WW 236

ELS

01 29 DA

PATATAT

LINE FROM 20 MILLE TO 10 MILES EAST OF PEORIA ILLINUIS.

REMEMBER .. A SEVERE THUNDERSTORM WATCH MEANS CONDITIONS ARE FAVORABLE FOR SEVERE THUNDERSTORMS IN AND CLOSE TO THE WATCH AREA... PERSONS IN THESE AREAS SHOULD BE ON THE LOOKOUT FOR THREATENING WEATHER CONDITIONS AND LISTEN FOR LATER STATEMENTS AND POSSIBLE WARNINGS.

B...OTHER WATCH INFORMATION ..

THIS SEVERE THUNDERSTORM WATCH REPLACES TORNADO WATCH NUMBER 236 ISSUED AT 3 04 PM CDT. WATCH NUMBER 236 IS NO LONGER IN EFFECT.

C...A FEW SVR TSTMS WITH HAIL SFC AND ALF TO 3 IN. EXTRM TURBC AND SFC WND GUSTS TO 70 KT. -A FEW CBS WITH MAX TOPS TO 600. MEAN WIND VECTOR 22030.

D...LN TSTMS MOVG ESEWD ABT 25 KTS INTO WW.

.. WILSON. .

ZCZ C WUS RWRD 140324 KCYM 7

ZZZZZ

Jun 13 10 28 PM '76

SVR TSTM WATCH BULLETIN NR 240 WIBIS

VALID 140400Z - 140900Z

AXIS 50 SE BDF - MBS ... 60 EITHER SIDE

REPLACES WW 237

SELS

0325DA

NNNN

C...A FEW SVR TSTMS WITH HAIL SFC AND ALF TO 2 1/2 IN. EXTRM TURBO AND SFC WND GUSTS TO 75 KT. A FEW CBS WITH MAX TOPS TO 580. MEAN WIND VECTOR 23030.

D... VRY STG LN TSTMS MOVG SEWD INTO WW ABT 25 KT.

.. WILSON ..



NNNN+A ZCZ C WUS RVRD 141550 + KCYM 7

ZZZZZ

TOR NADO WATCH BULLETIN NR 241 WIBIS VALID 141800-150000Z AXIS ATY-60 WSW 301...70 EAST AND WEST

JUN 14 15 56 176

DEPT OF COMMERCE WEATHER BUREAU

TORNADO WATCH BULLETIN NR 242 VIBIS

VALID 141800-150000Z

AKIS 40 NNV STJ-50 SE ICT... 70 EAST AND VEST OF A LINE

NAME.

FOR LATER STATEMENTS AND POSSIBLE WARNINGS.

Comment was the comment of the contract and the second sections.

C...TORNADOES AND A FEW SVR TSTMS WITH HAIL SFC AND ALF TO 3 IN. EXTRM TURBC AND SFC WND GUSTS TO 75 KT. SCTD CBS WITH MAX TOPS TO 600. MEAN WIND VECTOR 24030.

D...INTENSIFYING SFC LOW IN NE NEB MOVG EXPCD TO MOVE NEWD THIS AFTN PRODUCING SVR TSTMS IN UNSTBL AMS.

NNNNILA ZC ZC WUS RWRD 141550 TK CY M7

JUN 14 15 58 76 DEST OF COMMERCE WEATHER BUREAU

ZZZZZ

THE REPORT OF THE PROPERTY OF THE PERSON OF TORNADO WATCH BULLETIN NR 241 WIBIS VALID 1 41 800-1 50000Z AXIS ATY-60 WSW 301 ... 70 EAST AND WEST

TORNADO WATCH BULLETIN NR 242 WIBIS VALID 1 41800-1 50000Z

AXIS 40 NNV STJ-50 SE ICT...70 EAST AND WEST OF A LINE The state of the s

BEAR STATE OF THE PERSON OF A PROPERTY OF A NNNN

NNNN + + A ZC ZC WWW RWRA 141831

TK CYM7

77777

TORNADO WATCH BULLETIN NR 243 WIBIS

VALID 1 41930Z-150100Z

AXIS 40 N CLE-40 W HTS ... 70 EITHER SIDE

NNNN

FROM 3 30 PM EUI UNI IL EVENING.

THE WATCH AREA IS ALONG AND 70 STATUTE MILES EITHER SIDE OF A NE FROM 40 STATUTE MILES NORTH OF CLEVEL AND OHIO 40 STATUTE MILES WEST OF HUNTINGTON WEST VIRGINIA.

REMEMBER. A TORNADO WATCH MEANS CONDITIONS ARE FAVORABLE FOR TORNADOES AND SEVERE THUNDERSTORMS IN AND CLOSE TO THE WATCH AREA. PERSONS IN THESE AREAS SHOULD BE ON THE LOOKOUT FOR THREATENING WEATHER CONDITIONS AND LISTEN FOR LATER STATEMENTS AND POSSIBLE WARNINGS.

C...TORNADOES AND A FEW SVR TSTMS WITH HAIL SFC AND ALF TO 2 IN. EXTRM TURBC AND SFC WND GUSTS TO 65 KT. SCTD CBS WITH MAX TOPS TO 550. MEAN WIND VECTOR 26030.

D...S/WV TRF IS MVG INTO VERY MOIST UNSTABLE AIRMASS IN WW

.. HALES ...

NNNN

SAA ZCZC WWUS RWRC 142025 + KCYM7

ZZZZZ

TORNADO WATCH BULLETIN NR 244 WIBIS

VALID 152100-160300Z

AXIS 20 NE PNC-40 S FSL .. 70 EITHER SIDE SELS

NN NN N TO THE RESERVE TO BE A STATE OF THE RESERVE TH

MLES SUULA C.

REMEMBER. . A TORNADO WATCH MEANS CONDITIONS ... TORNADOES AND SEVERE THUNDERSTORMS IN AND CLOSE TO THE WATCH AREA...PERSONS IN THESE AREAS SHOULD BE ON THE LOOK OUT FOR THREATENING WEATHER CONDITIONS AND LISTEN FOR LATER STATEMENTS AND POSSIBLE WARNINGS.

C ... TORNADOES AND A FEW SVR TSTMS WITH HAIL SFC AND ALF TO 3 IN. EXTRM TURBC AND SFC WND GUSTS TO 70 KT. SCTD CBS WITH MAX TOPS TO 580. MEAN WIND VECTOR 24035.

D. . . TSTMS DVLPG AHEAD OF FNT AND MOVG NEWD.

E...OTR TSTMS CONT WW 241 242 AND 243.

.. HALES ..

JUN 14 20 27 76

DEST DE COMMERCE

ZCZC WWUS RWRD 142156 TKCYM7

JUN 14 5 00 PM . 76

77777

TORNADO WATCH BULLETIN NR 245 WIBIS

VALID 142230 - 1504007

AXIS 60 NW ABR - 35 NNE STC ... 70 EITHER SIDE

2157DA

FRUM

THE WATCH AREA IS ALONG AND 70 STAIULE LINE FROM 60 STATUTE MILES NORTHWEST OF ABERDEEN Suuin Dince 35 STATUTE MILES NORTH NORTHEAST OF SAINT CLOUD MINNESOTA.

REMEMBER..A TORNADO WATCH MEANS CONDITIONS ARE FAVORABLE FOR TORNADOES AND SEVERE THUNDERSTORMS IN AND CLOSE TO THE WATCH AREA...PERSONS IN THESE AREAS SHOULD BE ON THE LOOKOUT FOR THREATENING WEATHER CONDITIONS AND LISTEN FOR LATER STATEMENTS AND POSSIBLE WARNINGS.

C...TORNADOES AND A FEW SVR TSTMS WITH HAIL SFC AND ALF TO 11/2 IN. EXTRM TURBC AND SFC WND GUSTS TO 70 KT. SCTD CBS WITH MAX TOPS TO 520. MEAN WIND VECTOR 21030.

D... ISTMS EXPCD TO INTNSFY IN LOW LVL CNVRGC ZONE ALG E-W SFC BNDRY UNDER UPPER LVL JET STREAM.

.. WILSON ..

NNNN 20.20 WWUS RWRD 142247 TK CYM7

XXXXX

TORNADO WATCH BULLETIN NR 246 WIBIS VALID 1423302 - 1505002

AXIS 40 E 301 - 40 NE RWF ... 70 EASTYWEST REPLACES WW 241 SELS

2249DA

POSSIBILITY OF TO. AND DAMAGING WINDS FOR

> A LARGE PORTION OF IOWA AND SOUTHERN MINNESOTA.

FROM 6 30 PM CDT UNTIL MIDNIGHT CDT THIS MONDAY EVENING.

THE WATCH AREA IS ALONG AND 70 STATUTE MILES EAST AND WEST OF A LINE FROM 40 STATUTE MILES EAST OF LAMONI IOWA TO 40 STATUTE MILES NORTHEAST OF REDWOOD FALLS MINNESOTA.

REMEMBER .. A TORNADO WATCH MEANS CONDITIONS ARE FAVORABLE FOR TORNADOES AND SEVERE THUNDERSTORMS IN AND CLOSE TO THE WATCH AREA...PERSONS IN THESE AREAS SHOULD BE ON THE LOOKOUT FOR THREATENING WEATHER CONDITIONS AND LISTEN FOR LATER STATEMENTS AND POSSIBLE WARNINGS.

B...OTHER WATCH INFORMATION ..

THIS TORNADO WATCH REPLACES TORNADO WATCH NUMBER 241 ISSUED AT 10 55 AM CDT. WATCH NUMBER 241 WILL NOT BE IN EFFECT AFTER 6 30 PM CDT.

C...TORNADOES AND A FEW SVR TSTMS WITH HAIL SFC AND ALF TO 11/2 IN. EXTRM TURBC AND SFC WND GUSTS TO 70 KT. SCID CBS WITH MAX TOPS TO 540. MEAN WIND VECTOR 23030.

D...TSTMS DVLPG RAPIDLY ALG SFC CLD FNT EXPCD TO INCRS IN INTNSTY IN VRY UNSTBL AMS UNDER UPPER LVL DIFFLUENT ZONE.

WUS RWRD 142304 TK CY M7

77777

TORNADO WATCH BULLETIN NR 247 WIBIS

VALID 1500002 - 1505002

AXS 70 SW CNU 60 WNW IRK ... 70 EAST/WEST

REPLACES WW 242

TLS

2305DA

THE NATIONAL SEVERE STORMS FORECAST CENTER HAD CHICA-TORNADO WATCH NR 247 ISSUED AT 6 09 PM

... PORTIONS OF SOUTHERN AND EASTERN KANSAS AND PORTIONS OF WEST CENTRAL AND NORTHERN MISSOURI WILSON..

NNNN

AT 10 56 AM CDT. WATCH NUMBER 242 WILL NOT BE IN EFFECT

C... TORNADGES AND A FEW SVR TSTMS WITH HAIL SFC AND ALF TO 11/2 IN. EXTRM TURBC AND SFC WND GUSTS TO 70 KT. SCTD CBS WITH MAX TOPS TO 550. MEAN WIND VECTOR 22030.

D...TSTMS EXPCD TO CONT DVLPG AND INTNSFY IN LOW LVL MOIST AXIS ALG AND AHD OF SFC CLD FNT FM S CNTRL KS INTO NRN MO.

.. WILSON ..

ZCZ C WUS RWRD 150344 †KCYM 7

ZZZZZ

TORNADO WATCH BULLETIN NR 248 WIBIS

VALID 150400Z - 150800Z

AXIS BRD - 50 NE LSE ... 70 EITHER SIDE

REPLACES WW 245

SELS

0445DA

NNN AREA CONTRACTOR OF THE PROPERTY OF THE PRO

FOR LATER STAILMENIS AND

B... OTHER WATCH INFORMATION ...

THIS TORNADO WATCH REPLACES TORNADO WATCH NUMBER 245 ISSUED AT 5 05 PM CDT. WATCH NUMBER 245 WILL NOT BE IN EFFECT AFTER 11 PM CDT.

C...TORNADOES AND A FEW SVR TSTMS WITH HAIL SFC AND ALF TO 13/4 IN. EXTRM TURBC AND SFC WND GUSTS TO 70 KT. SCTD CBS WITH MAX TOPS TO 500. MEAN WIND VECTOR 22530.

D...TSTMS EXPCD TO CONT STG INVOF LOW LVL CNVRGC ZONE AS TSTMS MOV INTO AREA OF FAVORABLE SFC PRESS FALLS UNDER UPPER DIFFLUENT ZONE.

.. WILSON..

LES BREAKEN LA

NNNNIA ZCZC WUS RWRD 151645 TKCYM 7

ZZZZZ

TOR NADO WATCH BULLETIN NR 249 WIBIS

VALID 151800Z-160000Z

AXIS 30 NW ASX-60 SE ESC... 70 EITHER SIDE

MARK ...

NNN

NN N THERE THE SHEET CHARLES CATED MEAN WATCH AREA...PERSONS IN THESE AREAS SHOULD BE ON THE LOOKOUT FOR THREATENING WEATHER CONDITIONS AND LISTEN PHYUKABLE FOR FOR LATER STATEMENTS AND POSSIBLE WARNINGS.

C. . TORNADOES AND A FEW SVR TSTMS WITH HAIL SFC AND ALF TO 1 1/2 IN. EXTRM TURBC AND SFC WND GUSTS TO 65 KT. SCTD CBS WITH MAX TOPS TO 500. MEAN WIND VECTOR 21040.

D...TSTMS EXPCD TO INCRS IN INTENSITY IN AREA OF LOW LVL CONVERGENCE AND STG UPPER LVL DIVERGENCE.

E ... OTR TSTMS ... ADDNAL WW MAY BE RQD FOR LWR MI. .. WILSON..

NWUS RWRD 157050 +KCYM7

77777

TORNADO WATCH BULLETIN NR 250 WIBIS

VALID 151830Z-160030Z

AXIS 40 SW JXN-20 E SSM...80 EITHER SIDE

"WAT TUNAL WEATHER SERVICE KANSAS CITT MU 1 55 PM EDT TUE JUN 15 1976

A...THE NATIONAL SEVERE STORMS FORECAST CENTER SAYS THERE IS A POSSIBILITY OF TORNADOES AND SEVERE THUNDERSTORMS WITH LARGE HAIL AND DAMAGING WINDS FOR

A LARGE PORTION OF LOWER MICHIGAN THE EASTERN PORTION OF UPPER MICHIGAN

FROM 2 30 PM EDT UNTIL 8 30 PM EDT THIS TUESDAY AFTERNOON AND EVENING.

THE WATCH AREA IS ALONG AND 80 STATUTE MILES EITHER SIDE OF A LINE FROM 40 MILES SOUTHWEST OF JACKSON MICHIGAN TO 20 MILES EAST OF SAULT STE. MARIE MICHIGAN.

REMEMBER..A TORNADO WATCH MEANS CONDITIONS ARE FAVORABLE FOR TORNADOES AND SEVERE THUNDERSTORMS IN AND CLOSE TO THE WATCH AREA...PERSONS IN THESE AREAS SHOULD BE ON THE LOOKOUT FOR THREATENING WEATHER CONDITIONS AND LISTEN FOR LATER STATEMENTS AND POSSIBLE WARNINGS.

C...TORNADOES AND A FEW SVR TSTMS WITH HAIL SFC AND ALF TO 2 IN. EXTRM TURBC AND SFC WND GUSTS TO 70 KT. SCTD CBS WITH MAX TOPS TO 500. MEAN WIND VECTOR 21040.

D...TSTMS INCRG IN RESPONSE TO PVA AND LOW LVL HEATING AND CONVERGENCE.

ZCZ C WBC375
WWUS9 KM KC 152350
MKC WW 152350
ZZZZZ

No WIBIS
No GIVEN COMM
PRIAMYAN

San Silveria

JUN 15 8 59 PM 976

MKC 152350

BULLETIN - IMMEDIATE BROADCAST REQUESTED TORNADO WATCH NUMBER 252 NATIONAL WEATHER SERVICE KANSAS CITY MO 7 50 PM EDT TUE JUN 15 1976

A...THE NATIONAL SEVERE STORMS FORECAST CENTER SAYS THERE IS A POSSIBILITY OF TORNADOES AND SEVERE THUNDERSTORMS WITH LARGE HAIL AND DAMAGING WINDS FOR

A PORTION OF EASTERN LOWER MICHIGAN US PORTION OF LAKE HURON

FROM 8 30 PM EDT UNTIL 12 MIDNIGHT EDT THIS TUESDAY EVENING.

THE WATCH AREA INCLUDES ALL OF LOWER MICHIGAN EAST OF A LINE FROM ALPENA MICHIGAN TO 40 SOUTHWEST OF JACKSON MICHIGAN.

REMEMBER..A TORNADO WATCH MEANS CONDITIONS ARE FAVORABLE FOR TORNADOES AND SEVERE THUNDERSTORMS IN AND CLOSE TO THE WATCH AREA...PERSONS IN THESE AREAS SHOULD BE ON THE LOOKOUT FOR THREATENING WEATHER CONDITIONS AND LISTEN FOR LATER STATEMENTS AND POSSIBLE WARNINGS.

C...TORNADOES AND A FEW SVR TSTMS WITH HAIL SFC AND ALF TO 2 IN. EXTRM TURBC AND SFC WND GUSTS TO 70 KT. SCTD CBS WITH MAX TOPS TO 550. MEAN WIND VECTOR 22040.

D...LN OF STG TSTMS CONTG EWD ACRS LWR MI AT 30 KT.

NNNN 11 A ZCZC WW US R WRD 161323

+06.7

ZZZZZ

01

DEST OF COMMERCE ALLINER BUREAU

SVR TSTM WATCH BULLETIN NR 253 WIBIS

VALID 161830-170000Z

AXIS 30 NNE SYR - 40 SW PSB ... 70 EITHER SIDE A PART OF THE PART

FROM KCYM7 OM NOTHY

TO ASO MEAN WIND USOTOR CAOSO KI. A FEW CBS WITH MAX TOPS TO 450. MEAN WIND VECTOR 24050.

D... PVA OH MVG ENE WILL INTENSIFY SQLN WRN NY AS IT MVS INTO MOIST UNSTABLE AIRMASS. MARKED DIFFLUENCE AT UPR LVLS WILL .. HALES ..

ZCZC WWUS RWRC 172206 † MKC

ZZZZZ

SVR TSTM WATCH BULLETIN NR 254 WIBIS

VAL ID. .. CURRENT- 18 04 00 Z

AXIS .. 60 W OKO-TOP ... 70 EITHER SIDE

FROM NOW UNTIL 11 00 PM CDT THIS THURSDAY AFTERNOON AND EVENING.

THE WATCH AREA IS ALONG AND 70 STATUTE MILES EITHER SIDE OF A LINE FROM 60 MILES WEST OF OKLAHOMA CITY OKLAHOMA TO TOPEKA KANSAS.

REMEM34..A SEVERE THUNDERSTORM WATCH MEANS CONDITIONS ARE FAVORABLE FOR SEVERE THUNDERSTORMS IN AND CLOSE TO THE WATCH AREA...PERSONS IN THESE AREAS SHOULD BE ON THE LOOKOUT FOR THREATENING WEATHER CONDITIONS AND LISTEN FOR LATER STATEMENTS AND POSSIBLE WARNINGS.

C...A FEW SVR TSTMS WITH HAIL SFC AND ALF TO 2 IN. EXTRM TURBC AND SFC WND GUSTS TO 70 KT. A FEW CBS WITH MAX TOPS TO 500. MEAN WIND VECTOR 24035.

D...TSTMS INCRG IN CONVERGENT ZONE ALG COFNT AND MOVG NEWD.

E...OTR TSTMS ADDITIONAL WW MAY BE RQD AS TSTMS CONT TO DVLP.

.. GALWAY ..

O NN NN

C ZC WWUS RWRD 172325 †MKC

ZZZZZ

SVR TSTM WATCH BULLETIN NR 255 WIBIS

VAL ID... CURRENT- 180400Z

AXIS .. . 20 E DSM TOP. . . 60 EITHER SIDE

NNNN MERCE TO FOR THE WAR LEADING THE RESERVE OF THE RESERVE THE TE

NORTHWEST AND NORTH CENTRAL MISSOURI SOUTH CENTRAL IOWA EXTREME SOUTHEAST NEBRASKA NORTHEAST KANSAS

FROM NOW UNTIL II 00 PM COT THIS THURSDAY EVENING.

THE WATCH AREA IS ALONG AND 60 STATUTE MILES EITHER SIDE OF A LINE FROM 20 MILES EAST OF DES MOINES IOWA TO TOPEKA KANSAS.

REMEMBER..A SEVERE THUNDERSTORM WATCH MEANS CONDITIONS ARE FAVORABLE FOR SEVERE THUNDERSTORMS IN AND CLOSE TO THE WATCH AREA...PERSONS IN THESE AREAS SHOULD BE ON THE LOOKOUT FOR THREATENING WEATHER CONDITIONS AND LISTEN FOR LATER STATEMENTS AND POSSIBLE WARNINGS.

C... A FEW SVR TSTMS WITH HAIL SFC AND ALF TO 2 IN EXTRM TURBC AND SFC WND GUSTS TO 70 KT. A FEW CBS WITH MAX TOPS TO 560. MEAN WIND VECTOR 24035.

D... TSTMS CONTG IN MOIST AXIS ALG AND AHEAD OF CDFNT.

.. GALWAY ..

FNT-RST-OFK-3 NO- COU-ZCZC WWUS RWRA 181838

ZZZZZ

SE VERE THUNDERSTORM WATCH BULLETIN NR 256 WIBIS VAL ID 18193 02-1902002 AXIS 40 ESE LAF. 35 E PLN. . . 70 EITHER SIDE

JUN 18 1 42 41 976

NNN N----

all the second s

NNNN .. NORTHERN INDIANA ..

.. EXTREME NORTHWEST OHIO ..

.. PORTIONS OF EASTERN LAKE MICHIGAN ..

.. MOST OF THE U. S. PORTION OF LAKE HURON.

FROM 3 30 PM EDT UNTIL 10 00 PM EDT THIS FRIDAY EVENING.

THE WATCH AREA IS ALONG AND 70 STATUTE MILES EITHER SIDE OF A LINE FROM 40 MILES EAST SOUTHEAST OF LAFAYETTE INDIANA TO 35

REMEMBER .. A SEVERE THUNDERSTORM WATCH MEANS CONDITIONS ARE FAVORABLE FOR SEVERE THUNDERSTORMS IN AND CLOSE TO THE WATCH AREA...PERSONS IN THESE AREAS SHOULD BE ON THE LOOK OUT FOR THREATENING WEATHER CONDITIONS AND LISTEN

C...A FEW SVR TSTMS WITH HAIL SFC AND ALF TO 1 1/4 IN. EXTRM TURBC AND SFC WND GUSTS TO 60 KT. A FEW CBS WITH MAX TOPS

D...INCRSG TSTM ACTVY EXPCD AS PVA MOVS EWD ACRS MI AHD OF SFC ... SUHOF...

NNNNZ CZ C US RWRD 222008

*KCYM7

ZZZZZ

TORNADO WATCH BULLETIN NR 257 WIBIS

VALID 222100-230300Z AXIS 25 NW RAP-70 NNE BIS...70 EITHER SIDE RL

NATIONAL WEATHER SERVETS 1976

A... THE NATIONAL SEVERE STORMS FORECAST CENTER SAYS THERE IS A POSSIBILITY OF TORNADOES AND SEVERE THUNDERSTORMS WITH LARGE HAIL AND DAMAGING WINDS FOR

... PORTIONS OF WESTERN AND NORTH CENTRAL SOUTH DAKOTA...
... AND A LARGE PORTION OF WESTERN AND CENTRAL NORTH
DAKOTA...

FROM 4 PM CDT UNTIL 10 PM CDT THIS TUESDAY AFTERNOON AND EVENING.

THE WATCH AREA IS ALONG AND 70 STATU

MILES EITHER SIDE OF A LINE FROM 25 MILES NORTHWEST OF RAPID CITY SOUTH DAKOTA TO 70 MILES NORTH NORTHEAST OF BISMARCK NORTH DAKOTA.

REMEMBER.. A TORNADO WATCH MEANS CONDITIONS ARE FAVORABLE FOR TORNADOES AND SEVERE THUNDERSTORMS IN AND CLOSE TO THE WATCH AREA...PERSONS IN THESE AREAS SHOULD BE ON THE LOOKOUT FOR THREATENING WEATHER CONDITIONS AND LISTEN FOR LATER STATEMENTS AND POSSIBLE WARNINGS.

G.. TORNADOES AND A FEW SVR TSTMS WITH HAIL SFC AND ALF TO 2 1/2 IN. EXTRM TURBC AND SFC WND GUSTS TO 65 KT. SCTD CBS WITH MAX TOPS TO 55 0. MEAN WIND VECTOR 21035.

D...LN TSTMS DVLPG IN CONVG ZONE THRU WW EXPCD TO INTNSFY WITH CELLS MOVG NNEWD AT 35 KT.

Z CZ C WWUS RWRD 222057 MKC

77.777

7711 13 3 10 11/1 12 SVR TSTM WATCH BULLETIN NR 258 WIBIS

VAL ID ... 222130-230300Z

AXIS ... 20 W RAP-20 W AKO ... 60 EITHER SIDE

NO I DAMEN DELLEWIND ON

PORTIONS OF EASTERN WYOMING A PORTION OF SOUTHWEST SOUTH DAKOTA A PORTION OF WESTERN NEBRASKA AND NORTHEAST COLOR ADO.

FROM 3.30 PM MOT UNTIL 9 PM MOT THIS TUESDAY AFTERNOON AND EVENING.

THE WATCH AREA IS ALONG AND 60 STATUTE MILES EITHER SIDE OF A LINE FROM 20 STATUTE MILES WEST OF RAPID CITY SOUTH DAKOTA TO STATUTE MILES WEST OF AKRON COLOR ADO.

REMEMBER .. A SEVERE THUNDERSTORM WAT OH MEANS CONDITIONS ARE FAVORABLE FOR SEVERE THUNDERSTORMS IN AND CLOSE TO THE WATCH AREA... PERSONS IN THESE AREAS SHOULD BE ON THE LOOKOUT FOR THREATENING WEATHER CONDITIONS AND LISTEN FOR LATER STATEMENTS AND POSSIBLE WARNINGS.

C... A FEW SVR TSTMS WITH HAIL SFC AND ALF TO 21/2 IN. EXTRM TURBC AND SFC WND GUSTS TO 65 KT. A FEW CBS WITH MAX TOPS TO 530. MEAN WIND VECTOR 22520.

D...TSTMS EXPCDTO CONT DVLPG AND INTNSFY INVOF LOW LVL CNVRGC ZONE IN AREA OF FAVORABLE SFC PRESS FALLS.

.. JOHNS ..

ZCZC WWUS RWRD 23 1958 tKC M7

72777

TORNADO WATCH BULLETIN NR 259 WIBIS

VALID 232000-240200Z

AXIS 40 NW CNK-20 ESE END ... 70E THER SIDE SELS RDW

A SMALL PORTION OF NORTHERN OKLAHOMA AND A LARGE PORTION OF KANSAS

FROM 3 PM CDT UNTIL 9 PM CDT THIS WEDNESDAY AFTERNOON AND

188 52 8 22 811 18

THE WATCH AREA IS ALONG AND 70 STATUTE MILES FITHER SIDE OF A LINE FROM 40 MILES NORTHWEST OF CONCORDIA KANSAS TO 20 MILES EAST SOUTHEAST OF ENID OKLAHOMA.

REMEMBER..A TORNADO WATCH MEANS CONDITIONS ARE FAVORABLE FOR TORNADOES AND SEVERE THUNDERSTORMS IN AND CLOSE TO THE WATCH AREA...PERSONS IN THESE AREAS SHOULD BE ON THE LOOK OUT FOR THREATENING WEATHER CONDITIONS AND LISTEN FOR LATER STATEMENTS AND POSSIBLE WARNINGS.

C...TORNADOES AND A FEW SVR TSTMS WITH HAIL SFC AND ALF TO 2
IN. EXTRM TURBC AND SFC WND GUSTS TO 65 KT. SCTD CBS WITH MAX
TOPS TO 550. MEAN WIND VECTOR 24025.

D...LN OF TSTMS EXPCD TO DVLP WRN PTN OF WW AND MOV EWD AT ABT 25 KT AS CELLS MOV NEWD AT ABT 30 KT.

E...OTR TSTMS WW WILL BE ISSUED FOR PTNS OF NEB AND S DKT.

. . DARRAH

T MOTOTTTTUM +A
ZCZ C
WWUS RWRD 121913
+ KCYM 7

ZZZZZ

TOR NADO WATCH BULLETIN NR 260 WIBIS

VALID 232000-240200Z

AXIS 50 SSW EAR-20 E PIR...60 EITHER SIDE SELS

NNNN

POSSIBILITY OF TORNADOES AND SEVERE THUNDERSTURMS WITH LARGE AND DAMAGING WINDS FOR

A PORTION OF CENTRAL SOUTH DAKOTA AND A LARGE PORTIOM OF NEBRASKA.

FROM 3 PM CDT UNTIL 9 PM CDT THIS WEDNESDAY AFTERNOON AND EVENING.

THE WATCH AREA IS ALONG AND 60 STATUTE MMLES EITHER SIDE OF A LINE FROM 20 MILES EAST OF PIERRE SOUTH DAKOTA TO 50 MILES SOUTH SOUTHWEST OF KEARNEY NEBRASKA.

REMEMBER..A TORNADO WATCH MEANS CONDITIONS ARE FAVORABLE FOR TORNADOES AND SEVERE THUNDERSTORMS IN AND CLOSE TO THE WATCH AREA...PERSONS IN THESE AREAS SHOULD BE ON THE LOOKOUT FOR THREATENING WEATHER CONDITIONS AND LISTEN FOR LATER STATEMENTS AND POSSIBLE WARNINGS.

C...TORNADOES AND A FEW SVR TSTMS WITH HAIL SFC AND ALF TO 2 IN. EXTRM TURBC AND SFC WND GUSTS TO 65 KT. SCTD CBS WITH MAX TOPS TO 550. MEAN WIND VECTOR 24025.

D...LN OF TSTMS DVLPG WRN PTN OF WW EXPCD TO INTSFY AND MOV EWD AT ABT 25 KT AS CELLS MOV NEWD AT ABT 30 KT.

ZCZC WWUS RWRC 232145 TM KC

ZZZZZ

TORNADO WATCH BULLETIN NR 261 WIBIS

A THREE ROLL OF WESTERN WARRANT

A TOMORTON SERVICE COMMANDER OF THE PROPERTY O

VALID CURRENT-240200Z

AXIS 50 E PVW-50 W HYS.... 60 EITHER SIDE

CONTRACTOR OF THE PROPERTY OF

THE PROPERTY OF THE PROPERTY O NNNN

----- HELEKNOON AND

THE WATCH AREA IS ALONG AND 60 STATUTE MILES EITHER SIDE OF A LINE FROM 50 MILES EAST OF PLAINVIEW TEXAS TO 50 MILES

REMEMBER .. A TORNADO WATCH MEANS CONDITIONS ARE FAVORABLE FOR TOR NADOES AND SEVERE THUNDERSTORMS IN AND CLOSE TO THE WATCH AREA ... PERSONS IN THESE AREAS SHOULD BE ON THE LOOKOUT FOR THREATENING WEATHER CONDITIONS AND LISTEN FOR LATER STATEMENTS AND POSSIBLE WARNINGS.

C ... TORNADOES AND A FEW SVR TSTMS WITH HAIL SFC AND ALF TO 2 IN. EXTRM TURBC AND SFC WND GUSTS TO 65 KT. SCTD CBS WITH MAX TOPS TO 550. MEAN WIND VECTOR 23030.

D... SQL N FRMG NNE TO SSW FM N OF GCK TO VCNTY PVW AND EXPCD TO

E...OTR TSTMS CONT WW NR 259 AND WW NR 260.

.. MAGOR ..

ZCZ C -WUS BWRC 240147 tM KC

JUN 23 8 32 PM '76.76 ZZZZZ TOR NADO WATCH BULLETIN NR 262 WIBIS Jun

VAL ID 240200-240800Z

AX IS RSL-50 SW CNU... 70 EITHER SIDE

REPLACES WW 259

שווע בקטווט

BULLETIN TORNADO WATCH CANCELLATION NATIONAL WEATHER SERVICE KANSAS CITY MO 12 58 PM CDT THU JUN 24 1976

THE NATIONAL SEVERE STORMS FORECAST CENTER HAS CANCELLED TORNADO WATCH NR 262 ISSUED AT 8 55 PM CDT FOR

A SMALL PORTION OF EXTREME NORTH CENTRAL OKLAHOMA

.. HALES ..

B... OTHER WATCH INFORMATION ...

THIS TORNADO WATCH REPLACES TORNADO WATCH NUMBER 259 ISSUED AT 2 04 PM CDT. WATCH NUMBER 259 WILL NOT BE IN EFFECT AFTER 9 PM CDT.

C. . TORNADOES AND A FEW SVR TSTMS WITH HAIL SFC AND ALF TO TWO IN. EXTRM TURBC AND SEC WND GUSTS TO 65 KT. SCTD CBS WITH MAX TOPS TO 580. MEAN WIND VECTOR 25030.

D...CONTO INTNSFCTN OF SUR LOW IN CTRL KS NXT FEW HRS AS SQLN APR CHS FROM W.

.. M AGOR ..

TOR NADO WATCH BULLETIN NR 263 WIBIS

VAL ID 240200-240800Z

AXIS 60 W ABI-70 NNW END ... 70 EITHER SIDE

REPLACES WW 261

NNNN

A... THE NATIONAL SEVERE STORMS FURECASI CENTER SALVER POSSIBILITY OF TORNADOES AND SEVERE THUNDERSTORMS WITH LARGE HAIL AND DAMAGING WINDS FOR

PORTIONS OF NORTHWEST TEXAS AND THE TEXAS PANHANDLE WESTERN OKLAHOMA AND A PORTION OF SOUTH CENTRAL KANAS

FROM 9 00 PM CDT UNTIL 3 00 AM CDT THIS WEDNESDAY NIGHT AND EARLY THURSDAY MORNING.

THE WATCH AREA IS ALONG AND 70 STATUTE MILES EITHER SIDE OF A LINE FROM 60 MILES WEST OF ABILENE TEXAS TO 70 NORTH NORTHWEST OF ENID OKLAHOMA.

REMEMBER..A TORNADO WATCH MEANS CONDITIONS ARE FAVORABLE FOR TORNADOES AND SEVERE THUNDERSTORMS IN AND CLOSE TO THE WATCH AREA...PERSONS IN THESE AREAS SHOULD BE ON THE LOOKOUT FOR THREATENING WEATHER CONDITIONS AND LISTEN FOR LATER STATEMENTS AND POSSIBLE WARNINGS.

B... OTHER WATCH INFORMATION ..

THIS TORNADO WATCH REPLACES TORNADO WATCH NUMBER 261 ISSUED AT 4 50 PM. WATCH NUMBER 261 WILL NOT BE IN EFFECT AFTER 9 00 PM.

C...TORNADOES AND A FEW SVR TSTMS WITH HAIL SFC AND ALF TO 2 IN. EXTRM TURBC AND SFC WND GUSTS TO 70 KT. SCTD CBS WITH MAX TOPS TO 580. MEAN WIND VECTOR 24030.

D...LN TSTMS EXPCD TO RMN ACTV AS SERIES OF WK SFC LOWS MOVG NEWD ALG BNDRY NEXT SVRL HRS.

.. MAGOR ..

NNNN ZCZC WWUS RWRD 24 19 01 1 MKC

22777

TOR NADO WATCH BULLETIN NR 264 WIB IS

VALID. . . 242000 Z-250200 Z

AXIS .. 30 W LAF-MNN. . . 70 EITHER SIDE. .

NNNN

REMEMBER. A TORNADO WATCH MEANS CONDITIONS AND CLOSE TO THE TORNADOES AND SEVERE THUNDERSTORMS IN AND CLOSE TO THE WATCH AREA. PERSONS IN THESE AREAS SHOULD BE ON THE LOCKOUT FOR THREATENING WEATHER CONDITIONS AND LISTEN FOR LATER STATEMENTS AND POSSIBLE WARNINGS.

C... TORNADOES AND A FEW SVR TSTMS WITH HAIL SFC AND ALF TO 13/4
IN. EXTRM TURBC AND SFC WND GUSTS TO 65 KT. SCTD CBS WITH MAX
TOPS TO 500. MEAN WIND VECTOR 24535.

D. . . TSTMS EXPCD TO DULP AND INTNSFY IN LOW LVL CNVRGC ZONE ALG SFC BNDRY FM NRN IN INTO NRN OH.

.. DAVID. .

NNNN 1 1 ZCZC WWUS RWRD 252306 1MKC

JUN 25 1 09.76

77777

TORNADO WATCH BULLETIN NR 265 WIBIS

VALID CURRENT-260300Z

AXIS 45 NNW SUX-40 N MCW...50 EITHER SIDE

NNNN

THE WATCH AREA IS ALONG AND 50 STATUTE MILES EITHER SIDE OF A LINE FROM 45 MILES NORTH NORTHWEST OF SIOUX CITY IOWA TO 40 MILES NORTH OF MASON CITY IOWA.

REMEMBER..A TORNADO WATCH MEANS CONDITIONS ARE FAVORABLE FOR TORNADOES AND SEVERE THUNDERSTORMS IN AND CLOSE TO THE WATCH AREA...PERSONS IN THESE AREAS SHOULD BE ON THE LOOKOUT FOR THREATENING WEATHER CONDITIONS AND LISTEN FOR LATER STATEMENTS AND POSSIBLE WARNINGS.

C...TORNADOES AND A FEW SVR TSTMS WITH HAIL SFC AND ALF TO ONE IN. EXTRM TURBC AND SFC WND GUSTS TO 65 KT. SCTD CBS WITH MAX TOPS TO 450. MEAN WIND VECTOR 28035.

D...WARM FRONT EXTNDG FM NCNTRL SD INTO NW IA MOVG NEWD WHILE RETURNING GULF MSTR CNVGG INTO FRONTAL BNDY AS INCRSG POVORT IN JETSTRM MOVS EWD OVR AREA.

.. MAGOR ..

NNNN ZCZ C WW US RWRD 261727 TM KC

ZZZZZ

TORNADO WATCH BULLETIN NR 266 WIBIS

VAL ID ... 261900-270100Z

AXIS ... DTL-AUW ... 70 EITHER SIDE

A...THE NATIONAL SEVERE STORMS FORECAST CENTER SAYS THERE IS A POSSIBILITY OF TORNADOES AND SEVERE THUNDERSTORMS WITH LARGE HAIL AND DAMAGING WINDS FOR

A LARGE PORTION OF MINNESOTA AND A LARGE PORTION OF WISCONSIN

FROM 2 PM CDT UNTIL 8 PM CDT THIS SATURDAY AFTERNOON AND EVENING.

THE WATCH AREA IS ALONG AND 70 STATUTE MILES EITHER SIDE OF A LINE FROM DETROIT LAKES MINNESOTA TO WAUSAU WISCONSIN.

REMEMBER... A TORNADO WATCH MEANS CONDITIONS ARE FAVORABLE FOR TORNADOES AND SEVERE THUNDERSTORMS IN AND CLOSE TO THE WATCH AREA... PERSONS IN THESE AREAS SHOULD BE ON THE LOOKOUT FOR THREATENING WEATHER CONDITIONS AND LISTEN FOR LATER STATEMENTS AND POSSIBLE WARNINGS.

C...TORNADOES AND A FEW SVR TSTMS WITH HAIL SFC AND ALF TO 2 IN. EXTRM TURBC AND SFC WND GUSTS TO 70 KT. SCTD CBS WITH MAX TOPS TO 500. MEAN WIND VECTOR 25035.

D...TSTMS EXPCD TO DVLP ALG WARM FRONT DURG THE AFTN WITH CELLS MOVG ENEWD AT ABT 35 KT.

E... OTR TSTMS WW WILL LKLY BE REQUIRED DURG THE ERLY AFTN FOR PTNS OF NW IA SRN MINN AND EXTRM ERN NEB.

DARRAH

NNNN ZCZ-C WWUS RWRD 261906

ZZZZZ

TORNADO WATCH BULLETIN NR 267 WIBIS

VAL ID ... 262000-270200Z

AXIS ... 40 SW OMA-50 NNE RWF ... 70 EITHER SIDE

MKC 261907

BULLETIN - IMMEDIATE BROADCAST REQUESTED TORNADO WATCH NUMBER 267 NATIONAL WEATHER SERVICE KANSAS CITY MO 2 07 PM CDT SAT JUN 26 1976

A.. THE NATIONAL SEVERE STORMS FORECAST CENTER SAYS THERE IS A POSSIBILITY OF TORNADOES AND SEVERE THUNDERSTORMS WITH LARGE HAIL AND DAMAGING WINDS FOR

A LARGE PORTION OF SOUTHERN MINNESOTA
A PORTION OF WESTERN IOWA
A PORTION OF EASTERN NEBRASKA AND
A PORTION EXTREME SOUTHEAST SOUTH DAKOTA

FROM 3 PM CDT UNTIL 9 PM CDT THIS SATURDAY AFTERNOON AND EVENING.

THE WATCH AREA IS ALONG AND 70 STATUTE MILES EITHER SIDE OF A LINE FROM 40 MILES SOUTHWESST OF OMAHA NEBRASKA TO 50 MILES NORTH NORTHNORTHEAST OF REDWOOD FALLS MINNESOTA.

REMEMBER.. A TORNADO WATCH MEANS CONDITIONS ARE FAVORABLE FOR TORNADOES AND SEVERE THUNDERSTORMS IN AND CLOSE TO THE WATCH AREA... PERSONS IN THESE AREAS SHOULD BE ON THE LOOKOUT FOR THREATENING WEATHER CONDITIONS AND LISTEN FOR LATER STATEMENTS AND POSSIBLE WARNINGS.

CP...TORNADOES AND A FEW SVR TSTMS WITH HAIL SEC AND ALF TO 2 IN. EXTRM TURBC AND SEC WND GUSTS TO 65 KT. SCTD CBS WITH MAX TOPS TO 500. MEAN WIND VECTOR 25030.

D...TSTMS EXPCD TO DVLP ALG FRONT WRN PTN OF WW DURG THE AFTN WITH CELLS MOVG ENEWD AT ABT 30 KT.

DARRAH...

ZZZZZ

TORNADO WATCH BULLETIN NR 268 WIBIS

VAL ID CURRENT -270400Z

AXIS 40 SE BIE-30 NNW LSE ... 40 EITHER SIDE

REPLACES WW 267

NATIONAL WEATHER SERVICE KANS AS CITY MO 7 07 PM CDT SAT JUN 26 1976

A... THE NATIONAL SEVERE STORMS FORECAST CENTER SAYS THERE IS A POSSIBILITY OF TORNADOES AND SEVERE THUNDERSTORMS WITH LARGE HAIL AND DAMAGING WINDS FOR

... A PORTION OF CENTRAL IOWA...
... A SMALL PORTION OF NORTHWEST MISSOURI...

... A SMALL PORTION OF NORTHEAST KANSAS... ... A SMALL PORTION OF SOUTHEAST MINNESOTA... ... AND A SMALL PORTION OF WESTERN WISCONSIN ...

POM NOW UNTIL 11 PM COT THIS SATURDAY EVENING.

THE WATCH AREA IS ALONG AND 40 STATUTE MILES EITHER SIDE OF A LINE FROM 40 MILES SOUTHEAST OF BEATRICE NEBRASKA TO 30 MILES NORTH NORTHWEST OF LACROSSE WISCONSIN.

REMEMBER. . A TORNADO WATCH MEANS CONDITIONS ARE FAVORABLE FOR TORNADOES AND SEVERE THUNDERSTORMS IN AND CLOSE TO THE WATCH AREA. PERSONS IN THESE AREAS SHOULD BE ON THE LOOKOUT FOR THREATENING WEATHER CONDITIONS AND LISTEN FOR LATER STATEMENTS AND POSSIBLE WARNINGS.

B ... OTHER WATCH INFORMATION ...

THIS TORNADO WATCH REPLACES TORNADO WATCH NUMBER 267 ISSUED AT 2 07 PM CDT. WATCH NUMBER 267 IS NO LONGER IN EFFECT.

C...TORNADOES AND A FEW SVR TSTMS WITH HAIL SFC AND ALF TO 2 1/2 IN. EXTRM TURBC AND SFC WND GUSTS TO 70 KT. SCTD CBS WITH MAX TOPS TO 600. MEAN WIND VECTOR 23030.

D... STG LN TSTMS ALG CLD FNT WITH INTSCTN OF MOIST AXIS EXPCD TO CONT MOVG EWD ABT 20 KT INTO WW.

PMAGOR ..

ZCZC WWUS RWRD 272234 +KCYM7 JUN 27 22 36 76

22.22

SVR TSTM WATCH BULLETIN NR 269 WIBIS VALID CURRENT-280500Z
AXIS 20 SSW BIE-PIA 50 EITHER SIDE

AND DAMAGING WINDS FOR

A SMALL PORTION OF NORTHEAST KANSAS A SMALL PORTION OF SOUTHEAST NEBRASKA PORTIONS OF EXTREME SOUTHERN IOWA PORTIONS OF NORTHERN MISSOUR! AND A PORTION OF WEST CENTRAL ILLINOIS

FROM NOW UNTIL MIDNIGHT COT THIS SUNDAY AFTERNOON AND EVENING.

THE WATCH AREA IS ALONG AND 50 STATUTE MILES EITHER SIDE OF A LINE FROM 20 MILES SOUTH SOUTHWEST OF BEATRICE NEBRASKA TO FEORIA ILLINOIS.

REMEMBER.. A SEVERE THUNDERSTORM WATCH MEANS CONDITIONS ARE FAVORABLE FOR SEVERE THUNDERSTORMS IN AND CLOSE TO THE WATCH AREA.. PERSONS IN THESE AREAS SHOULD BE ON THE LOOKOUT FOR THREATENING WEATHER CONDITIONS AND LISTEN FOR LATER STATEMENTS AND POSSIBLE WARNINGS.

C... A FEW SVR TSTMS WITH HAIL SFC AND ALF TO 2 IN. EXTRM TURBC AND SFC WND GUSTS TO 70 KT. A FEW CBS WITH MAX TOPS 580. MEAN WIND VECTOR 25540.

D...E/W FNT THRU WW WITH VERY MOIST SLY FLOW S OF FNT. STLT PHOTO SUGGEST S/WV TRF MVG EWD 40 KT INTO NE TO ENHANCE TSTM DVL PMNT.

ZZZC WWUS RWRA 29224 I † MKC

LLA

22222

JUN 25 EL 45:76

TOR NADO WATCH BLT N NR 279 WIBIS
VALID CURRENT-300400Z
AXIS 60 WSW SBN-30S FDY...60 EITHER SIDE

MKC SELS 2242Z RK

N NN N+ + A ZCZC WB CØ4 4 2† 2 1+2+

TORNADO WATCH NR 279 ISSUED AT 6 45

NORTHERN INDIANA NORTHWEST OHIO A SMALL PORTION OF SOUTHWEST MICHIGAN AND A SMALL PORTION OF SOUTHERN LAKE MICHIGAN

NNNNT

ZCZC WWIIS BURA TOLCE Z WWUS RWRA 301657 +MKC

ZZZZZ

TORNADO WATCH BULLETIN NR 280 WIBIS

VALID 301730 TO 302230Z

The same of the same and the same of the s AXIS ABE TO 40 NE UCA 50 EITHER SIDE THE WATER AND A 19 ALTHUR AND DISCOUNTING MELLING RETURN DISCOUNTING

ALLE TOWNSHIP VETERS BEENS BUILDING THE TREESENS OF COM WATCH AREA... PERSONS IN THESE AREAS SHOULD BE NNNN LOOKOUT FOR THREATENING WEATHER CONDITIONS AND LISTEN FOR LATER STATEMENTS AND POSSIBLE WARNINGS.

THE PERSON AND SHOT OF STREET, WHICH IN THE RESIDENCE OF

C... TORNADOES AND A FEW SVR TSTMS WITH HAIL SFC AND ALF TO 1 1/2 IN. EXTRM TURBC AND SEC WND GUSTS TO 65 KT. SCTD CBS WITH MAX TOPS TO 550. MEAN WIND VECTOR 23030.

D... SALN FRMG VCNTY UCA BOM RDG LN EXPCD TO INTSFY RAPIDLY AND

E .. . OTR TSTMS . . TSTM CELLS FRMD IN NERN OH UNDER THE STG UPPER MOVE EWD. LVL VORTICITY FIELD ARE LIKELY TO INTSFY AND MOV EWD WITH CSDBL FNL CLD ACTIVTY ... AREA SHUD BE CLOSELY MONITORED FOR PSBL WW.

Jun 30 19 09 '76

ZCZC TYN - INMEDIANE SMIALDIANT IN CONTROL OF COMMERCE WWUS RWRA 301904 +MKC

WEATHER BUREAU

22222

TORNADO WATCH BULLETIN NR 281 WIBIS

15

VALID 302000 010000Z

AXIS 60 W POU TO 20 NE ORH ... 40 EITHER SIDE

REPLACES WW 280

END SENT 1906Z IM

THE WATCH AREA IS ALONG AND 40 STATUTE MILES EITHER SIDE OF A LINE FROM 60 MILES WEST OF POUGHKEEPSIE NEW YORK TO 20 MILES NORTH OF WORCHESTER MASSACHUSETTS.

REMEMBER..A TORNADO WATCH MEANS CONDITIONS ARE FAVORABLE FOR TORNADOES AND SEVERE THUNDERSTORMS IN AND CLOSE TO THE WICH AREA... PERSONS IN THESE AREAS SHOULD BE ON THE LOOKOUT FOR THREATENING WEATHER CONDITIONS AND LISTEN FOR LATER STATEMENTS AND POSSIBLE WARNINGS.

B...OTHER WATCH INFORMATION ..

THIS TORNADO WATCH REPLACES TORNADO WATCH NUMBER 280 ISSUED AT 1 08 PM EDT. WATCH NUMBER 280 WILL NOT BE IN EFFECT AFTER 4 00 PM EDT.

C...TORNADOES AND A FEW SVR TSTMS WITH HAIL SFC AND ALF TO 1 1/2 IN. EXTRM TURBC AND SFC WND GUSTS TO 65 KT. SCTD CBS WITH MAX TOPS TO 550. MEAN WIND VECTOR 22030.

D...TSTM ACTVTY IN SERN NY INTENSIFYING AND MOVE EWD TO CNVG AGAINST WRM FNT EXTNDG W TO E ACRS CNTRL MA.

.. MAGOR ..

ZCZC WWUS RWRB 301956 †MKC

77777

SVR TSTM WATCH BULLETIN NR 282 WIBIS VALID NOW UNTIL 010100Z

AXIS 40 SE ABY-08J...50 EITHER SIDE

JUN 30 19 59 76

ORDE OF COMMERCE
WEATHER BUREAU

NNNN

FAVORABLE FOR SEVERE THUNDERSTORMS IN AND CLOSE TO THE WATCH AREA. . PERSONS IN THESE AREAS SHOULD BE ON THE LOOKOUT FOR THEATENING WEATHER CONDITIONS AND LISTEN FOR LATER STATEMENTS AND POSSIBLE WARNINGS.

C... A FEW SVR TSTMS WITH HAIL SFC AND ALF TO TWO IN. EXTRM TURBC AND SFC WND GUSTS TO 55 KT. A FEW CBS WITH MAX TOPS TO 550. MEAN WIND VECTOR 26025.

D. .. LN TSTMS EXTNDG FM CNTRL SC INTO SCNTRL GA IS INTSFYG AS IT MOVS EWD WITH CELLS EXPCD TO MOV EWD AT 25K

ZCZC WWUS RWRC 302145 TMKC

ALL

Jun 30 21 49 76

EPT HE COMMERCE 22222 SVR TSTM WATCH BLTN NR 283 WIBIS THER BUREAU VALID 302200-0104007 AXIS 405 LBB-40SSW MWL ... 70 EITHER SIDE

SELS MKC 2146Z RK

RNNNTAAU MKC 819243

SEVERE THUNDERSTORM WATCH CANCELLATION NATIONAL WEATHER SERVICE KANSAS CITY MO 9 43 PM COT WED JUN 30 1976

THE NATIONAL SEVERE STORMS FORECAST CENTER HAS CANCELLED SEVERE THUNDERSTORM WATCH NR 283 ISSUED AT 4 45 PM ODT FOR

PORTIONS OF NORTHWEST AND NORTH CENTRAL TEXAS AND A SMALL PORTION OF SOUTHWEST OKLAHOMA THE RESERVE WATER PRAIRS CONTINUES AND

.. HALES .

THE SA SENSING COMPLETONS WILL AND SELECT FOR LAIER STRIEMENTS AND PUBBLOLE WARNINGS.

C...A FEW SVR TSTMS WITH HAIL SFC AND ALF TO 13/4 IN. EXTRM TURBC AND SEC WND GUSTS TO 70 KT. A FEW CBS WITH MAX TOPS TO 540. MEAN WIND VECTOR 30010.

D...TSTMS EXPCD TO CONT DVLPG AND INTNSFY IN VRY UNSTEL AMS INVOF SEC BNDRY ACRS NRN TX.

7070 WWUS RWRC 290229 TMKC

TIA

JUN 25 U 2 33 .76

77777

DEPT OF COMMERCE WEATHER BUREAU SVR TSTM WATCH BLTN NR 274 WIBIS VALID CURRENT-290800Z

AXIS 40 ENE MKO-40 WSW SWO ... 70 EITHER SIDE

SELS 0230Z RK

NNNN

. WILSON ..

FOR LATER STATEMENTS AND POSSIBLE WARNINGS.

C...A FEW SVR TSTMS WITH HAIL SFC AND ALF TO 3 IN. EXTRM TURBC AND SFC WND GUSTS TO 75 KT. A FEW CBS WITH MAX TOPS TO 600. MEAN WIND VECTOR 30025.

D...LN TSTMS ALG KS OK BDR EXPCD TO MOV SEWD UNDER NWRLY FLOW ALF THRU VRY UNSTBL AMS.

ZCZC WWUS RWRD 290326 †MKC JUN 29 U3 28.76

ALL

22222

SVR TSTM WATCH BLTN NR 275 WIBIS VALID 290400-290900Z AXIS 70N SGF-60ESE FSM...70 EITHER SIDE

SELS 0326Z RK

NNNN

A...THE NATIONAL SEVERE STORMS FORECAST CENTER SAYS THERE IS A POSSIBILITY OF SEVERE THUNDERSTORMS WITH LARGE HAIL AND DAMAGING WINDS FOR

...SOUTHWEST MISSOURI...
...AND NORTHWEST ARKANSAS...

FROM 11 PM CDT UNTIL 4 AM CDT THIS MONDAY EVENING AND EARLY TUESDAY MORNING.

THE WATCH AREA IS ALONG AND 70 STATUTE MILES EITHER SIDE OF A LINE FROM 70 MILES NORTH OF SPRINGFIELD MISSOURI TO 60 MILES EAST SOUTHEAST OF FORT SMITH ARKANSAS.

REMEMBER..A SEVERE THUNDERSTORM WATCH MEANS CONDITIONS ARE FAVORABLE FOR SEVERE THUNDERSTORMS IN AND CLOSE TO THE WATCH AREA...PERSONS IN THESE AREAS SHOULD BE ON THE LOOKOUT FOR THREATENING WEATHER CONDITIONS AND LISTEN FOR LATER STATEMENTS AND POSSIBLE WARNINGS.

C...A FEW SVR TSTMS WITH HAIL SFC AND ALF TO 2 1/2 IN. EXTRM TURBO AND SFC WND GUSTS TO 75 KT. A FEW CBS WITH MAX TOPS TO 550. MEAN WIND VECTOR 30030.

D...STG LN TSTMS EXPCD TO MOV RPDLY INTO WW FM NE OK AND SE KS.

JUN 29 17 14:76 DEPT, OF COMMERCE WEATHER BUREAU

ZCZC WWUS RWRD 291711 TVKC

77777

TORNADO WATCH BULLETIN NR 276 WIBIS

VAL 10 29 1800Z - 300000Z AND IXIS 20 W K 07-40 E MMO 70 EITHER SIDE

PO A L. A SM.

NING.

LINE FROM 20 MILES WEST OF RULLA MISSOURT TO 40 MILES EAST OF MARSEILLES ILLINOIS.

REMEMBER . . A TORNADO WAT CH MEANS CONDITIONS ARE FAVORABLE FOR TORNADOES AND SEVERE THUNDERSTORMS IN AND CLOSE TO THE WATCH AREA ... PERSONS IN THESE AREAS SHOULD BE ON THE LOOKOUT FOR THREATENING WEATHER CONDITIONS AND LISTEN FOR LATER STATEMENTS AND POSSIBLE WARNINGS.

C...TORNADOES AND A FEW SVR TSTMS WITH HAIL SEC AND ALF TO 2 IN. EXTRM TURBO AND SEC WND GUSTS TO 70 KT. SCTD CBS WITH MAX TOPS TO 600. MEAN WIND VECTOR 29535.

D... TSTWS FRMG CNTRL MO EXPOD TO INTSFY AND MOV RAPIDLY END TO INCRS CHVGC INTO WRMFNTL BNDY EXTNOG THRU NORL IL.

E... OTR TSTMS .. AND AC TO INCLUDE ISOLD SVR TSTMS EXPCD AFTN IN WRN NY NW PA AS SHRTWV IN JETSTRM MOVES OVR UNSTABLE AIR MASS.

.. MAGOR ..

NNNN ZCZC WWUS RWRC 291743

77777

SUR TSTM WATCH BULLETIN NR 277 WIBIS

VALID 291900 TO 300100Z

AXIS ICT TO 30 SW HRO ... 70 EITHER SIDE

NNNN

EVENING. " " UNITE & 88 PM THIS TUESDAY AFTERNOON AND

THE WATCH AREA IS ALONG AND 70 STATUTE MILES EITHER SIDE OF A LINE FROM WICHITA KANSAS TO 30 MILES SO UTHWEST OF HARRISON ARKANSAS.

REMEMBER. A SEVERE THUNDERSTORM WATCH MEANS CONDITIONS ARE FAVORABLE FOR SEVERE THUNDERSTORMS IN AND CLOSE TO THE WATCH AREA. PERSONS IN THESE AREAS SHOULD BE ON THE LOOKOUT FOR THREATENING WEATHER CONDITIONS AND LISTEN FOR LATER STATEMENTS AND POSSIBLE WARNINGS.

C... A FEW SVR TSTMS WITH HAIL SFC AND ALF TO 3 IN. EXTRM TURBC AND SFC WND GUSTS TO 70 KT. A FEW CBS WITH MAX TOPS TO 600. MEAN WIND VECTOR 31025.

PRODUCE INCRESELY INTHE CHYCTY ACTIVITY.

with a

.. MAGOR ..

NNNN 7C7C WWUS RWRA 292003 +MKC

77777

TORNADO WATCH BULLETIN NR 278 WIBIS

VALID CURRENT-3002007

AXIS 20 SSE MDH-MIE ... 70 EITHER SIDE

· 1888年1月1日 - 1888年1月1日 - 1888年1日 - 1888年11日 -NNNN

A SMALL PORTION OF SOUTHWEST OHIO

FROM NOW UNTIL 9 00 PM CDT THIS TUESDAY AFTERNOON AND EVENING.

THE WATCH AREA IS ALONG AND 70 STATUTE MILES EITHER SIDE OF A LINE FROM 20 MILES SOUTH SOUTHEAST OF CARBONDALE ILLINOIS TO MUNCIE INDIANA.

REMEMBER . . A TORNADO WATCH MEANS CONDITIONS ARE FAVORABLE FOR TORNADOES AND SEVERE THUNDERSTORMS IN AND CLOSE TO THE WATCH AREA ... PERSONS IN THESE AREAS SHOULD BE ON THE LOOKOUT FOR THREATENING WEATHER CONDITIONS AND LISTEN FOR LATER STATEMENTS AND POSSIBLE WARNINGS.

C ... TORNADOES AND A FEW SVR TSTMS WITH HAIL SFC AND ALF TO 2 IN. EXTRM TURBC AND SEC WND GUSTS TO 70 KT. SCTD CBS WITH MAX TOPS TO 600. MEAN WIND VECTOR 28030.

D...LN TSTMS DVLPG FM 'E CNTRL IL INTO S CNTRL MO MOVG EWD AND INTENSIFYING WITH ZONE TSTMS IN WRN KY EXPCD TO MOVE NEWD.

. . MAGOR . .

ZCZC
WWUS RWRD 281149
+ KCYM7

ZZZZZ

SVR TSTM WATCH B

SVR TSTM WATCH BULLETIN NR 278 WIB IS

VAL ID 28 12 00 Z-28 17 00 Z

AXIS MHK-20 N STL ... 60 EITHER SIDE SELS

NNNN

MKC 281 155

BULLETIN SEVERE THUNDERSTORM WATCH NUMBER 270 NATIONAL WEATHER SERVICE KANSAS CITY MO 6 55 AM CDT MON JUN 28 1976

A... THE NATIONAL SEVERE STORMS FORECAST CENTER SAYS THERE IS A POSSIBILITY OF SEVERE THUNDERSTORMS WITH LARGE HAIL AND DAMAGING WINDS FOR

The second of the

.. NORTHEAST KANSAS. .

.. PORTIONS OF NORTHERN AND CENTRAL MISSOURI..

.. A SMALL PORTION OF WEST CENTRAL ILLINOIS ..

FROM 7 00 AM CDT UNTIL 12 NOON CDT THIS MONDAY MORNING ..

THE WATCH AREA IS ALONG AND 60 STATUTE MILES EITHER SIDE OF A LINE FROM MANHATTAN KANSAS TO 20 MILES NORTH OF ST LOUIS MISSOURI....

REMEMBER.. A SEVERE THUNDERSTORM WATCH MEANS CONDITIONS ARE FAVORABLE FOR SEVERE THUNDERSTORMS IN AND CLOSE TO THE WATCH AREA... PERSONS IN THESE AREAS SHOULD BE ON THE LOOKOUT FOR THREATENING WEATHER CONDITIONS AND LISTEN FOR LATER STATEMENTS AND POSSIBLE WARNINGS.

C... A FEW SUR TSTMS WITH HAIL SFC AND ALF TO 1 3/4 IN. EXTRM TURBC AND SFC WND GUSTS TO 60 KT. A FEW CBS WITH MAX TOPS TO 560. MEAN WIND VECTOR 27035.

... INCRSG TSTM ACTVY EXPCD IN RESPONSE TO UPR LVL IMPULSE ..

.. WILSON ..

ZCZC WUS RWRD 281547 TH KC

ZZZZZ

SVR TSTM WATCH BULLETIN NR 271 WIBIS VAL ID ... 281 700-282300Z

AXIS ... 30 W COU-EVV ... 60 EITHER SIDE REPLACES WW 270

154 8DW

NNNN

FROM 12 NOON COT UNTIL 6 OOPH CUI IN-

THE WATCH AREA IS ALONG AND 60 STATUTE MILES EITHER SIDE OF A LINE FROM 30 STATUTE MILES WEST OF COLUMBIA MISSOURI TO EVVANSVILLE INDIANA.

REMEMBER .. A SEVERE THUNDERSTORM WATCH MEANS CONDITIONS ARE FAVORABLE FOR SEVERE THUNDERSTORMS IN AND CLOSE TO THE WACH AREA... PERSONS IN THESE AREAS SHOULD BE ON THE LOOKOUT FOR THREATENING WEATHER CONDITIONS AND LISTEN FOR LATER STATEMENTS AND POSSIBLE WARNINGS.

B .. OTHER WATCH INFORMATION ..

THIS SEVERE THUNDERSTORM WATCH REPLACES SEVERE THUNDERSTORM WAT CH NUMBER 270 ISSUED AT 6 55AM CDT. WAT CH NUMBER 270 WILL NOT BE IN EFFECT AFTER 12 NOON CDT.

C...A FEW SVR TSTMS WITH HAIL SFC AND ALF TO 2 IN. EXTRM TURBC AND SFC WND GUSTS TO 70 KT. A FEW CBS WITH MAX TOPS TO 600. MEAN WIND VECTOR 29035.

D... AREA TSTMS N CNTRL MO THRU W CNTRL MO INTO NRN PTNS OF SE KS EXCPD TO INTSFY ERY AFTN FRMG LN FM IRK NR SZL CNU AND MOV ESEWD 20 TO 25 KTS.

... GALWAY ...

ZCZC WWUS RWRD 281934 1MKC

ZZZZZ

.... CORRECTION....

SVR TSTM WATCH BULLETIN NR 272 WIBIS

VALID ... CURRENT TIME282300Z

AXIS ... 60 SW TBN-60 SE PAH ... 60 ETTHER SIDE

MKC 281938

BULLETIN SEVERE THUNDERSTORM WATCH NUMBER 272 NATIONAL WEATHER SERVICE KANSAS CITY NO 2 38 PM CDT NON JUN 28 1976

A...THE NATIONAL SEVERE STORMS FORECAST CENTER SAYS THERE IS A POSSIBILITY OF SEVERE THUNDERSTORMS WITH LARGE HAIL AND DAMAGING WINDS FOR

SOUTH CENTRAL AND SOUTHEAST MISSOURI EXTREME SOUTHERN ILLINOIS A PORTION OF VESTERN KENTUCKY A PORTION OF WEST TENNESSEE A PORTION OF NORTHEAST ARKANASAS

FROM NOW UNTIL 6 00 PM CDT THIS MONDAY AFTERNOON.

THE WATCH AREA IS ALONG AND 60 STATUTE MILES EITHER SIDE OF A LINE FROM 60 MILES SOUTHWEST OF FORT LEONARD WOOD MISSOURI TO 60 MILES SOUTHEAST OF PADUCAH KENTUCKY.

REMEMBER..A SEVERE THUNDERSTORM WATIH MEANS CONDITIONS ARE FAVORABLE FOR SEVERE THUNDERSTORMS IN AND CLOSE TO THE WATCH AREA...PERSONS IN THESE AREAS SHOULD BE ON THE LOOKOUT FOR THREATENING WEATHER CONDITIONS AND LISTEN FOR LATER STATEMENTS AND POSSIBLE WARNINGS.

C...A FEW SVR TSTMS WITH HAIL SFC AND ALF TO 2 IN. EXTRM TURBC AND SFC WND GUSTS TO 70 KT. A FEW CBS WITH MAX TOPS TO 600. MEAN WIND VECTOR 29635.

D...LN TSTMS FM NR UIN VIN HRO INTNSFYG AND MOVE ESE ABT 30 KT.

.. GALWAY ..

Jun 28 23 36 '76

DEPT. OF COMMERCE WEATHER BUREAU

ZCZC WWUS RWRC 282333 TMKC

TIA NE SHEWAY SERVICE MATERIAL STATES

ZZZZZ

SVR TSTM WATCH BLTN NR 273 WIBIS VALID 290000-290600Z AXIS 30NNE CNU-70 SW RSL ... 70 EITHER SIDE MKC SELS 2334Z RK

AND LISTER FOR LITTLE OFFICE STREET, AND HARRINGS. C... A FEW SVR 15180 WILL BALL DIV DIV EXTRM TURBC AND SFC WND GUSTS TO 70K. SCTD CBS WITH MAX TOPS TO 600.

MEAN WIND VEOR 29030

D... STG TSTMS TO DVLP IN CNVRGNC ZONE THRU WW WITH VERY MOIST

.. HALES .. 2345Z RK